FOR THE COUNTIES OF BUTLER, CASS, GAGE, JOHNSON, LANCASTER, NEMAHA, OTOE, PAWNEE, RICHARDSON, SARPY, SAUNDERS, AND SEWARD



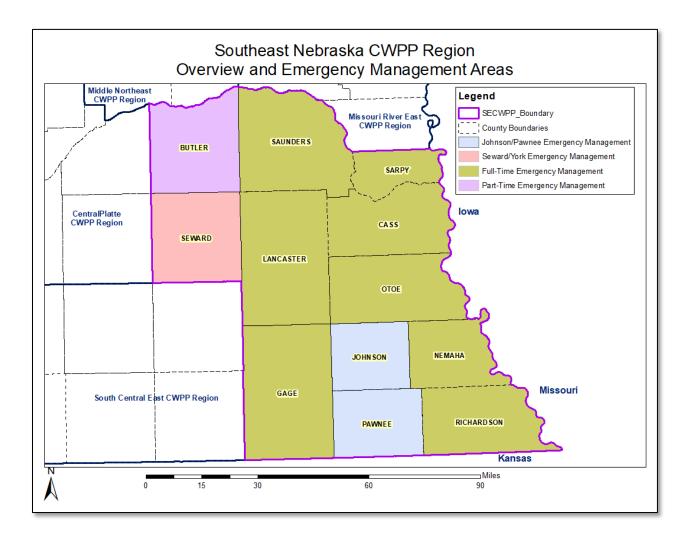
Photo courtesy of Chris Helzer

AUGUST, 2020









FACILITATED BY THE

Nebraska Forest Service

IN COLLABORATION AND COOPERATION WITH

BUTLER, CASS, GAGE, JOHNSON, LANCASTER, NEMAHA, OTOE, PAWNEE, RICHARDSON, SARPY, SAUNDERS, AND SEWARD COUNTIES

LOCAL VOLUNTEER FIRE DISTRICTS

COUNTY EMERGENCY MANAGEMENT DIRECTORS SOUTHEAST NEBRASKA CWPP STEERING COMMITTEE

LOCAL MUNICIPAL OFFICIALS

LOCAL, STATE, AND FEDERAL NATURAL RESOURCES AGENCIES

AREA LANDOWNERS

Prepared by Sandy Benson, Forest Fuels Management Specialist Nebraska Forest Service Phone 402-684-2290 • sbenson4@unl.edu http://nfs.unl.edu



Photo courtesy of Chris Helzer

It is the policy of the University of Nebraska-Lincoln not to discriminate based upon age, race, ethnicity, color, national origin, gender, sex, pregnancy, disability, sexual orientation, genetic information, veteran's status, marital status, religion or political affiliation.

(This page intentionally blank)

Approved By:

Butler County Board of Supervisors	
Signature: Jayon a. Jand	_Title: Vice Chairman
Signature: <u>Anayon a. Jend</u> Name <u>Gregory A. Janak</u>	Date: Aug. 3, 2020
Cass Coupty Board of Commissioners	
Signature: Kan Hong	Title: Courty Chairman
	_Date: 8-4-2020
Gage County Board of Supervisors	
Signature: Meman	_Title: Cheirman
Name ERICH TIEMANN	
Johnson County Board of Commissio	ners
	Title: Commission
Name SAMES ERICKSW	_Date:
Lancaster County Board of Commissi	oners
Signature:	Title: Chair
Name Sean Flowerday	_Date: <u>8/4/2020</u>
Nemaha County Board of Commissio	oners
Signature: buyan Mellag	Title: Chairman County Commissioner
Name Bryan Mellage	Date: <u>August 5, 2020</u>
Otoe County Board of Commissioners	S
Signature: Jer Jour	Title: Courty BOARD Chairman
Name JERAD J SOLNSON	_Date: 8 -//-2020

Pawnee County Board of Commissio	oners /
Signature: Cent Sharlt	_Title: Chairman
Name Dennis Schaards	Date: &-/4-20
Richardson County Board of Commis	ssioners
Signature: Land D. Subel	_Title:
Name DAVID P. SICKEL	_Date: 8 - 11 - 2020
Sarpy County Board of Commissione	rs
Signature: Bund RKCk/	Title: Board Chairman
Name Donald R. Kelly	_Date: <u>8/25/2020</u>
Saunders County Board of Superviso	ors
Signature: Daw Auterlost	Title: Chairperson
Name Doris M. Karlaff	Date: 8.4.2020
Seward County Board of Commissio	ners
Signature: John K Culu	_ Title: <u>Chaimon Sevard County Commission</u>
Name John K. Culver	_Date: Aug 25,2020
Nebraska Forest Service	
Signature:	
Name John A Erixson	Date: 7/28/2020

Table of Contents

Overview Map	ii
Acknowledgements	iii
Signature Pages	v
Table of Contents	vii
List of Acronyms	viii
Introduction, Legislative Background, Plan Integration	1
Goals and Objectives	2
Priority Landscapes	4
Process	5
Overview	5
Wildfire Hazard: History and Impacts	
Emergency Operations	
Community-Specific Considerations	
Butler County	
Cass County	
Gage County	21
Johnson County	
Lancaster County	25
Nemaha County	
Otoe County	
Pawnee County	
Richardson County	
Sarpy County	
Saunders County	
Seward County	
Action Plan	
Wildfire Risk Assessment	
Wildfire Risk Reduction	
Recommendations for Increasing Emergency Preparedness	
Training and Education; Fuels Mitigation Strategies	
Maintenance	
Monitoring and Evaluation	
Five-Year Action Plan	50
Endnotes	52
List of Appendices	53

Community Wildfire Protection Plan Acronyms

Acronym	Meaning
BLM	Bureau of Land Management
BUL	Biologically Unique Landscape
CWPP; SECWPP	Community Wildfire Protection Plan; Southeast Nebraska Community Wildfire Protection Plan
FAP	Forest Action Plan
FEPP; FFP	Federal Excess Property Program; Firefighter Property
GIS	Geographic Information System
GPS	Global Positioning System
ID	Identification
LEOP	Local Emergency Operations Plan
MA; MAD	Mutual Aid; Mutual Aid District
MOU	Memorandum of Understanding
NE	Nebraska
NEMA	Nebraska Emergency Management Agency
NFS	Nebraska Forest Service
NGO	Non-Government Organization
NGPC	Nebraska Game and Parks Commission
NNLP	Nebraska Natural Legacy Project
NPPD	Nebraska Public Power District
NRCS	Natural Resources Conservation Service
NRD	Natural Resource District
NWCG	National Wildfire Coordinating Group
NWS	National Weather Service
RA	Risk Assessment
RH	Relative Humidity
RR	Risk Reduction
SEAT	Single Engine Air Tanker
SHP	State Historical Park
SP	State Park
SRA	State Recreation Area
SRIA	Structural Risk & Ignitability Analysis
USFS	US Forest Service
USFWS	US Fish and Wildlife Service
VFD; RFD; FD	Volunteer Fire Department; Rural Fire District/Dept.; Fire District/Dept.
WMA	Wildlife Management Area
WUI	Wildland Urban Interface

Introduction

The purpose of this Community Wildfire Protection Plan (CWPP) is to provide a tool for effectively managing fire and hazardous vegetative fuels and to bolster collaboration and communication among the various agencies and organizations who manage fire in Southeast Nebraska. Having a CWPP in place allows the Nebraska Forest Service (NFS) to apply for federal grant dollars to cost-share forest fuels reduction treatments in at-risk areas within the boundaries of the CWPP. It also may increase opportunities for counties, municipalities, and rural fire districts to seek grant funding for activities related to fire protection.

A CWPP can help people be proactive in their approach to wildfire. Some of the CWPP counties have experienced big wildfires. Between 2000 and 2018, CWPP area volunteer fire departments reported 45 fires greater than 199 acres in size that burned almost 32,000 acres. Because not all fire departments report every year, the actual numbers are likely much higher. In March, 2014, nineteen fire departments responded to a wildfire near Branched Oak Lake in Lancaster County. It charred about 1,000 acres, injuring a firefighter and damaging a home. That same day there were also wildfires in nearby Otoe and Saunders Counties.¹ In March, 2015, three fire departments responded to a wildfire in Seward County that burned about 200 acres near Garland. Firefighters were hindered by rough terrain and areas of dense, flammable eastern redcedar.²

These incidents demonstrate that intense fire behavior can start in rural areas, move aggressively over large expanses, and threaten population centers. For this reason the CWPP planning team has designated the entire CWPP region as Wildland Urban Interface (WUI). Treatment to reduce fuels will help lessen the risk of wildfire within the WUI. The NFS can utilize federal and state grant funding to cost-share fuels reduction treatments throughout the CWPP region.

Legislative Background

To be eligible for federal conservation cost-share funding assistance, the US government requires states to prepare action plans that lay out a strategy for forest and wildlife conservation. The Nebraska Game and Parks Commission (NGPC) published the Nebraska Natural Legacy Project (NNLP) in 2005 as the state's first Wildlife Action Plan (updated in 2011). It identified 40 biologically unique landscapes (BULs) to help prioritize where conservation work can best be directed. The Southeast CWPP region lies within the Tallgrass Prairie Ecoregion identified in the NNLP. All or parts of the Rainwater Basin, Southeast Prairies, Rulo Bluffs, Indian Cave Bluffs, Saline Wetlands, Lower Platte River, and Missouri River BULs are found within this CWPP boundary (see Appendix B).

In accordance with the 2008 Farm Bill's requirement for states to conduct a comprehensive analysis of their forests, in 2011 the NFS published the Statewide Forest Resource Assessment and Strategy, known as the Forest Action Plan (FAP). This plan was updated in 2015 and 2020. Priority forest areas were identified throughout the state using the National Land Cover Dataset. This dataset represents 15 land cover and land use types including open water, development, crops, shrubs, grasslands, wetlands, and forests. The Nemaha River Priority Landscape and parts of the Lower Platte River, Missouri River, and Blue Rivers Priority Landscapes are located within this CWPP boundary (Map 1). A full description of the Priority Landscapes is found in the Nebraska Forest Action Plan: https://nfs.unl.edu/statewide-forest-action-plan.

The Healthy Forest Restoration Act (US Congress, 2003) requires CWPPs to be developed collaboratively; identify and prioritize areas for fuels reduction and methods to reduce fuels on those areas; and recommend strategies to reduce structural ignitability. This CWPP addresses these requirements and other needs identified by stakeholders.

Plan Integration

The components of the State Emergency Operations Plan are patterned after the National Response Plan. The Nebraska Emergency Management Agency (NEMA) prepared a basic plan that details Nebraska's operational

functions approach to the response and recovery phase of emergency management. It defines the roles and responsibilities of the responding and supporting agencies and organizations and defines broad policies, plans, and procedures.³

Each county has its own Local Emergency Operations Plan (LEOP). The content of these plans is defined by statute, which stipulates that each LEOP consist of specific components, including operations, organization and responsibilities; functional annexes supporting activities critical to emergency response and recovery; technical information on response procedures; protective measures unique to a hazard; and methods for use in emergency operations. It is the responsibility of local emergency management staff to maintain the LEOP according to the guidance from the State.³ While wildfire is not discussed in detail in most LEOPs, each contains an "Annex F" that covers fire services and includes a listing of county fire departments and mutual aid partners, as well as equipment lists. Fire department information is listed in Appendix F of this CWPP. Mutual aid associations are listed in Appendix E.

Nebraska also has a state Hazard Mitigation Plan (HMP), which establishes the policies, plans, guidelines, and procedures for the Hazard Mitigation Program in Nebraska. NEMA coordinated with regional emergency management agencies, Natural Resource Districts (NRDs), and counties to update and maintain multijurisdictional hazard mitigation plans throughout the state.⁴ Butler and Saunders Counties are included in the Lower Platte North NRD's plan. Cass and Lancaster Counties are part of the Lower Platte South NRD's HMP. Gage County is in the Lower Big Blue NRD's plan. Johnson, Nemaha, Otoe, Pawnee, and Richardson Counties are included in the Papio-Missouri NRD's plan. Seward County is in the Upper Big Blue NRD's plan. Appendix D contains links to these HMPs.

This CWPP strives to coordinate with existing state, federal, tribal, and local plans and provides specific detail on wildfire hazards, areas at-risk from wildfire, emergency operations and capacity, and critical infrastructure. It includes an action plan addressing wildfire-specific issues including a risk assessment procedure, risk reduction measures, preparedness recommendations, training and education, fuels mitigation strategies, and a monitoring and evaluation plan.

Goals and Objectives

State Action Plan Goals and Objectives

This CWPP and the results of its implementation relate directly or indirectly to all of the FAP goals and objectives:

- 1. Enhance and promote the role of Nebraska's forest and trees for climate mitigation and help Nebraskans adapt to the global change in climate
- 2. Manage the trees, and forest landscapes to include rural and community forest settings
- 3. Manage the function of the forest and tree systems in Nebraska for sustained benefits
- 4. Improve, protect, and enhance fish and wildlife habitat in Nebraska
- 5. Restore fire-adapted landscapes to reduce risk of wildfire impacts on Nebraska's trees, forests, and communities
- 6. Manage for the health and productivity of Nebraska's trees and forests
- 7. Manage and build the capacity of Nebraska's trees and forests to benefit our forest products, industry, ranching and farming, and our communities, which are vital to Nebraska's economy
- 8. Maintain the natural environments of Nebraska including our trees and forests, waterways, and rangelands
- 9. Maintain the water resources of Nebraska and the function of Nebraska's forest and trees
- 10. Improve air quality and energy conservation
- 11. Connect people to trees and forests
- 12. Engage people to enhance their environmental stewardship

2 Southeast Nebraska Community Wildfire Protection Plan ■ August, 2020

Sustainable forest management maintains natural environments and reduces wildfire impacts in the region's riparian forests and adjacent communities, and reduces threats to ecosystem health. Healthy forests and grasslands, in turn, protect air and water resources and fish and wildlife habitat, and these ecosystems are better able to cope with a changing climate. Communities that plan for and reduce wildfire risks and engage in environmental stewardship activities may also reap both direct and indirect economic benefits of healthy forests in fire-adapted landscapes.

Implementation of this CWPP relates directly to the NNLP goals of conserving natural communities, keeping common species common, and protecting at-risk species. Sustainably managed, fire-adapted forests include a diversity of habitats for both at-risk and common species. Restoring unnaturally dense forests to a more natural mosaic vegetative pattern benefits both wildlife and human communities.

CWPP Goals and Objectives

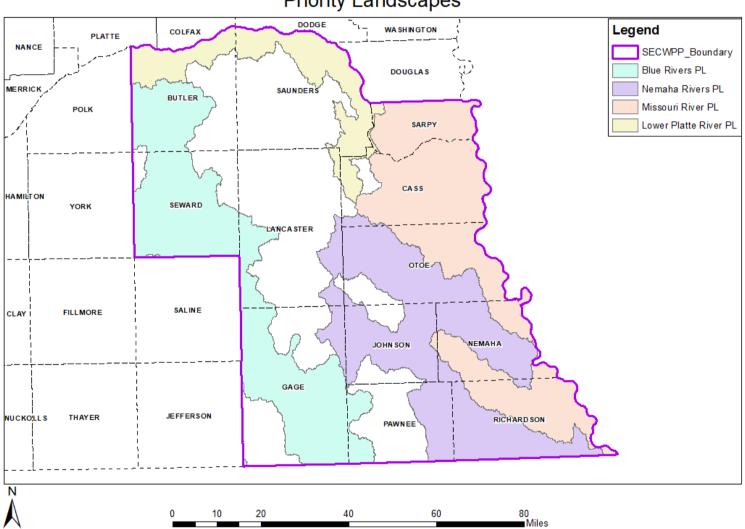
The steering committee other stakeholders identified the following goals and objectives for this CWPP:

- 1. Identify hazards and areas at risk
 - a. Identify factors associated with wildfire risk
 - b. Evaluate areas to determine risk
- 2. Reduce wildfire risk to identified areas
 - a. Partner with landowners, land managers, fire personnel, and natural resources agencies and organizations to incorporate their concerns and objectives in fire management programs
 - b. Identify, prioritize, and treat hazardous fuels
 - c. Suppress unplanned ignitions to protect private property and natural and cultural resources from unacceptable impacts attributable to fire
 - d. Support emergency response through training and acquisition of equipment
- 3. Promote wildfire prevention and education
 - a. Increase public awareness of wildfire and damage from uncharacteristic wildfires
 - b. Educate the public in Firewise® landscaping and construction techniques
 - c. Reduce fire hazards through construction of defensible fuel spaces that protect communities and resources
 - d. Encourage communities to develop strategies to reduce wildfire risk; provide communities with tools to address human-caused fires
 - e. Encourage integration of fire prevention into schools; address accidental ignitions caused by children
- 4. Restore fire-adapted ecosystems
 - a. Provide training to enable rapid assessments of burned lands and the implementation of stabilization techniques
 - b. Encourage land managers to control non-native invasive plant species and to actively manage prolific and aggressive native species such as eastern redcedar
- 5. Enhance communications among fire departments, agencies, and organizations involved with fire management
 - a. Train fire departments in the use of the V-TAC and UHF mutual aid radio channels
 - b. Educate fire departments and 911 dispatchers about notifying assisting mutual aid departments which V-TAC or UHF channel will be used when arriving at an event
- 6. Establish a monitoring and evaluation process
 - a. Annually evaluate the CWPP implementation effectiveness and recommend changes as needed
 - b. Conduct monitoring of selected collaboratively developed projects and activities to assess progress and effectiveness

Priority Landscapes

The area within the CWPP boundary contains a range of landscapes, including riparian woodlands, tallgrass prairie, and farmland. At the state level, the FAP identified Priority Landscapes to help focus effort and funding on landscape-scale projects (Map 1). Additionally, within each county, local stakeholders have identified "Areas of Concern"—specific areas that are most at risk for wildfire within the larger landscapes. Some of these overlap the statewide Priority Landscapes. Maps of these Areas of Concern appear in Appendix A.

Unnaturally dense and unhealthy woodlands and encroachment of eastern redcedar into grasslands continue to create extreme wildfire risk. Drought cycles are predicted to occur with increasing frequency. Communities can protect structures by reducing their ignitability, reducing the surrounding woody fuels, and improving access for emergency equipment. Priority Landscapes help focus management activities on areas most at-risk.



Southeast Nebraska CWPP Region Priority Landscapes

Map 1: The principal Priority Landscapes in this CWPP region are found in the counties along the Missouri, Platte, Nemaha, and Big Blue Rivers. These landscapes include many locally-identified Areas of Concern, but many atrisk locations, including WUIs surrounding communities, have been identified in other parts of the CWPP region, where hazard reduction activities can also be targeted. Areas of Concern maps are located in Appendix A.

4 Southeast Nebraska Community Wildfire Protection Plan ■ August, 2020

Process

The first step in the CWPP planning process was to establish a core working group of stakeholders to form a steering committee and planning team. Information about the purpose of the CWPP and an invitation to participate in the process was given to each of the 12 county boards within the region. Counties appointed individuals to the steering committee to help guide the process.

An outreach notice was sent to stakeholders and other potentially interested parties, including fire districts and emergency management personnel within the CWPP region, municipal governments, natural resources districts, federal and state agencies, state legislators, and non-government organizations. The steering committee was rounded out from responses to this outreach. Containing a mix of county board appointments and volunteers, it included representatives from local fire departments, local and state emergency management, NRDs, the NFS, NEMA, municipalities, the Natural Resources Conservation Service (NRCS), NGPC, the US Fish and Wildlife Service (USFWS), the National Park Service (NPS), and the Bureau of Indian Affairs (BIA).

The steering committee defined the region's WUI. For planning purposes, each county within the CWPP boundary is considered a WUI community. County officials, fire department personnel, and steering committee members designated areas of concern within each county that are particularly at-risk from wildfire. The committee established goals and objectives and provided the locally-focused framework for the CWPP.

The NFS sent a questionnaire to all of the fire departments in the CWPP region asking for current contact information, list of equipment, and pertinent issues, concerns, and priorities. Thirty-eight of the 102 fire departments returned the survey. Responses to this survey appear in Appendix F, along with information obtained from Annex F of each county's LEOP for all fire departments located entirely or partially within the CWPP boundary. The fire department survey and distribution list appear in Appendix G.

A news release describing the planning process was sent to local newspapers and radio stations providing contact information and encouraging public input. Information was posted on social media pages and a flyer was posted in county and municipal offices and in popular gathering places to extend the outreach. The stakeholder list, outreach letters, and media releases appear in Appendix H.

Feedback from the initial outreach was incorporated into a draft document, along with background information, risk assessment, and an action plan. After review by the steering committee, the draft was released for a 60-day public review period. Comments on the draft CWPP were incorporated into the final document which was then sent to the county boards for signature. Copies of the final document were sent to each county for distribution to local officials. The plan is also available online at https://nfs.unl.edu/documents/CWPP/Southeast.pdf.

Overview

This section contains background information common to all counties within the CWPP region. Information specific to only certain areas is included in the county sections.

Landforms, Climate and Weather

The Southeast Nebraska CWPP region lies within the Tallgrass Prairie Ecoregion. The northwest part of this region sits atop the Ogallala Aquifer, which underlies about 175,000 square miles in eight states from Texas to South Dakota.

Nebraska has a continental climate with cold winters and hot summers. The National Climatic Data Center reported 2012-2013 as central Nebraska's warmest, driest years on record, with some areas receiving less than half of normal rainfall. In recent decades droughts have become more severe, with peaks about every six years. Extreme drought and wildfire years occurred in 1988, 1994, 2000, 2006 and 2012. In 2018 and 2019, Nebraska did not follow that pattern, and was wetter and cooler than normal, with some areas producing a high amount

of fine fuels that created heavier-than-normal fuel loads during the following months. Although Nebraska did not report extremely large wildfires in 2018 or 2019, many parts of the western United States did experience record heat and wildfires during the 2018 and 2019 fire seasons.

Weather data was obtained from the University of Nebraska High Plains Regional Climate Center⁵ and Iowa State University.⁶ Weather factors, including temperature, precipitation, humidity, and wind, define fire season, as well as fire direction and speed. There are two fire seasons in this area. The early fire season occurs from snowmelt and the last spring frost (when the previous year's cured vegetation dries) until early May, then eases as vegetation greens up. The late season begins in mid to late summer as fine fuels, such as grasses and forbs, begin to dry. In most years the late season extends to mid-November, coinciding with agriculture crop harvests, leaf drop, and curing of prairie grasses. Wet springs can delay the onset of the early season, but they produce more fine fuels in ditches and across rangelands that, in late summer and fall, become tinder for sparks that can start wildfires. In drier years fine fuels can start curing by mid- to late July, but there is less growth, and consequently fewer fine fuels to catch sparks from trains, farm equipment, or motorists.

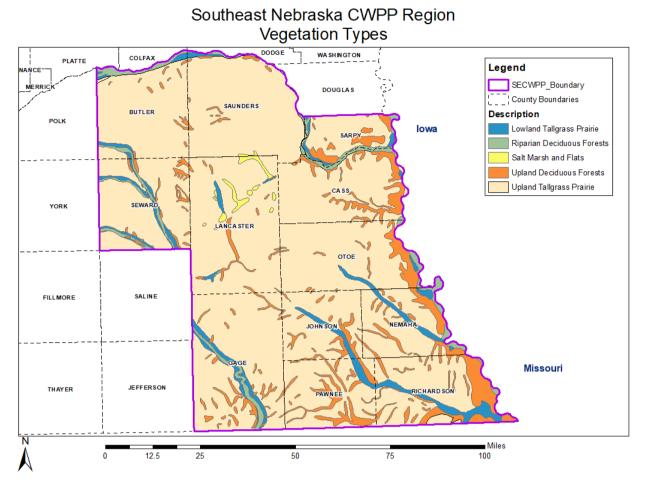
April				July			October		
	Max.		Min.	Max.		Min.	Max.		Min.
County	Temp.	Precip.	RH	Temp.	Precip.	RH	Temp.	Precip.	RH
Butler	62.01	2.79	36.50	86.74	3.36	60.00	64.39	2.06	44.75
Cass	63.66	3.97	35.75	87.23	4.05	59.75	65.75	2.31	43.25
Gage	63.89	2.95	35.25	88.38	4.20	56.00	66.31	2.21	42.75
Johnson	63.82	2.95	33.00	88.04	4.28	58.00	66.37	2.31	41.25
Lancaster	63.46	2.79	33.50	87.86	3.91	52.00	65.74	2.21	40.50
Nemaha	64.12	3.37	36.25	87.79	4.78	58.00	66.34	2.51	42.50
Otoe	63.87	3.23	34.00	87.70	4.42	60.00	66.15	2.40	41.00
Pawnee	64.22	3.05	36.25	88.32	4.47	58.00	66.74	2.38	42.50
Richardson	64.75	3.18	36.25	88.54	4.85	58.00	66.94	2.57	42.50
Sarpy	63.32	3.74	35.75	86.53	3.85	59.75	65.14	2.28	43.25
Saunders	62.59	2.99	37.50	86.83	3.60	59.50	64.72	2.21	45.50
Seward	62.98	2.58	35.75	87.46	3.59	55.25	65.48	2.06	42.50

Table 1: Average maximum temperatures (degrees F), precipitation (inches) and median minimum relative humidity (percent) 1982-2018 for April, July, and October for Southeast Nebraska CWPP counties. RH data interpolated from selected weather stations.⁵

Wind is a primary factor in fire spread, even where fuels are light and/or discontinuous as it is in much of the plan area. Many areas are more than half agriculture and grass fuels. Wind rosettes for April, July, and October from eight stations in or near the plan area—Beatrice, Columbus, Falls City, Fremont, Lincoln, Nebraska City, Plattsmouth, and York—are in Appendix C.

Vegetation and Natural Communities

Native vegetation in the Southeast Nebraska CWPP Region is primarily tallgrass prairie, with riparian deciduous forests in the drainages.⁷ Eastern redcedar occurs in the deciduous woodlands along the Big Blue, Nemaha, Platte, and Missouri Rivers and their tributaries, and in some areas has encroached into the prairies. Agricultural fields occupy most of the rural areas in the region. A land cover map⁸ appears in Appendix A.



Map 2: The Southeast Nebraska CWPP counties are dominated by tallgrass prairie, with lowland tallgrass prairie and riparian deciduous forests along the rivers. Salt marshes and flats are scattered across the northern half of Lancaster County.⁷

Land Use

There are about 4,378,240 acres (6,841 sq. mi.) in the Southeast Nebraska CWPP region, which includes Butler, Cass, Gage, Johnson, Lancaster, Nemaha, Otoe, Pawnee, Richardson, Sarpy, Saunders, and Seward Counties. Public, tribal, and conservation lands include 28,949 acres in 71 NGPC Wildlife Management Areas (WMAs); 16,718 acres in 20 NGPC State Recreation Areas (SRAs); 117 acres in 6 other NGPC properties; 187 acres in USFWS Waterfowl Protection Areas in Seward Co.; 5,822 acres in 43 NRD-managed tracts; 235 acres managed by the NFS; 142 acres at Homestead National Monument managed by the National Park Service; 713 municipal watershed acres in 11 tracts; 5,150 acres in six US Department of Defense properties; and 13,436 acres in tribal lands. There are approximately 3,291 acres in Nebraska School Lands.⁹ There are also many county and municipal properties in the CWPP region. The remainder of the land in the Southeast CWPP area is privately owned. Non-profit conservation organizations manage 2,196 acres in 90 properties.

The US Army Corps of Engineers (USACE), owns 14 flood control lakes in the Lincoln and Omaha metropolitan area, including lakes in both the Southeast Nebraska and the Missouri River East CWPP Regions. These lakes are managed for conservation and public recreation by local entities (NGPC, NRDs, and municipalities) and those that lie within the SECWPP region are included in the above listing. Although the land is owned by the federal government, the recreation and associated land management responsibilities are handled by the lessees and partners. As landowners, USACE tries to promote fire protection, but the actual on-the-ground work and fire response is the responsibility of the partners managing the land. In the SECWPP region, the agency has specific

wildfire-related concerns about Holmes Lake, located in the heart of Lincoln and surrounded by many homes and apartments. Visitation is high and agency staff believes the associated risks are high as well.

County	Lake	2018 Visitation	Local Managing Entity
Lancaster	Holmes Lake	No data available	City of Lincoln
	Yankee Hill WMA	29,588	NGPC
Sarpy	Wehrspann	98,408	Papio-Missouri River NRD
Seward	Twin Lakes WMA	31,673	NGPC

Table 2: The US Army Corps of Engineers provided the following 2018 visitation estimates.*

* USACE stresses that these are rough estimates; visitation rates have not been physically measured recently

Agriculture (crops and livestock) is the predominant use on rural private and school lands. Residential, commercial, manufacturing, and industrial land uses dominate the region's 121 incorporated cities and villages and their immediate surroundings. Land use is primarily agricultural in the region's 20 unincorporated communities. Rural residential land use exists in conjunction with agricultural operations. According to US census data, there are just over 628,329 permanent residents in the 12 counties within the CWPP region.

All counties in the CWPP region except Butler and Nemaha have county zoning plans in place. There are currently no restrictions in any of the counties for new building construction in fire-prone areas.

Popular outdoor recreational activities include hiking, biking, hunting, fishing, boating, and camping at federal, state, NRD, and municipal recreation areas in the region. Tables 2 and 3 include visitation data for some of the more popular recreation destinations.

County	Unit Name	2018 Visitation	2019 Visitation
Cass	E.T. Mahoney SP	827,372	800,129
	Platte River SP	532,451	518,383
	Louisville SRA	307,141	269,628
Gage	Rockford SRA	9,114	8,770
Lancaster	Branched Oak SRA	142,391	122464
	Pawnee SRA	351,434	277,894
	Conestoga SRA	19,693	15,552
	Wagon Train SRA	299,086	235,625
	Stagecoach SRA	103,853	85,809
	Bluestem SRA	89,655	83,231
	Olive Creek SRA	10,533	7,929
Nemaha	Indian Cave SP	261,100	224,100
Otoe	Riverview Marina SRA	27,500	700
	Arbor Lodge SHP	No data available	No data available
Sanders	Memphis SRA	9,980	No data available
Sarpy	Schramm SRA	38,551	24,995

Table 3: The Nebraska Game and Parks Commission provided the following visitation estimates.*

* NGPC noted that numbers were down in 2019 due to flooding

Close to three million people visit NGPC park and recreation areas in the CWPP region each year. ¹⁰ Although no visitor numbers are available for state WMAs, NGPC staff reports significant use by anglers and hunters.

Infrastructure

Webster defines infrastructure as: "the system of public works of a country, state, or region; also: the resources (such as personnel, buildings, or equipment) required for an activity." In the Southeast Nebraska CWPP region, infrastructure includes county, state, tribal, and federal roads and bridges, communications systems, the power

8 Southeast Nebraska Community Wildfire Protection Plan August, 2020

grid, water systems, hospitals, schools, parks and fairgrounds, public administration buildings, fire halls, public officials, law enforcement officers, and fire personnel. These systems, structures and people are critical to regional functionality. One of the goals of community planning is to protect the basic physical and organizational structure of communities. This infrastructure, in turn, protects citizens.

Regional infrastructure expedites access to a fire by emergency responders, allows them to communicate with one another and the public, facilitates evacuations and support functions, and assists recovery efforts after the event. It is important for both local and out-of-area responders to know what facilities and resources are available and where they are located.

Emergency evacuations depend on infrastructure. Immediate evacuation destinations are likely to be in areas away from the fire that have water, power, and room for gathering. Often fairgrounds and parks make good short-term destinations, as they have large parking areas, restrooms, and electricity. In a wildfire evacuation scenario, local officials will designate immediate evacuation destinations. During prolonged evacuation periods or when homes or access routes have been destroyed, longer range planning is needed. The Department of Homeland Security's website https://www.ready.gov/evacuating-yourself-and-your-family offers some ideas.

Prescribed Fire and Prescribed Burn Associations

In recent years, prescribed fire has increased as a method of keeping eastern redcedar encroachment in check, particularly in grasslands. Practitioners include individual landowners, groups of landowners in organized prescribed burn associations, non-profit organizations, and public agencies. The Tri-County Prescribed Burn Association operates in Lancaster, Seward, and Saline Counties. The Bohemian Alps Prescribed Burn Association operates in Butler and Saunders Counties.

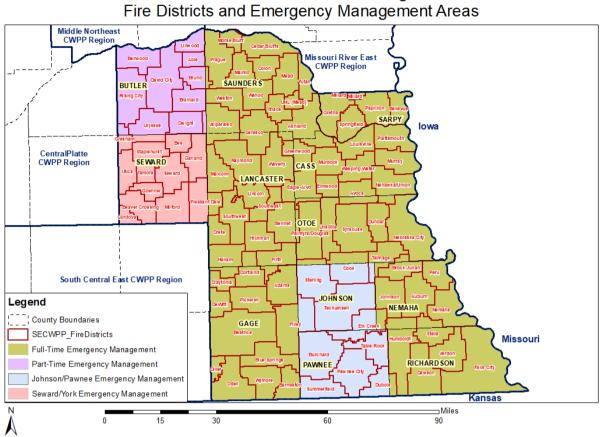
Wildland Urban Interface

The WUI is defined as areas where homes and other structures are built near or on lands prone to wildfire. According to the "Ready, Set, Go!" program, managed by the International Association of Fire Chiefs, the WUI is not necessarily a place, but a set of conditions that can exist in nearly every community. It can be a major subdivision or it can be four homes on an open range. National Fire Protection Association literature states that conditions include, but are not limited to, the amount, type, and distribution of vegetation; the flammability of the structures in the area and their proximity to fire-prone vegetation and to other combustible structures; weather patterns and general climate conditions; topography; hydrology; average lot size; and road construction. The WUI exists in every state in the country, and in every county/community within the CWPP boundary. The CWPP planning team has designated the entire CWPP region as WUI. Site-specific WUI issues are listed in each county section of this CWPP.

Fire Districts

There are 102 rural and municipal fire districts all or partially within the CWPP boundary. These are shown on Map 2. Reported fires by district are summarized in Table 5.

Each fire department was asked to provide current contact information, equipment lists, and a summary of their wildfire issues and concerns. The responses received appear in Appendix F.



Southeast Nebraska CWPP Region

Map 3: Fire Districts all or partly within the Southeast Nebraska CWPP Region.

Wildfire Hazard: History and Impacts

Historic Role of Fire

Prior to European settlement, large fires (started by lightning or intentionally as management activities by indigenous people) were common, and these fires kept the prairies free of most woody vegetation. Table 4 shows the prairies in the Southeast Nebraska region may have experienced a replacement fire interval of 3 to 5 years prior to Euro-American influence. However, since settlement, people have become increasingly adept at suppressing wildfire. Without fire, over time, forests became densely overcrowded and woody vegetation encroached on prairies.

		Fire Regime Characteristics						
Vegetation	Fire Severity	% of Fires	Mean Interval	Min. Interval	Maximum			
Community			(years)	(years)	Interval (years)			
Central Tallgrass	Replacement	75	5	3	5			
Prairie	Mixed	11	34	1	100			
	Surface or Low	13	28	1	50			

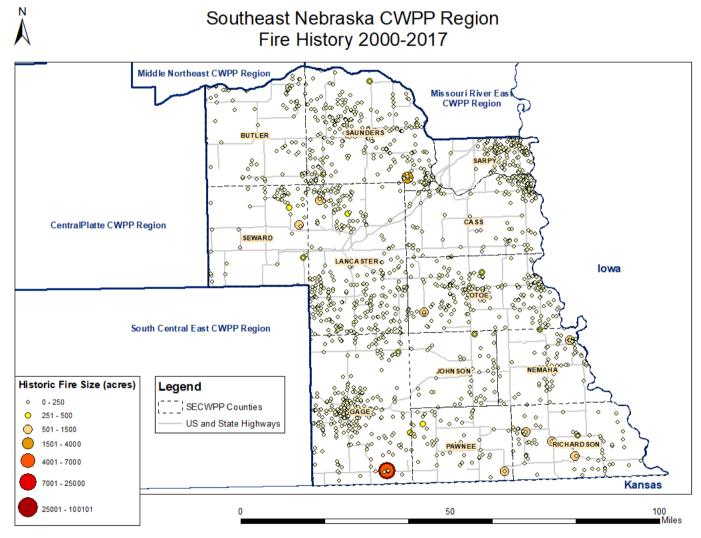
Table 4: Fire intervals for the Central Tallgrass Prairie type is shown above.¹¹

Local Fire History

Nebraska is no stranger to extremely large fires. In 1865 the US Army and ranchers intentionally set a 300 mile wide prairie fire during a dispute with Native Americans. The fire blackened the entire section of Nebraska south of the Platte River and west of Fort Kearny. It was visible from Colorado and Kansas, and eventually burned all the way to Texas. In Southeast Nebraska, wildfires exceeding 200 acres in size have occurred in nearly all of the

Southeast Nebraska Community Wildfire Protection Plan August, 2020 10

CWPP counties, and fires larger than 1,000 acres have occurred in half of the counties. The largest fires reported to the NFS were 7,500 acres and 5,000 acres in Gage County in April, 2000; 2,000 acres in Saunders County in March, 2014; and 1,200 acres in Nemaha County in March, 2014. Map 3 shows the locations of some of the larger fires reported in the CWPP area since 2000. In 2012, fire departments from across the state, including southeast Nebraska, provided support for major wildfires that burned nearly half a million acres in the Pine Ridge and the Niobrara Valley areas of Nebraska. As observed that year, and evidenced in historical research, rivers are not always a barrier to fire spread.¹²



Map 4: Some of the larger fires reported in the CWPP area since 2000 are shown in the map above. Departments reported 48 fires greater than 200 acres that burned nearly 34,000 acres.

Some fire districts voluntarily report their annual fire response data to the NFS. Table 5 shows the fire data reported by fire departments from 2000 to 2018.¹³ Because the fire districts vary in their level of reporting, there is no accurate, comprehensive fire history available for the CWPP area.

Fires Reported 2000-2018								
# Fires# Acres# Fires# AcresTotalMutual AidDepartmentHumanHumanLightningLightning# Fires# AcresResponses								
Abie	17	188	0	0	17	188	5	
Adams	37	214	3	573	40	787	5	

Department	# Fires Human	# Acres Human	# Fires Lightning	# Acres Lightning	Total # Fires	Total # Acres	Mutual Aid Responses
Alvo	5	.05	0	0	5	.05	0
Ashland	128	3,688	0	0	128	3,688	20
Auburn	58	225	1	.01	59	225	11
Avoca	23	77	0	0	23	77	3
Barneston	32	13,624	0	0	32	13,624	8
Beatrice City	31	10	0	0	31	10	109
Beatrice Rural	189	1,266	3	1	192	1,267	13
Beaver Crossing	5	26	0	0	5	26	0
Bee	33	324	1	.01	34	324	10
Bellevue	79	74	2	1	81	75	17
Bellwood	43	90	0	0	43	90	1
Bennet	148	675	2	11	150	686	15
Blue Springs	79	1,510	1	.1	80	1,510	15
Brainard	22	295	0	0	22	295	5
Brownville	8	14	0	0	8	14	3
Bruno	7	41	0	0	7	41	0
Burchard	58	2,465	1	.001	59	2,465	3
Cedar Bluffs	16	372	0	0	16	372	0
Ceresco	15	19	0	0	15	19	3
Clatonia	23	215	0	0	23	215	0
Colon	12	51	0	0	12	51	0
Cook	19	938	0	0	19	938	0
Cordova	9	111	0	0	9	111	1
Cortland	29	67	0	0	29	67	18
Crete	157	1,738	2	1	159	1,739	21
David City	58	754	0	0	58	754	1
Dawson	32	2,240	1	2	33	2,242	2
Dewitt	9	37	0	0	9	37	0
Diller	42	274	2	4	44	278	7
Dubois	8	1,098	0	0	8	1,098	0
Dunbar	12	112	0	0	12	112	11
Dwight	19	397	5	5	24	402	4
Eagle	30	195	1	1	31	196	4
Elmwood	7	16	0	0	7	16	11
Elk Creek	47	1,156	0	0	47	1,156	0
Falls City Rural	92	688	1	2	93	690	4
Falls City Volunteer	5	13	0	0	5	13	0
Filley	21	694	1	10	22	704	2
Firth	88	640	0	0	88	640	12
Garland	17	1,664	2	4	19	1,668	1
Goehner	3	11	0	0	3	11	6
Greenwood	44	182	1	2	45	183	1
Gresham	21	161	0	0	21	161	0
Gretna	5	70	0	0	5	70	0

Department	# Fires Human	# Acres Human	# Fires Lightning	# Acres Lightning	Total # Fires	Total # Acres	Mutual Aid Responses
Hallam	87	1,384	1	1	88	1,385	33
Hickman	125	877	0	0	125	877	18
Humboldt	42	1,929	1	2	43	1,931	4
Ithaca	20	29	0	0	20	29	1
Johnson	20	176	4	125	24	301	0
Julian	113	884	5	4	118	888	9
Linwood	25	168	1	.1	26	168	1
Louisville	35	112	1	.01	36	112	1
Malcolm	7	47	0	0	7	47	0
Malmo	16	49	0	0	16	49	0
Mead	21	227	0	0	21	227	46
Milford	1	1	0	0	1	1	0
Morse Bluff	16	291	0	0	16	291	4
Murdock	12	226	0	0	12	226	1
Murray	3	15	0	0	3	15	0
Nebraska City	126	1,029	1	.01	127	1,029	3
Nehawka	21	143	0	0	21	143	15
Nemaha	13	1,209	0	0	13	1,209	0
Odell	28	124	0	0	28	124	2
Palmyra	10	209	0	0	10	209	2
Papillion	95	98	0	0	95	98	1
Pawnee City	40	1,139	0	0	40	1,139	5
Peru	38	927	0	0	38	927	3
Pickrell	7	130	0	0	7	130	0
Plattsmouth	131	1,149	0	0	131	1,149	32
Pleasant Dale	65	1,340	1	.25	66	1,341	3
Prague	46	208	1	1	47	209	8
Raymond	63	1,699	0	0	63	1,699	17
Rising City	13	88	0	0	13	88	0
Southeast	29	92	0	0	29	92	3
Southwest	104	283	0	0	104	283	6
Springfield	3	3	0	0	3	3	0
Staplehurst	1	3	0	0	1	3	0
Steinauer	14	87	0	0	14	87	1
Stella	23	312	1	1	24	313	14
Sterling	38	885	2	6	40	891	0
Syracuse	88	612	0	0	88	612	16
Table Rock	44	1,401	2	2	46	1,403	0
Talmage	20	51	0	0	20	51	2
Tamora	7	132	0	0	7	132	2
Tecumseh	38	833	1	.1	39	833	1
Ulysses	17	191	1	.25	18	191	2
Unadilla	57	853	2	5	59	859	6

Department	# Fires Human	# Acres Human	# Fires Lightning	# Acres Lightning	Total # Fires	Total # Acres	Mutual Aid Responses
Union	15	247	0	0	15	247	12
Utica	11	83	0	0	11	83	2
Valparaiso	98	1,462	0	0	98	1,462	23
Verdon	19	807	1	.01	20	807	1
Wahoo	63	805	0	0	63	805	4
Waterloo	55	79	6	1	61	79	13
Waverly	30	111	0	0	30	111	4
Weeping Water	11	23	0	0	11	23	0
Weston	32	77	1	.03	33	77	5
Wymore	41	677	0	0	41	677	1
Yutan	24	23	0	0	24	23	2
Total	3,963	64,759	63	765	4,026	65,524	681

Table 5: Fires reported by Southeast Nebraska CWPP fire departments between 2000 and 2018. Departments reported a total of 314,961 volunteer hours for this period. Only departments that reported are listed. Some departments did not report every year. Actual numbers are higher.

Fire Hazard

In the years since European settlement, exclusion of low-intensity ground fires, limited forest management, and prolific regeneration of eastern redcedar have increased the fire danger in prairies and woodlands. This, combined with severe drought, created conditions conducive to the catastrophic wildfires of 2006 and 2012.

A statewide map of local mitigation planning areas is included in Appendix A. The Lower Platte North, Lower Platte South, Nemaha, Papio-Missouri, Lower Big Blue, and Upper Big Blue NRDs are the designated local mitigation planning areas for the Southeast Nebraska CWPP area. Each of the planning units has its own Multi-Jurisdictional Hazard Mitigation Plan that includes a discussion of wildfire hazard. Appendix D contains links to these plans. This CWPP builds on these plans to address specific wildfire concerns.

Planning team members and local fire departments identified specific "Areas of Concern" for each county in the CWPP region. These locations include the edges of municipalities and wooded areas along rivers and creeks where there are homes and other structures. Many of these areas have limited access and/or water availability. The team identified area-wide high-risk ignition sources such as dense undergrowth and, depending on time of year, dry weather conditions when fires can start from lightning and hot farm machinery. They also underscored the importance of addressing fuel load reduction in community mitigation plans. See Appendix A for maps.

Economic Impacts

Excessive fuel loading can affect local economies in many ways. It reduces available forage, and therefore the grazing carrying capacity, for livestock and wildlife. If woody fuels are removed by uncontrolled, high intensity wildfire, other resources are affected. Intense fires may induce hydrophobic soils, which significantly increase runoff and erosion in steep terrain. Loss of grazing capacity and decreased water quality can be long-lasting problems for landowners whose livelihoods depend on livestock and/or hunting income.

A proactive approach to reducing hazardous fuels can provide jobs and generate valuable wood products such as lumber, posts, and biomass. Mechanically thinning forests reduces the hazard and risk of intense wildfire, can improve grazing capacity and wildlife habitat, and can increase the amount of precipitation that reaches streams, lakes, and the water table. Adherence to the *Forestry Best Management Practices for Nebraska* (<u>https://nfs.unl.edu/documents/ruralforestry/NebraskaBMP.pdf</u>) by those conducting mechanical thinning operations can reduce the potential for soil erosion from equipment use.

14 Southeast Nebraska Community Wildfire Protection Plan DRAFT, 2020

Emergency Operations

Responsibilities and Mutual Aid Agreements

Volunteer fire departments are the first line of defense against wildfires on private and state lands. During large wildfires, they rely on mutual aid agreements with neighboring jurisdictions. The 102 fire departments in the CWPP area belong to one or more of the 14 mutual aid associations that overlap the region: 3 & 33, Big 8, Butler Co., Cass Co., Lancaster Co., Nemaha Co., Northeast Fireman's Assoc., Otoe Co., Richardson Co., Saline Co., Saunders Co., Seward Co., Southeast, and Tri-MA. See Appendix E for a complete list of mutual aid associations and member fire departments.

Each county has an emergency management protocol. Johnson and Pawnee Counties share an emergency manager. Seward County is part of the Seward/York Emergency Management Area. Each of the other counties has its own emergency manager. Map 3 shows the SECWPP Local Emergency Management Areas.

In addition to notification by Sheriff's Department personnel and/or dispatch, emergency management areas have notification from "Code Red" that allows them to develop groups that can be called in an emergency situation for notification of evacuations, hazardous material incidents, and any other emergency notification, including wildfire. This allows notification of a large geographical area or a group of people. This is an 'opt-in' program which can be used to notify residents in the area of wildfire events, but would likely not reach all members.

The state introduced the Salamander ID card check-in system for emergency response personnel and equipment prior to the 2012 wildfires. This identification and credentialing system allows first responders (agencies, personnel, and equipment) to more efficiently respond to incidents. It streamlines the incident check-in process and tracks time spent on an incident for both personnel and equipment. The ID cards use bar codes that identify equipment, people and their qualifications, and can track volunteers.

The Mobile Express program is used to track an incident. The Rapid Tag program helps track volunteers. A volunteer's driver's license is swiped and the data used to print an identification card which is then used by Mobile Express to track the volunteer. The program can also be used to generate a printed "Battle Book" that lists equipment (with picture, description, and ID card) and personnel so that first responders can check into an incident via radio without having to physically check in. Training for this system is ongoing statewide.

Staging Areas and Safety Zones

The forested drainages are separated by expanses of grasslands and farm ground. There are abundant potential staging area locations in the uplands away from the drainages. Grazed pastures, green alfalfa fields, and fallow farmland can provide staging areas away from forested areas. Fairgrounds and city parks are generally good staging areas, depending on the particular location of a wildfire. Safety zone sites are designated by fire officials and will depend upon the wildfire location and characteristics.

Roads/Bridges

In addition to the federal and state highways, the region is served by a network of county-maintained roads. Farm and ranch trails provide additional access for emergency vehicles. Restricted bridges and roads which could limit truck/lowboy passage have not been mapped in most fire districts. Developing such a map has been identified as a need that should be addressed (see *Action Plan* section).

Communications

Some radio compatibility issues in Nebraska were addressed after the 2012 wildfire season. Location-specific information about communications is listed in each county section of this CWPP for those entities that responded to requests for information. Gaps in cellular service exist across a few parts of the CWPP region, particularly in steeper drainages.

Some fire departments have access to data on infrastructure location via a secondary paging system called "I Am Responding."

Capabilities and Capacity

A listing of apparatus and staffing for each fire district is included in Appendix F. Through the Federal Excess Property Program (FEPP) and Fire Fighter Property (FFP) program, a cooperative effort with the U.S. Forest Service, the NFS acquires and reconditions excess equipment which is no longer needed by the federal government. This equipment is then loaned to rural fire districts, which are responsible for maintenance. When no longer needed, the equipment is returned to the NFS and either re-assigned or sold, with the proceeds being returned to the US Treasury or state program. In 2019 there were 879 pieces of FEPP equipment in use by 297 rural fire districts and emergency management areas across Nebraska, valued at \$105,225,700. In the Southeast Nebraska CWPP Region, there are 157 pieces of FEPP equipment, valued at \$14,162,700 and housed at 55 fire stations and substations.

These programs allow fire districts to obtain essential fire-fighting equipment at an affordable price. The NFS Fire Shop can also provide cooperating fire districts resources to reduce vehicle maintenance costs. This includes securing parts for vehicles and providing complimentary maintenance checks. Mechanics can also provide routine vehicle maintenance at the NFS Fire Shop in Mead or fire districts may use a trusted local mechanic. Two NFS mobile repair units are available to respond to the maintenance needs of cooperating fire districts. These units can provide routine repairs, as well as on-site support for cooperating districts in the event of catastrophic fires.

The Wildfire Control Act of 2013 enabled the establishment of Single Engine Air Tanker (SEAT) bases in Nebraska. Nebraska has a long history of utilizing aerial applicators for fire suppression, and the addition of permanent bases further enhances fire aviation and initial attack capabilities. SEAT bases are staffed by NFS personnel during the fire season, working with a SEAT on contract to Nebraska through its partners at NEMA. The permanent SEAT bases are located at Valentine, Chadron, Alliance, Scottsbluff, and McCook. In addition, a mobile SEAT base to support operations at airports without a permanent base is completed and stationed at the Ogallala airport. The SEAT provides critical observation and access for remote areas. Tanker support is critical for locations away from towns and for actively growing wildfires located in difficult terrain or spreading quickly. The focus of the program is to provide quick initial attack on small wildfires, keeping them small.

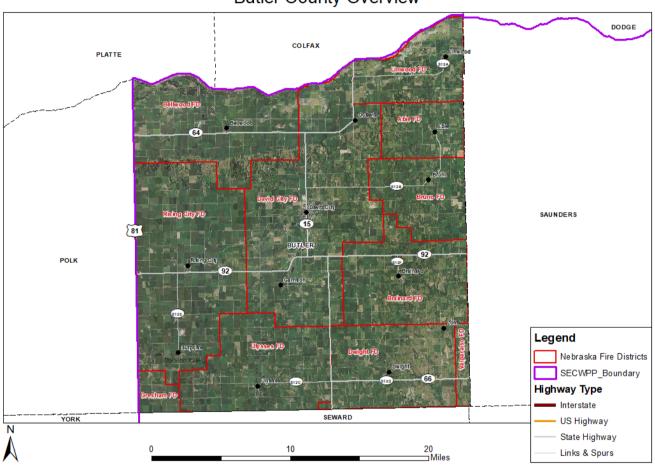
Training

The NFS, Nebraska State Fire Marshal's Office, and NEMA provide wildland fire training through classes in communities across the state, as well as mutual aid schools and State Fire School attended by thousands of people each year. In addition, the NFS sponsors the Nebraska Wildland Fire Academy, held annually in April at Fort Robinson SP. Launched as an interagency effort by the NFS and the USFS, the Academy provides opportunities for Nebraska volunteer firefighters to attend nationally-recognized wildland fire and incident management training at little or no cost, on a schedule that doesn't require them to be away from home more than what is already required by their volunteer efforts. It utilizes the expertise of local, state, and federal firefighters to ensure the fire training needs of Nebraska and the surrounding region are met. It also enables local volunteers to enter the national red card system and develop certifications that are recognized across the nation. Classes cover a variety of topics ranging from beginning to advanced firefighting techniques, Firewise[®] landscaping and construction, leadership, and fire prevention education. The classes offer flexibility and can be fine-tuned to meet the needs of local fire departments. NFS delivered and sponsored course hours grew from just 73 in 2007 to 10,506 in 2019. Wildland fire instructors are based in Ainsworth, Chadron, and Lincoln.

Community-Specific Considerations

BUTLER COUNTY

591 sq. miles 2017 population: 8,053



Southeast Nebraska CWPP Region Butler County Overview

Community Profile

Butler County lies in the northwest corner of the CWPP region. It is bounded on the east by Saunders County, on the south by Seward County, on the west by Polk County, and on the north by Colfax and Platte Counties. Incorporated municipalities include the county seat of David City (pop. 2,823), Abie (pop. 66), Bellwood (pop. 66), Brainard (pop. 317), Bruno (pop. 93), Dwight (pop. 195), Garrison (pop. 52), Linwood (pop. 88), Octavia (pop. 119), Rising City (pop. 356), Surprise (pop. 43), and Ulysses (pop. 160). Loma (2000 pop. 54) is an unincorporated community.

There are no federal lands within the county. State lands include 324 acres in three NGPC WMAs, and approximately 480 acres in school lands. There are 437 acres in three properties managed by three NRDs. Non-profit conservation lands include 166 acres in two Ducks Unlimited properties.

The entire county lies within the upland tallgrass prairie vegetation zone. Agriculture crop fields, hayland, and grazing lands cover much of the county. The Platte River forms the north county line. The main stem and the

north branch of the Big Blue River enter from Polk County and run southeast, joining in the south central part of Butler County before exiting into Seward County. Most of the county's woodlands are located along the rivers and their tributaries.

The areas most at-risk from wildfire are the lands surrounding municipalities and recreational and residential areas along the rivers where there are heavy fuels and limited access. The Rising City Fire Department identified Summit Township, Adamy Addition and all along the south bluffs of the Platte River Valley east of Adamy Addition as areas of particular concern due to multiple structures, difficult access, rough terrain, one way in/out, heavy fuels, and lack of water within effective distance. Areas of concern in Butler County were identified by steering committee members, fire chiefs, or in the statewide Priority Lands analysis; a map of them is included in Appendix A. All of Butler County lies within the boundaries of the WUI as defined in the introduction to this CWPP.

Infrastructure and Protection Capabilities

Fire Districts and Emergency Management Area

Fire districts all or partly within Butler County include Abie, Bellwood, Brainard, Bruno, David City, Dwight, Gresham, Linwood, Rising City, Valparaiso, and Ulysses. The county has a part-time emergency management director.

Water Sources

Most communities have municipal water systems. Farms and ranches are on wells. The Platte, and Big Blue Rivers and their larger tributaries are reliable water sources. Windmills can provide water when they are operational. Ponds and stock tanks are located on farms and ranches throughout the county. During drought conditions some of the ponds may not be reliable water sources.

Utilities/Phone Service

The Butler Public Power District provides electric service. Both cellular and landline telephone services are available in the county.

Roads and Bridges

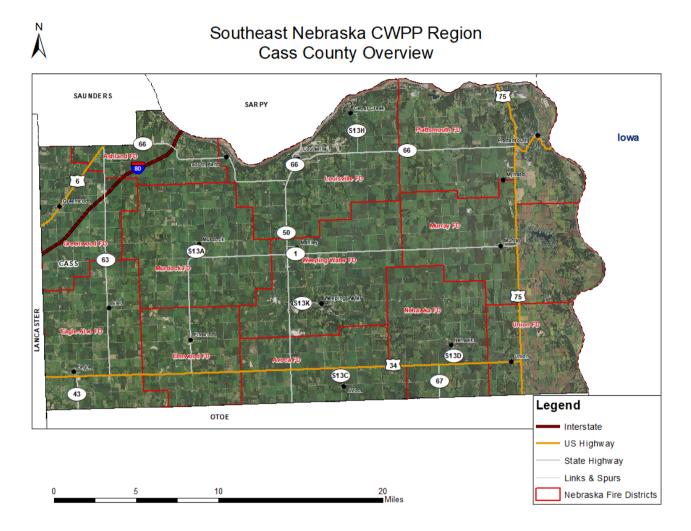
No specific information on roads or bridges was provided by Butler County officials.

Greatest Concerns

The Abie Fire Department noted that their greatest concerns are limited access, heavy fuel loads, and wind. The Rising City Fire Department's main concerns are manpower, equipment, water and access. The Ulysses Fire Department listed manpower as their chief concern.

CASS COUNTY

566 sq. miles 2017 population: 25,889



Community Profile

Cass County lies along the east edge of the CWPP area. It is bounded on the north by Sarpy and Saunders Counties, on the west by Lancaster County, on the south by Otoe County and on the east by Iowa. Incorporated municipalities include the county seat of Plattsmouth (pop. 6,451), Alvo (pop. 135), Avoca (pop. 246), Cedar Creek (pop. 402), Eagle (pop. 1,024), Elmwood (pop. 648), Greenwood (pop. 586), Louisville (pop. 1,106), Manley (pop. 167), Murdock (pop. 236), Murray (pop. 475), Nehawka (pop. 208), South Bend (pop. 102), Union (pop. 239), and Weeping Water (pop. 1,078). Mynard (no pop. data available) is an unincorporated community.

The entire county lies within the tallgrass prairie vegetation zone. Agriculture crop fields, hayland, and grazing lands cover much of the county. The Platte River forms the north county line. The Missouri River forms the east county line. The North Fork of the Little Nemaha River rises in the southwestern part of the county, and flows into Otoe County. Most of the county's woodlands are located along the rivers and their tributaries.

There are no federal lands within Cass County. State lands include 3,787 acres in five NGPC WMAs, 1,289 acres in four NGPC state parks, trails and recreation areas, 235 acres at the NFS Horning State Farm, and approximately 80 acres in school lands. There is a 113-acre property managed by the Lower Platte South NRD.

The lands most at-risk from wildfire are in the northern and eastern parts of the county, along the Missouri and Platte Rivers, where topography is rough and woody fuels are dense in some areas, creating high fire hazard. The Ashland Fire Department listed lake communities with high home density, infrastructure or other resources at high risk, or populated areas with one way in/out as areas of primary concern in their district. Areas of Concern identified by steering committee members, fire chiefs, or in the statewide Priority Lands analysis are shown on a map of in Appendix A. All of Cass County lies within the WUI boundary as defined in the introduction to this CWPP.

Protection Capabilities and Infrastructure

Fire Districts and Emergency Management Area

Volunteer fire departments all or partly within this part of Cass County include Ashland, Avoca, Eagle-Alvo, Elmwood, Greenwood, Louisville, Murdock, Murray, Nehawka, Plattsmouth, Union, and Weeping Water. The county has a full-time emergency manager.

Water Sources

Most communities have municipal water systems. Farms and ranches are on wells. The rivers and their larger tributaries are generally reliable water sources. Windmills can provide water when they are operational. There are small ponds and stock tanks on farms and ranches throughout the county. During drought conditions many ponds may not be reliable water sources.

Utilities/Phone Service

Electric service is provided by the Omaha and Nebraska Public Power Districts. Both cellular and landline telephone services are available in the county.

Roads and Bridges

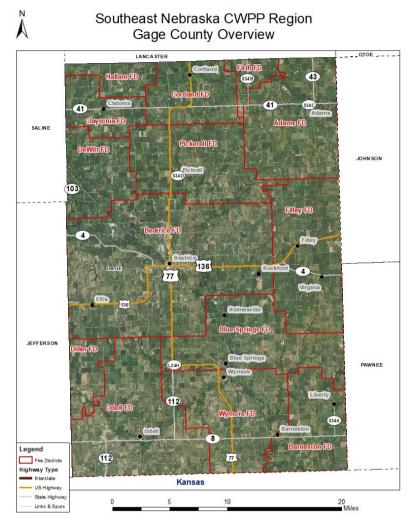
The Ashland Fire Department stated that some bridges in their district will not support equipment weight.

Greatest Concerns

The Ashland Fire Department listed rapid advancement due to high winds as their chief concern.



860 sq. miles 2017 population: 21,601



Community Profile

Gage County forms the southwest corner of the CWPP region. It is bounded on the west by Jefferson and Saline Counties, on the north by Lancaster County, on the east by Johnson and Pawnee Counties, and on the south by Kansas. Incorporated communities include the county seat of Beatrice (pop. 12,295), Adams (pop. 614), Barneston (pop. 111), Blue Springs (pop. 317), Clatonia (pop. 222), Cortland (pop. 474), Filley (pop. 128), Liberty (pop. 74), Odell (pop. 296), Pickrell (pop. 191), Virginia (pop. 58), and Wymore (pop. 1,384). Unincorporated communities include Ellis (no pop. data available), Holmesville (2010 pop. 51), and Rockford (no pop. data available).

The 142-acre Homestead National Monument is the only federal land within Gage County. State lands include 837 acres in five NGPC WMAs, 436 acres in one NGPC SRA, and approximately 200 acres in school lands. The Lower Big Blue NRD has approximately 539 acres in four recreation areas. Non-profit conservation lands include a 79-acre tract managed by Audubon.

The entire county lies within the tallgrass prairie vegetation zone. Agriculture crop fields, hayland, and grazing lands cover much of the county. The Big Blue River enters the northwest part of the county from Saline County and runs southeast into Kansas. The Middle Branch of the Big Nemaha River runs across the northeastern part of

the county between Lancaster and Johnson Counties. Most of the county's woodlands are located along the rivers and their tributaries.

Locations of special concern include population centers adjacent to wildlands where topography is rough and woody fuels are dense in some areas, creating high fire hazard. The areas most at-risk from wildfire are located along the rivers and major creeks. The 2016 Lower Big Blue NRD plan stated that Gage County is at highest risk in their planning area, and the Village of Clatonia has identified wildfire as a top concern. The 2019 HMP for the City of Beatrice noted a concern for wildfire throughout the city due to the high amount of WUI, particularly the riverfront, Southeast Community College campus, industrial park, the airport, Good Samaritan facility, and homes along the edges of city boundaries. The Beatrice fire chief identified locations throughout the city and edges of town, as well as many rural subdivisions, as at-risk WUI areas with multiple structures, difficult access, rough terrain, and heavy fuels. Specifically listed were the Covered Bridge area, Country Club Lane, Country Meadows, Flowing Springs area, Wildwood, Chester St., and Montgomery St. The Dewitt fire chief identified Turkey Creek and the Big Blue River as having difficult access. Other locations were identified in the statewide Priority Lands analysis; a map of them is included in Appendix A. All of Gage County's population centers, dispersed farms and ranches, and wooded areas along the rivers and streams lie within the boundaries of the WUI as defined in the introduction to this CWPP.

Protection Capabilities and Infrastructure

Fire Districts and Emergency Management Area

The Adams, Barneston, Beatrice, Blue Springs, Clatonia, Cortland, DeWitt, Diller, Filley, Firth, Hallam, Odell, Pickerell, and Wymore Fire Districts lie all or partly within Gage County. The county has a full-time emergency manager.

Infrastructure

The Beatrice engineering department is currently working on a GIS layer for their infrastructure. Homestead National Monument has an infrastructure GIS layer for their park unit.

Water Sources

Most communities have municipal water systems. Farms and ranches are on wells. The rivers and their larger tributaries are generally reliable water sources. Windmills can provide water when they are operational. There are small ponds and stock tanks on farms and ranches throughout the area. During drought conditions many ponds may not be reliable water sources.

Utilities/Phone Service

Electric service is provided by the Wymore Utilities and the Norris and Nebraska Public Power Districts. Both cellular and landline telephone services are available in the county.

Roads and Bridges

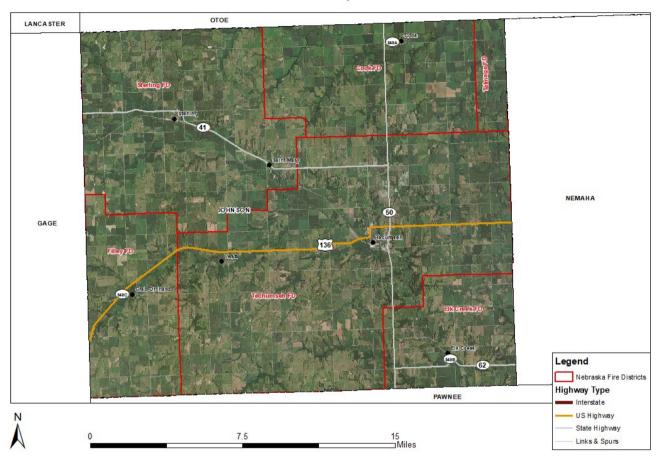
The Odell VFD noted that there are small wood bridges within the district that will not support equipment weight. The Hallam fire chief said that many bridges in their district are shut down per the county engineer.

Greatest Concerns

Beatrice Fire and Rescue noted that their greatest concern is life safety. The DeWitt VFD said that their biggest concern is protecting homes and having the personnel to fight fires. The Hallam VFD identified high winds and dry crops as their greatest concerns. The Homestead National Monument staff said their primary concerns are visitor safety and protecting historical structures.

JOHNSON COUNTY 377 sq. miles

2017 population: 5,185



Southeast Nebraska CWPP Region Johnson County Overview

Community Profile

Johnson County lies in the south central part of the CWPP area. It is bounded on the west by Gage County, on the north by Otoe County, on the east by Nemaha County, and on the south by Pawnee County. Incorporated municipalities include the county seat of Tecumseh (pop. 1,640), Cook (pop. 312), Crab Orchard (pop. 37), Elk Creek (pop. 95), and Sterling (pop. 464). Saint Mary and Vesta (no pop. data available) are listed as unincorporated communities in the county.

There are no federal lands in Johnson County. State lands include 2,459 acres in three NGPC WMAs and about 295 acres of school lands. The Nemaha NRD has approximately 161 acres in one recreation area. Non-profit conservation lands include 135 acres in two properties managed by Audubon and Pheasants Forever.

The entire county lies within the tallgrass prairie vegetation zone. Agriculture crop fields, hayland, and grazing lands cover much of the county. The North Fork of the Big Nemaha River crosses the county diagonally from northwest to southeast. The Middle Branch of the Big Nemaha River joins it west of Sterling. The South Fork of the Little Nemaha River dips into the northeast corner from Otoe County. Most of Johnson County's woodlands are located along the rivers and their tributaries.

Locations of special concern include population centers adjacent to wildlands and wooded areas along the rivers and streams. In the 2015 Nemaha NRD plan, Johnson County listed wildfire as a top concern. The Cook fire chief identified the Village of Cook as an area of concern due to multiple structures. Other locations were identified in the statewide Priority Lands analysis; a map of these areas is included in Appendix A. All of Johnson County's population centers, rural areas, and wooded waterways lie within the boundaries of the WUI as defined in the introduction to this CWPP.

Protection Capabilities and Infrastructure

Fire Districts and Emergency Management Area

Volunteer fire departments all or partly within Johnson County include Cook, Elk Creek, Filley, Sterling, Talmage, and Tecumseh. The county shares an emergency manager with Pawnee County.

Water Sources

Most communities have municipal water systems. Farms and ranches are on wells. The rivers and their larger tributaries are generally reliable water sources. Windmills can provide water when they are operational. There are small ponds and stock tanks on farms and ranches throughout the area. During drought conditions many ponds may not be reliable water sources.

Utilities/Phone Service

Electric service in Johnson County is provided by the City of Tecumseh, Auburn Board of Public Works, the Omaha Public Power District, and the Nebraska Public Power District. Both cellular and landline telephone services are available in the county.

Roads and Bridges

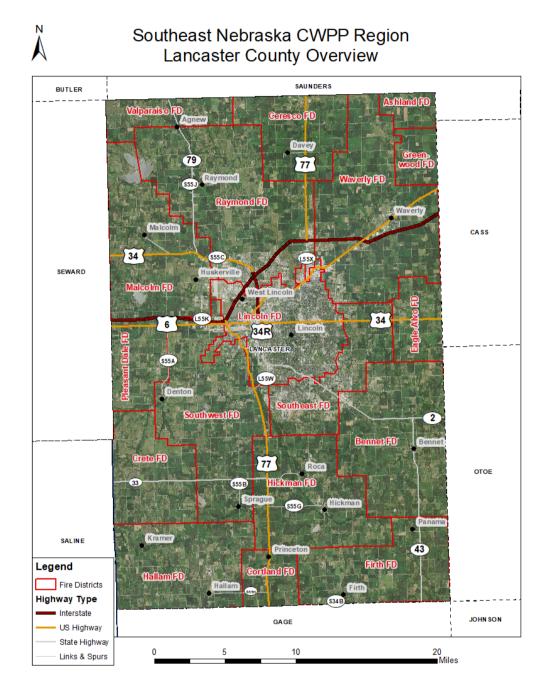
The Cook, Elk Creek, Talmage, and Tecumseh fire chiefs said that there are bridges in their district not rated high enough to support their larger trucks.

Greatest Concerns

The Cook VFD noted that their greatest concerns are weather and water supplies. The Elk Creek VFD named water and manpower as their biggest concerns. The Talmage fire department said that being able to get in and out of rural farms and areas with no water are their main concerns. The Tecumseh fire chief identified getting control and making the public aware for safety considerations are his department's greatest concerns.

LANCASTER COUNTY

846 sq. miles 2017 population: 314,358



Community Profile

Lancaster County is located near the center of the CWPP region. It is bounded on the north by Saunders County, on the east by Cass and Otoe Counties, on the south by Gage County, and on the west by Seward and Saline Counties. Incorporated municipalities include the state capitol and county seat of Lincoln (pop. 284,736), Bennet (pop. 892), Davey (pop. 156), Denton (pop. 204), Firth (pop. 577), Hallam (pop. 240), Hickman (pop. 2,221), Malcom (pop. 399), Panama (pop. 281), Raymond (pop. 183), Roca (pop. 290), Sprague (pop. 151), and Waverly (pop. 3,328). Agnew, Kramer, and Princeton (no pop. data) are listed as unincorporated communities. Huskerville is listed as a populated place within the City of Lincoln.

Public lands in Lancaster County include 15,262 acres in 15 state WMAs and seven SRAs; 2,158 acres in 24 NRD properties; 178 Department of Defense acres; and 534 acres of state school lands. There are 1,402 acres in five large municipally-owned or managed areas, plus many smaller municipal and county-owned parks.

The entire county lies within the upland tallgrass prairie vegetation zone. Agriculture crop fields, hayland, and grazing lands cover much of the county. The main stem and the South Fork of the Little Nemaha River and the North and Middle Forks of the Big Nemaha River all rise in the southern and eastern parts of Lancaster County and exit into Otoe and Gage Counties. Most of the county's woodlands are located along the rivers and their tributaries.

Locations of special concern include population centers adjacent to wildlands and wooded areas along the rivers and streams. The Bennet fire chief expressed concern about "acreage subdivisions" and said that most developments, including one in the Village of Bennet, only have one way in and out. The Crete VFD said there is a lot of subdivision moving out from Lincoln. Many have only one-way in/out and have wildland conditions within 20 feet of structures. They have mapped these. The Hickman VFD identified several subdivisions in their district with a WUI between CRP grassland and acreage developments (Meadowlark Hills Addition-Blocks 1 & 2, Whitetail Ridge Addition, Poe Estates-Blocks 1 & 2, Cedar Woods Estates Addition); CRP surrounded by cropland and wooded drainageways vulnerable to harvest season ignition; rural acreages bordering wooded state recreation areas; and suburban subdivisions which directly abut cropland susceptible to harvest season ignitions. The Ashland Fire Department listed lake communities with high home density, infrastructure or other resources at high risk, or populated areas with one way in/out as areas of primary concern in their district. Lincoln Fire and Rescue stated that they are experiencing an increasing problem with urban/wildland interface due to "common areas" in new neighborhoods. They have experienced structural damage due to fire originating in these vegetation areas. LFR lacks wildland equipment and PPE for wildland firefighting. LSR must mutual aid these resources from mutual aid departments. This delay increases risk. Issues in these areas include multiple structures, difficult access, rough terrain, one way in/out, heavy fuels, lack of water within effective distance, and lack of wildland firefighting equipment. The Southwest Rural Fire Protection District is concerned about Wilderness Park, on the west edge of Lincoln, due to multiple structures, difficult access, rough terrain, one way in/out, and heavy fuels. The US Army Corps of Engineers, Missouri River Project staff noted that Holmes Lake in Lincoln is surrounded by dense urban housing. It has better access than the Omaha Lakes but still has a high risk. The Lower Platte South NRD noted some of their saline wetlands adjacent to residential areas. Other locations were identified in the statewide Priority Lands analysis; a map of these areas is included in Appendix A. All of Lancaster County's population centers, rural areas, and wooded waterways lie within the boundaries of the WUI as defined in the introduction to this CWPP.

Protection Capabilities and Infrastructure

Fire Districts and Emergency Management Area

18 volunteer fire departments lie all or partly within Lancaster County: Ashland, Bennet, Ceresco, Cortland, Crete, Eagle-Alvo, Firth, Greenwood, Hallam, Hickman, Lincoln, Malcolm, Pleasant Dale, Raymond, Southeast, Southwest, Valparaiso, and Waverly. Lincoln-Lancaster Emergency Management serves the entire county.

Land Management Activities Related to Fire and Related Fire History Lincoln Parks

Pioneers Park reports they do not have a specific fire preparedness plan. Trails and roads cross the park and act as fire breaks. On a rotating basis, they selectively burn and hay 10-20% of the park annually. Forest thinning and cedar removal are conducted as needed due to dead or storm damage. At a minimum, all understory low growth vegetation is mowed at least annually.

They have been burning the less-trafficked areas for 12 years. Their burns cover between 2-20 acres when near buildings and roads, and 20-120 acres in the wilder areas. A cigarette ignited a wildfire in 2011, burning about

26 Southeast Nebraska Community Wildfire Protection Plan
August, 2020

170 acres before it was stopped at a grazed bison area by a quickly-installed tilled line. It burned within a quarter mile of their main building; the nearby Southwest Rural Fire Department attacked the wildfire while the urban Lincoln Fire and Rescue remained stationed at the structures to defend them if needed. They usually mow 20'-30' fire breaks in the fall along the roadways and prairie edges to help mitigate any potential wildfires at Pioneers Park Nature Center. There were also some smaller prescribed fires conducted by staff at Pioneers Park starting around 1980, but they were never larger than 20 acres and not annual.

In the Wilderness Park and Prairie Corridor properties, they count more on roadways as wildfire fire breaks, and they thin cedars to lessen the severity and intensity of potential wildfires. Mechanical thinning is done with help from many volunteer groups, Parks staff with loppers and chainsaws, and a track steer with forestry attachment. They generally thin from the edges and move inward.

The Pioneers Park Nature Center hosts volunteer prescribed fire training and information classes for the community. Several adjacent landowners have attended these and have reported that they value it as a preventative measure to against intense wildfires.

Because Lincoln Parks are in the urban interface, their burns are usually small, and they are mindful of smoke management. They will cancel burns if the smoke forecast changes. They are under strict standards for air quality; their governing agency, Lincoln-Lancaster County Health Department, used the Air Quality Index limit of 50 as the high end for six years; it's now been bumped up to 75.

Water Sources

Most communities have municipal water systems. Farms and ranches are on wells. The rivers and their larger tributaries are generally reliable water sources. Windmills can provide water when they are operational. There are small ponds and stock tanks on farms and ranches throughout the area. During drought conditions many ponds may not be reliable water sources.

Utilities/Phone Service

Electric service in Lancaster County is provided by the Nebraska Public Power District and the Lincoln Electric System. Both cellular and landline telephone services are available in the county.

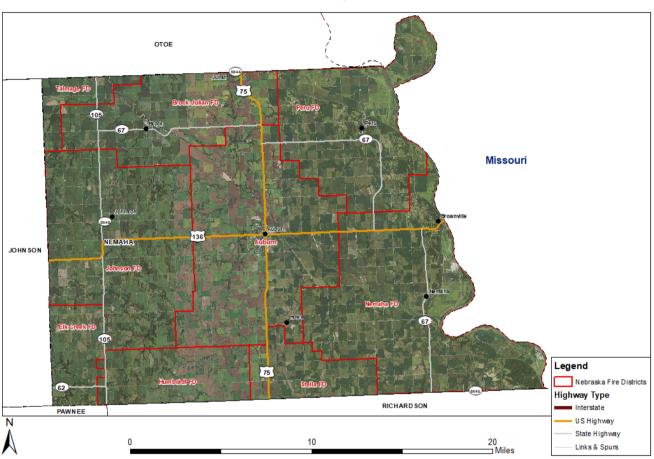
Roads and Bridges

The Bennet VFD reported that some of the bridges on gravel roads will not support heavy equipment, and several bridges have been closed. The Crete VFD reported bridges that will support brush rigs but not a 3,000-gallon tanker. They have mapped these, as well as closed roads and bridges and impassible or dry-weather-only roads. The Hallam fire chief said that many bridges in their district are shut down per the county engineer.

Greatest Concerns

The Ashland Fire Department listed rapid advancement due to high winds as their chief concern. The Bennet Fire Department noted that their greatest concerns are the speed that a fire might spread and structures in the fire's path. The Crete VFD is looking to partner with their local university to create a comprehensive GIS layer for the district. They are currently mapping potential fire paths that would allow a wildfire to travel more than 2 miles. They stated that the wildland urban interface is their biggest problem. The Hallam fire chief named high winds and dry crops as their greatest concerns. The Hickman VFD identified having adequate numbers of personnel properly trained in wildland fire suppression as their biggest concern. Lincoln Fire and Rescue cites lack of specialized equipment, lack of training, and reliance on mutual aid as their main concerns. The US Army Corps of Engineers, Missouri River Project staff's greatest concern is threats to neighbors' properties and homes.

NEMAHA COUNTY 410 sq. miles 2017 population: 6,949



Southeast Nebraska CWPP Region Nemaha County Overview

Community Profile

Nemaha County lies in the southeast part of the CWPP region. It is bounded on the north by Otoe County, on the west by Johnson County, on the south by Pawnee and Richardson Counties, and on the east by Missouri. Incorporated communities include the county seat of Auburn (pop. 3,302), Brock (pop. 107), Brownville (pop. 125), Johnson (pop. 325), Julian (pop. 55), Nemaha (pop. 141) and Peru (pop. 760). There are no unincorporated communities.

Besides municipal lands, public lands in Nemaha County include 5,503 acres in NGPC parcels (SP, SRAs, and WMAs) and 109 acres of state school lands.

The entire county lies within the tallgrass prairie vegetation zone. Agriculture crop fields, hayland, and grazing lands cover much of the region. The Missouri River forms Nemaha County's east boundary. The Little Nemaha River bisects the county from northwest to southeast. Most of the woodlands are located along the rivers and their tributaries.

Locations of special concern include population centers adjacent to wildlands and wooded areas along the rivers and streams. In the 2015 Nemaha NRD plan, participants listing wildfire as a top concern include Nemaha County and the municipalities of Johnson, Julian, and Peru. The Peru fire chief noted that the Missouri River bluffs along the district's east edge have difficult access, rough terrain, and lack of water within effective distance. He also named areas containing multiple homes with a single access and surrounded by woodlands. The Talmage fire chief did not name individual locations, but said that rural homes with difficult access, multiple structures, heavy fuels, rough terrain, one way in/out, and lack of water within effective distance are concerning. Other locations were identified in the statewide Priority Lands analysis; a map of these areas is included in Appendix A. All of Nemaha County's population centers, rural areas, and wooded waterways lie within the boundaries of the WUI as defined in the introduction to this CWPP.

Protection Capabilities and Infrastructure

Fire Districts and Emergency Management Area

Volunteer fire districts all or partly within Nemaha County include Auburn, Brock-Julian, Elk Creek, Humboldt, Johnson, Nemaha, Peru, Stella, and Talmage. The county has a full-time emergency manager.

Water Sources

Most communities have municipal water systems. Farms and ranches are on wells. The rivers and their larger tributaries are generally reliable water sources. Windmills can provide water when they are operational. There are small ponds and stock tanks on farms and ranches throughout the area. During drought conditions many ponds may not be reliable water sources.

Utilities/Phone Service

Electric service in Nemaha County is provided by the Auburn Board of Public Works. Both cellular and landline telephone services are available in the county.

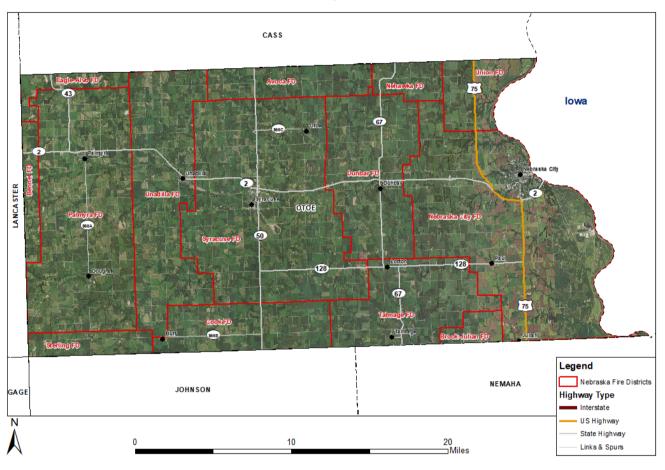
Roads and Bridges

The Elk Creek and Talmage fire chiefs said that there are bridges in their district not rated high enough to support their larger trucks. The Peru fire department identified one bridge west of Peru that will not allow trucks according to weight limit.

Greatest Concerns

The Elk Creek VFD named water and manpower as their biggest concerns. The Peru fire chief noted that dry conditions, wind, and limited access/rough terrain can be problematic. The Talmage fire department said that being able to get in and out of rural farms and areas with no water are their main concerns.

OTOE COUNTY 619 sq. miles 2017 population: 16,027



Southeast Nebraska CWPP Region Otoe County Overview

Community Profile

Otoe County lies in the east central part of the CWPP region. It is bounded on the north by Cass County, on the west by Lancaster County, on the south by Johnson and Nemaha Counties, and on the east by Iowa. Incorporated communities in the county include the county seat of Nebraska City (pop. 7,313), Burr (pop. 58), Douglas (pop. 178), Dunbar (pop. 192), Lorton (pop. 41), Otoe (pop. 175), Palmyra (pop. 563), Syracuse (pop. 1,985), Talmage (pop. 241), and Unadilla (pop. 321). Paul (no pop. data) is listed as an unincorporated community.

Besides municipal lands, public lands include 2,335 acres in five NGPC WMAs, one SRA and one State Historical Park; 39 acres in one NRD property; and 240 acres in state school lands. There is one 14-acre non-profit conservation property managed by Audubon.

The entire county lies within the tallgrass prairie vegetation zone. Agriculture crop fields, hayland, and grazing lands cover much of the region. The Missouri River forms Otoe County's east boundary. The main stem, north fork, and south fork of the Little Nemaha River enter the county from the north and west, joining into a single stream in the south central part of the county before exiting into Nemaha County. Most of the woodlands are located along the rivers and their tributaries.

30 Southeast Nebraska Community Wildfire Protection Plan ■ August, 2020

Locations of special concern include population centers adjacent to wildlands and wooded areas along the rivers and streams. In the 2015 Nemaha NRD plan, participants listing wildfire as a top concern included Otoe County and the municipalities of Douglas, Nebraska City, Palmyra, Syracuse, and Unadilla. The Douglas VFD identified an area southwest of Douglas with difficult access, rough terrain, one way in and out, heavy fuels, and lack of water within an effective distance. The Bennet fire chief expressed concern about "acreage subdivisions" and said that most developments only have one way in and out. The Talmage fire chief said that in the village of Lorton there are several dead end streets. Other locations were identified in the statewide Priority Lands analysis; a map of these areas is included in Appendix A. All of Otoe County's population centers, rural areas, and wooded waterways lie within the boundaries of the WUI as defined in the introduction to this CWPP.

Protection Capabilities and Infrastructure

Fire Districts and Emergency Management Area

Volunteer fire departments all or partly within Otoe County include Avoca, Bennet, Brock-Julian, Cook, Dunbar, Eagle-Alvo, Palmyra-Douglas, Nebraska City, Nehawka, Sterling, Syracuse, Talmage, Unadilla, and Union. The county has a full-time emergency manager.

Water Sources

Most communities have municipal water systems. Farms and ranches are on wells. The rivers and their larger tributaries are generally reliable water sources. Windmills can provide water when they are operational. There are small ponds and stock tanks on farms and ranches throughout the area. During drought conditions many ponds may not be reliable water sources.

Utilities/Phone Service

Electric service in Otoe County is provided by the Omaha Public Power District and Nebraska City Utilities. Both cellular and landline telephone services are available in the county.

Roads and Bridges

The Bennet VFD reported that some of the bridges on gravel roads will not support heavy equipment, and several bridges have been closed. The Cook, Syracuse, and Talmage fire chiefs said that there are bridges in their district not rated high enough to support their larger trucks. The Douglas fire department ranked bridges as a major issue, stating they have three 3-ton bridges in their jurisdiction, and the only other access is minimum maintenance roads. The Nebraska City VFD expressed concern about possibly outdated bridges. The Unadilla fire chief ranked bridge limits as a primary issue.

Greatest Concerns

The Bennet Fire Department noted that their greatest concerns are the speed that a fire might spread and structures in the fire's path. The Cook VFD noted that their biggest concerns are weather and water supplies. The Douglas fire chief said their major concerns are lack of personnel and distance to water sources. The Nebraska City VFD said that water tenders are their biggest concern. The Syracuse VFD noted that they have very few acres of grassland or timberland in their district; most of it is in cropland. The Talmage fire department said that being able to get in and out of rural farms and areas with no water are their greatest concerns. The Unadilla VFD listed containment as their primary concern and said lack of water within effective distance is an issue.

PAWNEE COUNTY 433 sq. miles

2017 population: 2,641

NEMAHA JOHN SON RICHARD SON GAGE AWNEE Legend Nebraska Fire Districts Highway Type Interstate Kansas **US Highway** N State Highway 10 20 Links & Spurs Miles

Southeast Nebraska CWPP Region Pawnee County Overview

Community Profile

Pawnee County lies on the south central edge of the CWPP region. It is bounded on the west by Gage County, on the north by Johnson and Nemaha Counties, on the east by Richardson County, and on the south by Kansas. Incorporated communities in the county include the county seat of Pawnee City (pop. 824), Burchard (pop. 76), Du Bois (pop. 140), Lewiston (pop. 65), Steinauer (pop. 72), and Table Rock (pop. 258). There are no unincorporated communities.

Besides municipal lands, public lands include 3,117 acres in nine NGPC WMAs, 341 acres in one NRD property; and 127 acres in state school lands. There is one 396-acre non-profit conservation property managed by Audubon.

The entire county lies within the tallgrass prairie vegetation zone. Agriculture crop fields, hayland, and grazing lands cover much of the region. The North Fork of the Big Nemaha River enters the northeast part of county from Johnson County, and the South Fork enters the southeast corner from Kansas. Both exit into Richardson County. Most of the woodlands are located along the rivers and their tributaries.

Locations of special concern include population centers adjacent to wildlands and wooded areas along the rivers and streams. In the 2015 Nemaha NRD plan, Pawnee County listed wildfire as a top concern. The Du Bois VFD identified Iron Horse Lake northwest of Du Bois as having difficult access, one way in and out, and lack of water within an effective distance. They also noted a rural part of a mutual aid area in northern Nemaha County, Kansas as having difficult access, rough terrain, and lack of water within an effective distance. The Table Rock VFD identified the Steinauer area as a concern due to multiple structures. Other locations were identified in the statewide Priority Lands analysis; a map of these areas is included in Appendix A. All of Pawnee County's population centers, rural areas, and wooded waterways lie within the boundaries of the WUI as defined in the introduction to this CWPP.

Infrastructure and Protection Capabilities

Fire Districts and Emergency Management Area

Volunteer fire departments all or partly within Pawnee County include Burchard, Du Bois, Elk Creek, Pawnee City, Summerfield, and Table Rock. The county shares an emergency manager with Johnson County.

Water Sources

Most communities have municipal water systems. Farms and ranches are on wells. The rivers and their larger tributaries are generally reliable water sources. Windmills can provide water when they are operational. There are small ponds and stock tanks on farms and ranches throughout the area. During drought conditions many ponds may not be reliable water sources.

Utilities/Phone Service

Electric service in Pawnee County is provided by the Omaha Public Power District. Both cellular and landline telephone services are available in the county.

Roads and Bridges

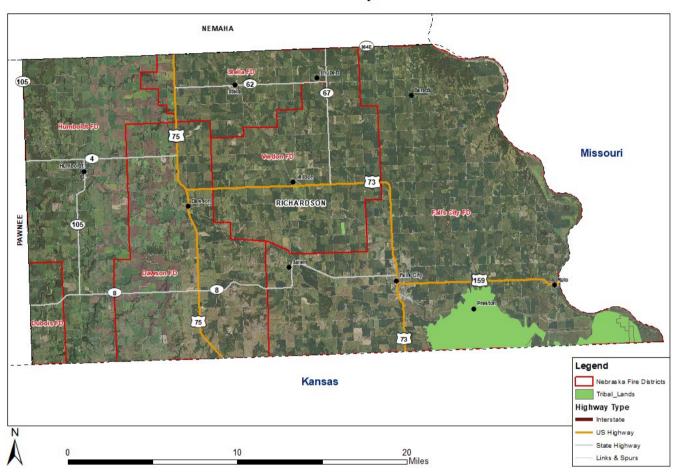
The Du Bois, Elk Creek, Summerfield, and Table Rock fire chiefs stated that there are bridges in their district that will not support equipment weight.

Greatest Concerns

The Du Bois and Elk Creek fire chiefs said their greatest concerns are water sources and manpower.

RICHARDSON COUNTY

555 sq. miles 2017 population: 7,969



Southeast Nebraska CWPP Region Richardson County Overview

Community Profile

Richardson County forms the southeast corner of both the CWPP region and Nebraska. It is bounded on the west by Pawnee County, on the north by Nemaha County, on the east by Missouri, and on the south by Kansas. Incorporated communities include the county seat of Falls City (pop. 4,187), Barada (pop. 23), Dawson (pop. 136), Humboldt (pop. 813), Preston (pop. 26), Rulo (pop. 162), Salem (pop. 104), Shubert (pop. 139), Stella (pop. 144), and Verdon (pop. 161). There are no unincorporated communities in the county.

Besides municipal lands, public lands in Richardson County include 2,841 acres in six NGPC WMAs and one state park; 503 acres in one NRD property; and 570 acres of state school lands. There are 13,436 acres in tribal lands.

The entire county lies within the tallgrass prairie vegetation zone. Agriculture crop fields, hayland, and grazing lands cover much of the region. The Missouri River forms the east boundary of Richardson County. The North and South Forks of the Big Nemaha River enter the west part of the county from Pawnee County, joining to form the main stem of the Big Nemaha River before flowing into the Missouri River near the southeast corner. Most of the county's woodlands are located along the rivers and their tributaries.

Locations of special concern include population centers adjacent to wildlands and wooded areas along the rivers and streams. The Du Bois VFD noted a rural part of a mutual aid area in northern Nemaha County, Kansas as having difficult access, rough terrain, and lack of water within an effective distance. The Falls City Municipal Fire Department identified several WUI areas of concern in and abutting the city, particularly the airport, an industrial tract with no hydrant between the railroads, and three multi-floor apartment complexes. Other locations were identified in the statewide Priority Lands analysis; a map of these areas is included in Appendix A. All of Richardson County's population centers, rural areas, and wooded waterways lie within the boundaries of the WUI as defined in the introduction to this CWPP.

Infrastructure and Protection Capabilities

Fire Districts and Emergency Management Area

Fire departments all or partly within Richardson County include Dawson, Du Bois, Falls City, Humboldt, Stella, and Verdon. The county has a full-time emergency manager.

Water Sources

Most communities have municipal water systems. Farms and ranches are on wells. The rivers and their larger tributaries are generally reliable water sources. Windmills can provide water when they are operational. There are small ponds and stock tanks on farms and ranches throughout the area. During drought conditions many ponds may not be reliable water sources.

Utilities/Phone Service

Electric service in Richardson County is provided by the Auburn Board of Public Works. Both cellular and landline telephone services are available in the county.

Roads and Bridges

The Du Bois and Verdon fire chiefs stated that there are bridges in their district that will not support equipment weight.

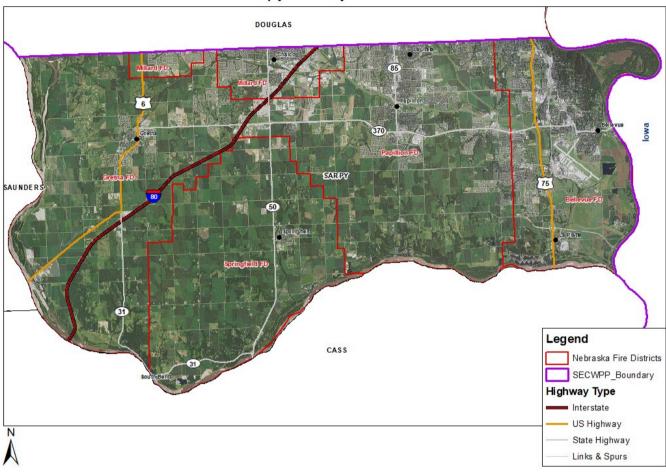
Greatest Concerns

The Du Bois fire chief said their greatest concerns are water sources and manpower. The Falls City Municipal Fire Department identified as concerns wind and lack of manpower at some times of the year. The Verdon VFD stated that their primary concerns are water supply and daytime manpower.

SARPY COUNTY

248 sq. miles 2017 population: 181,439

Southeast Nebraska CWPP Region Sarpy County Overview



Community Profile

Sarpy County lies in the northeast corner of the CWPP region. It is bounded on the south by Cass County, on the west by Saunders County, on the north by Douglas County, and on the east by Iowa. Incorporated communities include the county seat of Papillion (pop. 19,539), Bellevue (pop. 53,424), Gretna (pop. 5,062), La Vista (pop. 17,116), and Springfield (pop. 1,603). Chalco (2018 pop. 11,689) is a suburb of Omaha that is listed as a census-designated place, but has no municipal government. La Platte (pop. 61) is listed as an unincorporated community.

Besides municipal lands, public lands in Sarpy County include 1,886 acres in four NGPC properties; 1,295 acres in two NRD recreation areas; 3,142 acres in US Department of Defense properties; and 257 acres of state school lands. In the northeast corner of the county there are 1,489 acres in the Fontanelle Forest Local Resource Management Area, and the Girl Scouts of America operate a 78-acre camp.

The entire county lies within the tallgrass prairie vegetation zone. Agriculture crop fields, hayland, and grazing lands cover most of the western and southern portions of the county. Urban areas encompass much of the northern and northeastern parts of the county. The Missouri River forms the east boundary of Sarpy County, and the Platte River forms its south and west boundaries. The Elkhorn River enters the northwest corner from

36 Southeast Nebraska Community Wildfire Protection Plan ■ August, 2020

Douglas County, and joins the Platte River near the middle of the west county line. Most of the county's woodlands are located along the rivers and their tributaries.

Locations of special concern include population centers adjacent to wildlands and wooded areas along the rivers and streams. The 2016 Papio-Missouri NRD Hazard Mitigation Plan's Sarpy County section identified top concerns for Bellevue: "The City of Bellevue is located [west of the 1,400-acre] Fontenelle Forest . . . on the Missouri River. Due to the proximity of the forest to homes, the local planning team identified wildfire as a hazard of concern for the city." Fontanelle Forest staff identified the structures in their public use areas, the areas adjacent to residential development and Gifford Farm, and a power line as areas of concern.

The Gretna fire chief said there is an area south of Gretna that has multiple structures, difficult access, rough terrain, heavy fuels, and lack of water within an effective distance. The Millard Suburban Fire District #1 identified an area northwest of 204th and Giles with difficult access, rough terrain, one way in and out, and lack of water within an effective distance. They also named Chalco Recreation Area as having difficult access, rough terrain, heavy fuels, and lack of water within an effective distance.

The Springfield fire chief identified the Meadow Oaks and Little Prairie subdivisions as areas of concern due to multiple structures, difficult access, rough terrain, one way in/out, heavy fuels, and lack of water within effective distance. The department also has broader concerns: "The Springfield Fire Department covers a mostly rural area of south central Sarpy County. There is significant growth going on in the county that is quickly changing the dynamic of our response area. Large commercial development is happening on our northern border and acreages are filling in the rural area."

A map of the county's Areas of Concern is included in Appendix A. All of Sarpy County's population centers, rural areas, and wooded waterways lie within the boundaries of the WUI as defined in the introduction to this CWPP.

Infrastructure and Protection Capabilities

Almost all of Sarpy County's GIS data is available on their public portal: https://gis.sarpy.com.

Fire Districts and Emergency Management Area

Fire departments all or partly within Sarpy County include Bellevue, Gretna, Millard, Papillion, and Springfield. The county has a full-time emergency manager.

Land Management Activities Related to Fire

Fontenelle Forest

Fontenelle Forest conducts prescribed fire on much of its upland forest and savanna. Primary fuel types are TL1, TL2, and TL6, with very little GR2 and TL5 interspersed. Only in periods of extreme drought is laddering likely. Although they have a fuel break in place at the southern end of their property on the floodplain, they do not conduct prescribed fire in the floodplain currently, due to insufficient fire breaks. Primary fuel types in these areas are GR6, GR8, TU2, TL2, SB2, with variability based on wetland conditions. Due to multiple flood events over the past 8 years, there is a significant amount of blowdown in some areas, along with snags. They have assessed a higher likelihood of ignition in a dry/dormant floodplain than in the uplands.

They work with the Bellevue Fire Department to secure burn permits, and pre-submit their burn plans for approval. They maintain their firebreaks before each prescribed burn. Their fire crew consists of staff and volunteers who have received National Wildfire Coordinating Group (NWCG) Wildland Firefighter Type II training and maintain an annual work capacity test of at least moderate level. They also work with partners who may not be trained through NWCG but conduct prescribed fire in their organizations. They notify neighbors and the community prior to burning. They consider their burns to occur in a true WUI, due to their buildings and infrastructure such as bridges/ boardwalks, and neighbor houses adjacent to burn units. They also plan for and

monitor smoke, since they are in a metropolitan area. Their equipment consists of standard wildland firefighting hand tools, bladder bags, two UTV pump skids, and a 300-gallon pump skid with hoses on a pick-up truck. They also have a portable pump, leaf-blowers, chainsaws, and drip torches.

Water Sources

Most communities have municipal water systems. In the Papillion fire service area two water utilities provide service – the Metropolitan Utilities District and the City of Papillion. Farms and ranches are on wells. The rivers and their larger tributaries are generally reliable water sources. Windmills can provide water when they are operational. There are small ponds and stock tanks on farms and ranches throughout the area. During drought conditions many ponds may not be reliable water sources.

Utilities/Phone Service

Electric service in Sarpy County is provided by the Omaha Public Power District and Black Hills Energy. Both cellular and landline telephone services are available in the county.

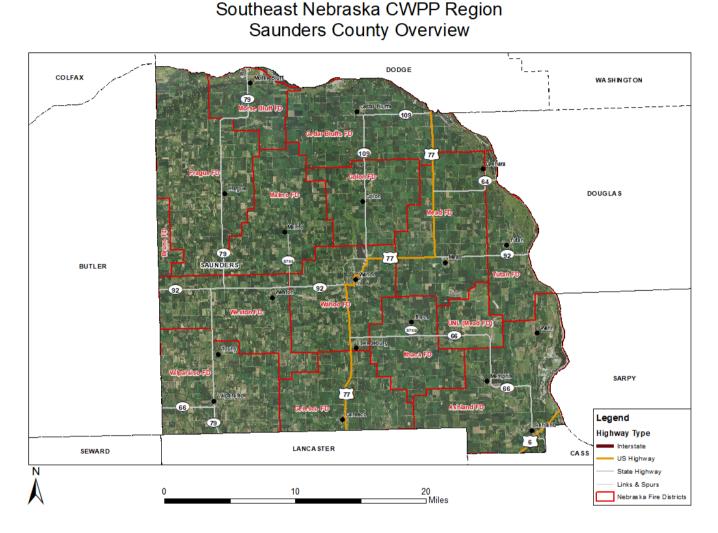
Roads and Bridges

The Gretna fire VFD noted that there are bridges on county roads in their district that will not support equipment weight. The Millard Suburban Fire District #1 identified a bridge in their district that will not support equipment weight. The Papillion fire chief said that there are several private bridges over creeks and drainageways that will not support their equipment.

Greatest Concerns

The Gretna fire chief said their greatest concerns are evacuation and containment. The Millard Suburban Fire District #1 noted that their biggest concerns are getting personnel, apparatus, and water to the area. The Papillion fire chief said that their department's primary concerns are lack of off-road resources and the water supply. The Springfield Fire Department's greatest concerns are the number of rural acreages and high valuation homes with limited access and subdivisions with no water supply.

SAUNDERS COUNTY 760 sq. miles 2017 population: 21,057



Community Profile

Saunders County lies on the north central edge of the CWPP region. It is bounded on the west by Butler County, on the south by Lancaster and Cass Counties, on the east by Cass, Sarpy, and Douglas Counties, and on the north by Dodge County. Incorporated communities include the county seat of Wahoo (pop. 4,471), Ashland (pop. 2,570), Cedar Bluffs (pop. 587), Ceresco (pop. 885), Colon (pop. 104), Ithaca (pop. 148), Leshara (pop. 114), Malmo (pop. 114), Mead (pop. 552), Memphis (pop. 114), Morse Bluff (pop. 137), Prague (pop. 304), Valparaiso (pop. 544), Weston (pop. 327), and Yutan (pop. 1,261). Wann (pop. 76), Swedeburg (no pop. data), and Touhy (no pop. data) are listed as unincorporated communities.

Besides municipal lands, public lands in Saunders County include 559 acres in six NGPC WMAs and two SRAs; 2,419 acres in four NRD properties; and 1,830 US Department of Defense acres. There are no state school lands.

The entire county lies within the upland tallgrass prairie vegetation zone. Agriculture crop fields, hayland, and grazing lands cover much of the region. The Platte River forms the north and east county boundaries. Most of the county's woodlands are located along the river and its tributaries.

Locations of special concern include population centers adjacent to wildlands, croplands, and wooded areas along the rivers and streams. The Saunders County section of the 2015 Lower Platte North NRD plan states that "Wildfire has become more of a concern recently in agricultural areas as a result of crop residue." The plan also listed wildfire as a top concern for the Village of Cedar Bluffs. The Lower Platte North NRD has concerns about the campgrounds at their Czechland Lake and Wanahoo Lake campgrounds and the bluff homes neighboring Wanahoo Lake on the west side.

The Mead VFD identified several locations in and near the Village of Mead as having multiple structures, difficult access, and many residents. These include the National Guard training facility, Joyce Circle, and the ethanol plant south of Mead. The Weston fire chief identified the village of Weston as at-risk due to multiple structures, high home density, and infrastructure. The Yutan fire department listed several developments in their district that have multiple structures, difficult access, rough terrain, one way in/out, heavy fuels, and/or lack of water within an effective distance. The Ashland VFD said that area lake communities with high home density, infrastructure or other resources at high risk, some with one way in/out are concerns.

Other locations were identified in the statewide Priority Lands analysis; a map of these areas is included in Appendix A. All of Saunders County's population centers, rural areas, and wooded waterways lie within the boundaries of the WUI as defined in the introduction to this CWPP.

Infrastructure and Protection Capabilities

Fire Districts and Emergency Management Area

Fire departments all or partly within Saunders County include Ashland, Bruno, Cedar Bluffs, Ceresco, Colon, Ithaca, Malmo, Mead, Morse Bluff, Prague, Valparaiso, Wahoo, Weston, and Yutan. The county has a full-time emergency manager.

Protection Capabilities

The Lower Platte North NRD hays a 200 yard firebreak every year at Wanahoo Lake.

Water Sources

Most communities have municipal water systems. Farms and ranches are on wells. The river and its larger tributaries are generally reliable water sources. Windmills can provide water when they are operational. There are small ponds and stock tanks on farms and ranches throughout the area. During drought conditions many ponds may not be reliable water sources.

Utilities/Phone Service

Electric service in Saunders County is provided by the Butler Public Power District. Both cellular and landline telephone services are available in the county.

Roads and Bridges

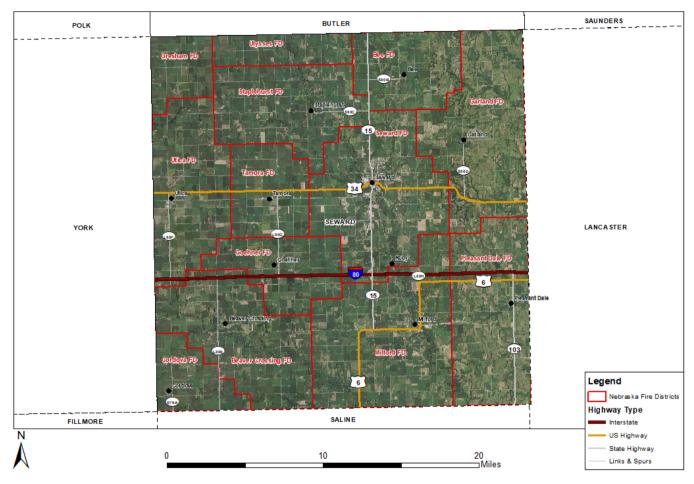
The Ashland, Mead and Yutan fire chiefs stated that there are bridges in their district that will not support equipment weight.

Greatest Concerns

The Mead fire chief said their greatest concerns are human safety and structures. The Weston VFD identified lack of personnel and equipment availability, depending on time of day, as their primary concern. The Yutan fire chief stated that their biggest concerns are protecting structures and lives. The Ashland VFD said that rapid advancement of fire due to high winds is their greatest concern.

SEWARD COUNTY 576 sq. miles 2017 population: 17,161

Southeast Nebraska CWPP Region Seward County Overview



Community Profile

Seward County is on the west edge of the CWPP region. It is bounded on the north by Butler County, on the east by Lancaster County, on the south by Saline County, and on the west by York County. Incorporated communities include the county seat of Seward (pop. 7,181), Beaver Crossing (pop. 409), Bee (pop. 187), Cordova (pop. 132), Garland (pop. 216), Goehner (pop. 155), Milford (pop. 2,080), Pleasant Dale (pop. 210), Staplehurst (pop. 233), and Utica (pop. 836). Ruby (no pop. data) and Tamora (pop. 70) are listed as unincorporated communities.

In addition to municipal lands, public lands in Seward County include 187 acres in one USFWS Waterfowl Production Area; 2,870 acres in eight NGPC WMAs and one SRA; 791 acres in three NRD properties; and 399 acres of state school lands.

The entire county lies within the tallgrass prairie vegetation zone. Agriculture crop fields, hayland, and grazing lands cover much of the region. The main stem of the Big Blue River bisects the county from north to south. The West Fork of the Big Blue River enters the southwest part of the county from York County, crosses the southwest corner of Seward County, and exits into Saline County. Most of Seward County's woodlands are located along the rivers and their tributaries.

Locations of special concern include population centers adjacent to wildlands and wooded areas along the rivers and streams. The Seward section of the 2019 Upper Big Blue NRD plan suggested and gave high priority to the following mitigation for the Village of Bee: "Participate in the Nebraska Forest Service Wildland Fire Protection Program which provides services in wildfire suppression training, equipment, pre-suppression planning, wildfire preventions, and aerial fire suppression." The plan said Village of Garland identified wildfire as a top hazard, but did not recommend specific mitigations.

The Tamora VFD noted that the Village of Tamora is a concern because multiple structures on its south side lie adjacent to 140 acres of grassland with heavy fuels and lack of water within an effective distance. A fire with a south wind would push it into town. The Crete VFD (abuts the southeast corner of the county and responds to fires in the area) said there is a lot of subdivision moving out from Lincoln. Many have only one-way in or out and have wildland conditions within 20 feet of structures. They have mapped these. Other locations were identified in the statewide Priority Lands analysis; a map of these areas is included in Appendix A. All of Seward County's population centers, rural areas, and wooded waterways lie within the boundaries of the WUI as defined in the introduction to this CWPP.

Infrastructure and Protection Capabilities

Fire Districts and Emergency Management Area

Volunteer fire departments all or partly within Seward County include Beaver Crossing, Bee, Cordova, Garland, Goehner, Gresham, Milford, Pleasant Dale, Seward, Staplehurst, Tamora, Ulysses, and Utica. The county is part of the Seward/York Emergency Management Area.

Water Sources

Larger population centers have municipal water systems. Rural areas are on private wells. The Big Blue and West Fork Big Blue Rivers and their major tributaries are reliable water sources. Ponds and stock tanks are located throughout the county. During drought conditions some ponds may not be reliable sources of water.

Utilities/Phone Service

Electric service in Seward County is provided by the Seward County Public Power. Both cellular and landline telephone services are available in the county.

Roads and Bridges

The Cordova, Crete, and Tamora fire chiefs stated that there are bridges in their districts that will not support their equipment. The Crete VFD reported bridges that will support brush rigs but not a 3,000-gallon tanker. They have mapped these, as well as closed roads and bridges and impassible or dry-weather-only roads.

Greatest Concerns

The Cordova fire chief stated that loss of life and loss of structures are their greatest concerns. The Ulysses VFD said that manpower is usually an issue for them. The Crete VFD is looking to partner with their local university to create a comprehensive GIS layer for the district. They are currently mapping potential fire paths that would allow a wildfire to travel more than 2 miles. They stated that the wildland urban interface is their biggest problem.

Action Plan

This section of the CWPP addresses risk assessment, fire risk rating, treatment of structural ignitability, prioritization, and risk reduction and it recommends a plan of action for increasing emergency preparedness. The action plan includes wildfire risk reduction strategies, recommendations for increasing emergency preparedness, fuels mitigation practices, training, education, and maintenance. The final part of the action plan outlines a monitoring and evaluation process that can be used to track progress and periodically update the plan.

Establish and Implement a Risk Assessment Procedure

The Lower Platte North NRD, Lower Platte South NRD, Nemaha NRD, Papio-Missouri NRD, Lower Big Blue NRD, and Upper Big Blue NRD Multi-Jurisdictional Hazard Mitigation Plans identify their planning areas as being 100 percent at risk of wildfire. Most of these fires can be expected to be less than 100 acres in size. The plans include general wildfire risk assessments (but do not map specific at-risk areas) and some general mitigation alternatives. None of the plans identified Firewise[®] Community/ Defensible Space as a goal.

Risk assessment is a systematic process for identifying and assessing the range of elements that could lead to undesirable outcomes for a specific situation. Quantitative risk assessment requires calculations of the two primary components of risk: the magnitude of the potential loss and the probability that the loss will occur. For the WUI, a risk assessment is a step that identifies any feature/element of the landscape and structures that could create potential harm to a homeowner or community.¹⁴

It is important to understand the meaning of risk and hazard in relation to wildfire. *Risk* is the chance or probability of occurrence of fire. *Hazard* is the exposure to risk; in a wildfire situation, those hazards can be related to either the natural or the human-made environment. Natural hazards include fuel type and amount of fuels, topography, and weather. Human-made hazards include the limited availability of water, limited access to structures, limited green space around structures, and the ignitability of structures. The capability of firefighting resources will be compromised by the severity of both natural and human-made hazards.¹⁵

An assessment includes a review of the area's fire history, fuels/vegetation rating, topographic hazard analysis, weather hazard potential, access, water availability, defensible space, and structural ignitability. The Overview section of this plan contains information about the area's fire history, climate, weather, fuels/vegetation, and topography. Individual county sections provide details on water sources and access issues. Local fire department equipment lists appear in Appendix F. Defensible space and structural ignitability are addressed in this section of the plan.

Many actions can be taken to reduce the fire potential in both existing housing developments and planned new developments. People can assess the potential of a structure located in a wildland environment to withstand an approaching wildfire without the intervention of firefighting personnel and equipment. Assessments focus on proactive, pre-fire preventative actions rather than reactive fire suppression plans. Several excellent fire hazard assessment methodologies are widely available. Below are excerpts from the National Wildland/Urban Interface Fire Protection Program's methodology publication:¹⁶

First, it is important to understand how three ignition sources (radiation, convection, and firebrands) can impact a structure located in a wildland environment and how they affect certain building components—roofs, eaves/overhangs, walls, windows, vents, and attachments. Fire potential can be reduced when building a structure or altering an existing structure by conducting mitigation measures on the structure itself and in the surrounding wildland area. The following is a five-step method for assessing the hazards of a WUI area:

<u>Step 1</u>: Select the area to be evaluated.

<u>Step 2</u>: Select the hazard components to be considered. These can include but are not limited to:

- Vegetative fuel hazards both in and beyond the immediate vicinity of the structure
- Structure density (lot size, structures per lot)
- Slope (steeper slopes are more hazardous)
- Weather (temperature, humidity, winds, drought patterns)
- Fire occurrence (increased fire probability where fires have occurred in the past)

<u>Step 3</u>: Rank the hazard components. Develop or use an existing system to define the significance of each component. The system, though subjective in nature, should be specific and consistent.

- Define a system to rank the hazard level of the components (i.e. low-medium-high or numeric)
- Evaluate and rank each individual component that is included in the assessment
- Develop an overall hazard rating system
- Calculate the overall hazard rating

<u>Step 4</u>: Compile the hazard rankings in a usable format that reveals the relationships between the individual hazards and categories of hazards. Three methods are often used to analyze the data collected:

- A geographic information system can define the hazards components and display each hazard on clear overlays, rather than on a single map, allowing analysis of various combinations of data
- A grid index system references specific points of interest on a map. The coordinates of the grid define the hazard rating of a specific property or area
- A matrix system describes the severity of each hazard for each area within the assessment

<u>Step 5</u>: Develop future actions—use the information developed to reduce fire loss potential in the WUI:

- Develop mitigation strategies to improve firefighter and public safety
- Develop fire response/evacuation plans
- Provide reference tools for planners, insurers, bankers, and local code adoption
- Develop region-wide cooperative fire protection agreements
- Perform cost/benefit analyses
- Implement or evaluate existing programs
- Strategically focus fuel reduction projects
- Distribute along with public fire safety education information to educate property owners, local and state governments and fire-service agencies

Fire Risk Rating and Ignitability

Homes in both forested and non-forested settings can be at risk from wildfires. Using a process such as the one described above, quantitative structure risk ratings can be handled under location-specific plans for incorporated communities or on an individual site basis in rural developments. With the exception of the incorporated municipalities and the residential and recreational subdivisions along rivers, most of the southeast Nebraska CWPP region is rural/agricultural with widely spaced home locations. There is an opportunity to perform structural risk and ignitability analysis and treatment activities for rural home sites at the same time fuels mitigation work is being conducted.

Prioritization

Appendix A contains maps depicting "Areas of Concern" that show the parts of each county considered to be at the highest risk from wildfire. The locations were identified by local fire officials, other stakeholders, and priority areas designated in the statewide FAP analysis. These include interface areas with neighborhoods directly adjacent to open spaces, intermix areas where homes are interspersed with natural fuels, and occluded interface areas where neighborhoods are isolated or surrounded by areas of natural fuels.¹⁷ A few sparsely

44 Southeast Nebraska Community Wildfire Protection Plan ■ August, 2020

populated areas were included because they have extremely limited access and rough terrain, and were deemed problematic by local fire departments.

The WUI focus areas within each county can be further prioritized based on data gathered during risk assessment for individual neighborhoods. The woodlands and recreational and rural residential subdivisions along the Platte, Big Blue, and Nemaha Rivers and their tributaries have high priority for hazardous woody fuels reduction. All of the rural population centers, edges of municipalities, unincorporated residential developments, and dispersed recreational developments have high priority for fuels treatment and Firewise[®] preparation. Further assessments may identify additional priority areas.

Wildfire Risk Reduction

The goal of risk reduction is to reduce the potential loss to life and property. Understanding that wildfire is inevitable can help communities prepare for wildfires. <u>Fire-Adapted Communities</u> are knowledgeable, engaged communities where actions of residents and agencies in relation to infrastructure, buildings, landscaping, and the surrounding ecosystem lessen the need for extensive protection actions. This enables the community to safely accept fire as part of the surrounding landscape. A successful fire-adapted community approach has the potential to save lives, homes, and communities, and millions of dollars in suppression costs annually.

There is a range of actions communities can undertake to become more fire-adapted. In general, the more elements that a community has addressed, the more fire-adapted the community will become. Major elements of a fire-adapted community include vegetation management, ignition-resistant homes, increasing local responders' understanding of wildfire, cooperation between jurisdictional authorities, and fuels treatments on both private and public lands to reduce hazardous fuels and create fuels buffers.

Homeowners can undertake mitigation measures that can decrease the potential destructive effects a wildfire might have on their property. Some measures are designed to modify the vegetative environment surrounding a structure to decrease potential ignition sources. Others focus on modifying a structure (or changing its location) to make the structure more resistant to ignition. To reduce the risk for the long term, actions need to be maintained over time.¹⁶

Common Practices

- Actively managing vegetation near the home by reducing density, conducting landscaping maintenance, and replacing flammable vegetation with ignition-resistant components. Greater efforts are needed within close proximity of the structure and gradually decreasing efforts beyond that.
- Maintaining structures free of needles, leaves, and other organic debris from decks, roofs, and near the base of exterior walls.
- Increasing ignition resistance of structures by actions such as using ignition-resistant roofing and covering exterior openings of structures, such as attic vents, eaves, soffits, and crawl spaces, with non-flammable wire mesh screening.
- Removing flammable materials from beneath structures and decks.
- Locating firewood, fuel tanks, and LPG tanks at a safe distance from structures.

Refer to Appendix I for an expanded list of common practices and a listing of several programs, such as "Firewise®" and "Ready Set Go," available to help homeowners and communities reduce wildfire risks.

Other Wildfire Mitigation Practices for Nebraska

Listed below are some of the wildfire-related mitigation practices recommended in hazard mitigation plans for other parts of Nebraska. Hazard mitigation planners in the Southeast Nebraska CWPP Region may want to review these when their plans are updated.

- Acquire training and equipment for local fire departments
- Hazardous fuels reduction; defensible space
- Fire prevention program; wildfire education
- Participate in the Firewise[®] program
- Wildfire hazard identification and mitigation system
- Conduct maintenance to reduce risk (tree care and public landscape maintenance programs)
- Reduce risk through land use planning (landscaping ordinances)
- Require or encourage fire-resistant construction (the use of non-combustible materials)
- Incorporate wildfire mitigation in comprehensive planning
- Develop a wildland-urban interface code
- Expand water storage capacity/emergency water supplies/dry hydrants
- Rural water district and system upgrades; well and water system improvements

Although funding limitations affect any jurisdiction's ability to implement some of these practices, identifying them as critical needs helps prioritize them for funding assistance opportunities such as the NFS fire equipment program described earlier in this plan.

Recommendations for Increasing Emergency Preparedness

Communication

Regularly review local communications plans, revising as needed. Many jurisdictions in Nebraska have identified communications as a major issue when working under a mutual aid scenario. Various responders have different communications hardware, and often these are incompatible with one another. This is more than just a nuisance. Communication is vital to responder safety and to coordinating an effective response to wildfire. After some major communications mishaps during the large wildfires of 2012 many local and state emergency managers worked to resolve the issue by updating protocol and equipment. Having and using a comprehensive communications plan is integral to maintaining smooth operations.

Coordination

Coordination between responders is crucial in any emergency response situation. Local emergency managers need to be able to tie in their responses with neighboring and outside assisting jurisdictions. This framework is already in place and used by local emergency managers. One of the gaps common to many LEOPs is the lack of wildfire-specific information in those documents. In many, fire is lumped in with hazardous materials. The information contained in this CWPP is intended to augment existing information and support these LEOPs and the local Multi-Jurisdictional Hazard Plans.

Aerial Support

It is critical to maintain the Single Engine Air Tanker program authorized through the Wildfire Control Act of 2013. Without this quick-response capacity, the danger of a small fire in difficult terrain growing into a large wildfire escalates rapidly.

Maps and Data

Some county roads and bridges have weight and/or width limitations that may inhibit use by emergency vehicles. If bridges were removed or are in poor condition, detours are needed. Planners can work with counties and fire departments to identify and map all roads and bridges, specifically identifying those with weight or width limits. Distributing this to fire departments and other emergency responders would facilitate route planning. This information could also be used to help prioritize hazardous woody fuel treatment areas.

Incident Command staging areas have been identified as an issue in some parts of Nebraska. Planners may be able to help with this by pre-identifying potential staging locations near areas of wildfire concern such as recreation areas and rural subdivisions. Staging areas must be far enough away from a fire to reduce congestion

46 Southeast Nebraska Community Wildfire Protection Plan ■ August, 2020

and confusion for incident managers, yet close enough to efficiently provide resources. When a resource is needed, it is deployed from the staging area, with a controlled entry into the hazard zone. Staging areas need to be of sufficient size to accommodate multiple fire crews, engines, tankers, support vehicles, and equipment storage. Sites should have good access, water and power availability, and be able to accommodate communications needs. The information gathered for potential staging areas in the most at-risk locations can be provided to emergency managers, fire chiefs, and others to help them decide where to establish the staging area for a particular incident.

Equipment: Non-fire equipment has proven useful in many wildfire situations. Counties may want to consider adding an inventory of non-fire department resources (such as county road graders) to a centralized document.

Municipal water hydrants could be mapped and made available to emergency responders. Other map data that would be useful, especially in a format that could be easily accessed by hand-held devices, include types and locations of pipelines and pumping stations; power substations; power lines, towers and antennas for air resources to avoid; flammable material storage areas; and overhead water refill access points. GPS locations of stock tanks and other water sources on public lands could be provided to mutual aid responders.

<u>Other</u>: Counties can use technology to provide early detection systems and real-time fire weather information by retrofitting units and establishing new ones to complete the existing network

Increase Fire Response Reporting for Increased Equipment Availability

Since reporting is voluntary, not all fire districts report their wildfire responses to the NFS. Because of this, there is limited information available about the locations and sizes of historic wildfires within the CWPP counties. Increased reporting would provide data to geographically focus grant assistance on those areas most prone to wildfire. The NFS has a database already in place that could easily be used to help with this. Planners and fire departments are urged to work together to gather and report wildfire data to assist fuels mitigation efforts and increase funding opportunities for fire equipment.

Comprehensive fire reporting helps volunteer fire districts demonstrate a need for fire equipment such as that provided by the FEPP, Fire Fighter Property/State Fire Assistance, and Volunteer Firefighter Assistance programs described earlier in this document. There is a risk that incomplete reporting could imply that there is no pressing need for this type of equipment. This could potentially put the status of the program in jeopardy. As an incentive for participation, fire departments that report their responses are eligible to apply for this equipment.

Community Preparedness

Prepared communities reduce hazards, protect homes, and increase firefighter safety. Work with homeowners in WUI areas to establish and expand Firewise[®] Communities, Fire-Adapted Communities, and "Ready, Set, Go!" programs across the region. In a wildfire situation, responders often must quickly decide which homes have the best chance of being saved so they can focus their efforts on them. Some Nebraska fire departments have developed "triage" documents to help firefighters quickly assess these homes and neighborhoods. Preparation by property owners prior to a wildfire can contribute to firefighter safety and help them protect structures (see Appendix I).

Work with counties and municipalities to evaluate one-way-in/one-way-out subdivisions for potential addition of alternate ingress/egress routes. Estimate costs and identify potential grants or other financial assistance to address these issues. County zoning plans can be strengthened to include provisions to limit new construction in areas that are at high risk from wildfire, such as bluffs along rivers. Counties may want to consider both the monetary costs to taxpayers and the danger to fire department personnel responding to wildfires in these areas. At the very least, setbacks from the canyon rims, adequate emergency access, and specific Firewise[®] practices should be considered for implementation in the areas at highest risk.

Training and Education

Firefighter Training

The NFS encourages all volunteer fire departments to participate fully in wildland training opportunities provided through the NFS, the State Fire Marshal's Office, and NEMA. Refer to the training overview earlier in this document. Although not all volunteer fire departments have mandatory fitness requirements, local departments can be encouraged to establish and participate in them, both for safety reasons and to lower insurance costs.

Educational Opportunities for Property Owners and the Public

The Firewise[®] and "Ready Set Go!" programs offer excellent guidelines for reducing the loss from wildfire for both in-town and rural structures. The NFS "Living with Fire" publications, for both prairie and woodland areas, are also valuable educational tools for property owners. Fire extinguisher inspections and operation training could be offered as part of Firewise[®] events that participating communities hold annually. Involving local communities in these voluntary programs increases public awareness regarding structure risk mitigation. See Appendix I.

When issuing building permits, county and municipal offices can distribute literature that includes recommended or required setbacks from canyon rims, lists of fire-resistant building materials, and fire-savvy landscaping suggestions. Service groups such as Rotary and Lions, and youth groups such as FFA, also may present opportunities for getting out wildfire planning information.

Fuels Mitigation Strategies

There are several approaches to reducing wildfire hazard through fuels management. In addition to active participation by property owners in the structural protection programs described above, practices such as prescribed grazing, prescribed fire, and mechanical fuels reduction can work together to provide protection over large areas containing a diversity of terrain and vegetative cover.

Prescribed Grazing

Grazing keeps fine fuels such as grasses in check. But overgrazed pastures are problematic for range and livestock health, as well as for wildlife. Landowners can work with range and wildlife management professionals to develop grazing plans that will benefit livestock while protecting grasslands and wildlife and managing fine fuels to reduce wildfire hazard.

The University of Nebraska's Institute of Agriculture and Natural Resources and the Natural Resources Conservation Service have specialists available to help landowners develop grazing systems that will address these concerns.

Prescribed Fire

Several federal and state agencies, prescribed burn associations, and some individual landowners use prescribed fire as a land management tool on federal, state and private lands. On grasslands, prescribed fire can be extremely efficient for keeping eastern redcedar encroachment in check. In forested settings, prescribed fire is more effective and safer when used to maintain woodlands after dense areas have been mechanically thinned. When tree densities are reduced prior to burning, it is easier to keep the fire on the ground, where it cleans up downed woody fuels without killing live trees. Crown fires are difficult to control, and they kill healthy trees.

Mechanical Fuels Reduction in High-Risk Wooded Settings

High-risk forested settings within the CWPP boundary are found mostly in cedar-encroached riparian bottoms, wooded recreation areas, and wooded and shrubby areas surrounding population centers. Mechanical thinning will decrease tree density to healthy levels and reduce eastern redcedar encroachment in deciduous forests. Wooded recreational and residential areas add the hazards of seasonal congestion, sometimes-limited or difficult access, and structures adjacent to highly-flammable vegetation.

48 Southeast Nebraska Community Wildfire Protection Plan ■ August, 2020

Slash (unusable limbs and tree tops left after thinning) can be chipped, mulched, or piled. Slash piles can present a fire hazard. Disposing of them by either burning during appropriate winter conditions or chipping on-site are acceptable means to mitigate this threat. Chips can help reduce soil erosion in disturbed areas. The chips should be spread, not piled, to allow vegetation to become established in these areas. Piles of chips not only prevent or delay revegetation, they also can be sources of spontaneous combustion.

The cost of mechanical fuels reduction depends on access, terrain, and tree density. Utilization of wood products generated by these treatments has the potential to offset the costs of doing the work. However, presently there is little local commercial market for this material. Researchers are currently working with the NFS to expand markets for wood products.

The NFS administers several federal and state grants that provide cost share to landowners to defray the cost of fuels reduction. Information about these programs can be found online at https://nfs.unl.edu/fuels-assistance. Landowners in counties that have a CWPP in place are eligible for these cost share programs.

Fuels Reduction in High-Risk Non-Forested Settings

Fuels management works best when it is conducted on a landscape basis. In addition to reducing woody fuels in forested areas, it is also important to manage the grass component on both forested areas and grasslands. Wellplanned grazing can significantly reduce fire risk. Fuels treatments are only as effective as their weakest link. Unmanaged "islands" within managed areas pose a significant risk to the managed lands. Cost-share programs can encourage landowners to manage their forested and non-forested lands.

Much of the fuels reduction activity outside forested areas will involve creating defensible space around rural homes and other structures. The same Firewise[®] guidelines that apply in forested settings also apply in non-forested settings.

Maintenance

Reducing hazardous fuels is not a one-time event. Areas that have been treated by any method to reduce fuels must be maintained on a regular basis because the vegetation continues to grow. NFS fuels treatment agreements include a requirement that the work be maintained for a minimum of ten years after the project is completed. Treatment, particularly mechanical treatment, can be costly, so continued maintenance (keeping regrowth in check) not only prolongs the period of hazard protection, it also protects the monetary investment made by landowners and the cost-share program.

Monitoring and Evaluation

The objective of fuels mitigation treatments in forested settings is to reduce the stand density to levels which will remain effective for 20 to 30 years. The NFS maintains a database that quantifies the time and level of treatment performed under NFS agreements on forested properties statewide. This helps resource managers to evaluate when and where resources for future fuel treatments should be directed.

The extreme fire behavior in Nebraska during 2012 tested many of the fuels reduction treatments that were previously implemented. Wildfires provided an opportunity to observe the effectiveness of various types and intensities of treatments. Lessons learned from the 2012 fire season strengthened resource managers' ability to plan suitable fuels mitigation treatments for Nebraska's landscapes.

Schedule

The maintenance for this plan will be directed by the county boards in the CWPP region and coordinated with local fire officials and resource managers. Counties or their representatives will review the plan on an annual basis to evaluate progress, re-evaluate priorities for action items, and recommend updates as needed.

Review of the strategy recommendations will be necessary as various projects or tasks are accomplished and the at-risk areas decline in hazard rating. Review will also be needed as infrastructure needs change or are met and the review should include representation of stakeholders who participated in the development of this plan.

A complete update of the plan every five years is recommended because infrastructure needs, population, and land use can change, fuels reduction projects may be completed, emergency services in outlying areas may expand, data are updated, and areas of extreme wildfire hazard expand or shrink.

Monitoring

Continued public involvement is needed to accomplish many of these recommendations. It is important that the process allows for continued collaboration with stakeholders on how best to meet their needs, while at the same time achieving the objectives of this plan. Counties and fire departments can formally or informally monitor progress and coordinate with agency stakeholders who monitor their efforts according to their internal protocol, documenting accomplishments and redesigning strategies as needed.

Evaluation

Annual assessment of the identified tasks is very important to determine whether or not progress is being made. Units of measure to consider when updating the plan in the future for the purpose of reporting accomplishments include:

- 1. Number of projects or activities accomplished which aid fire agency/emergency service response time
- 2. Number of transportation issues resolved that improve road systems for access, ingress/egress
- 3. Number of water sources added or upgraded to improve firefighting response
- 4. Number of pieces/types of equipment obtained
- 5. Number of firefighters and fire departments receiving training courses; course hours completed
- 6. Number of properties/acres treated for fuels reduction and type(s) of treatment used
- 7. Number of new or retrofitted ignition-resistant structures
- Number of events with prevention message delivery, number of prevention courses attended/ conducted, number of news releases or prevention campaigns conducted, and number of prevention team meetings held
- 9. Number of partners/agencies/groups involved
- 10. Number of people contacted (meetings, courses, etc.) and number of educational items distributed (brochures, etc.)

Each participating agency/organization can assess their activities and projects using the units of measure listed above to determine progress. This plan does not function as a means of bypassing the individual processes and regulations of the participating agencies. Each project must adhere to any pertinent local, state, and federal rules. The CWPP is a coordinating document for activities related to wildfire education and outreach, information development, fire protection, and fuels treatment.

Five-Year Action Plan

The Action Plan proposed on the following page is intended to assist planners implement, evaluate, and keep the CWPP up to date. It lists the objectives developed by the planning team and the associated tasks needed to achieve each objective, suggests who might perform the tasks and when, provides benchmarks for evaluation, and identifies opportunities and limitations. When the CWPP is updated at the end of five years, a new action plan can be developed to accommodate new or expanded objectives for the ensuing five-years.

				ska CWPP 2020-2025	
Objective	Task(s)	Who	When	Benchmark(s)	Opportunities/Limits
Risk Assessment (RA)	Identify/analyze elements	Local officials with NFS	Done	Checklist/Report	n/a
Structural Risk & Ignitability Analysis (SRIA)	Individual or neighborhood analysis for rural areas	Contractors, fire depts., others.	Ongoing	Checklist/Report	Opportunity to do this during fuel reduction projects or other site visits. Limits: funding and staff availability.
Prioritization of Areas of Concern	Assess/prioritize AoCs based on vulnerability	Local officials & fire departments	2020-2022	Maps Checklist Report	Opportunity to further prioritize based on RA & SRIA data
Risk Reduction (RR)	Identify practices	Local officials with NFS	Done	Checklist/Report	n/a
	Vegetation Management	Homeowners & landowners; local officials (for public property)	Ongoing	# Acres or Properties Treated	Agency cost share programs available
	Ignition-Resistant buildings	Homeowners, planning officials	Ongoing	# New buildings to code; # bldgs. retrofitted	Opportunity for new construction; retrofits can be costly
	Jurisdictional Cooperation	Local, state, federal officials	Ongoing	# of Mutual Aid Agreements, MOUs, etc.	Explore MOUs with non-traditional partners, NGOs, etc.
Increase Communications Effectiveness	Review Local Communications Plans	Local and state officials	Annually	Document changes/updates	n/a
Increase Data Availability	Map county roads/bridges with weight or width limits; other data	Local officials, contractors?	2020-2025	Completed maps by jurisdiction	May be able to piggy back data collection with other tasks
	Realtime fire weather information	State, Local	Ongoing	# of units	Retrofit units and establish new to complete network
	Provide early detection systems using technology	State, Local	Ongoing	# of units	May retrofit some units and establish new units
Increase Available VFD Equipment	Increase fire response reporting	Fire chiefs	Ongoing	# of Departments reporting	Opportunity for VFDs to acquire additional equipment
Increase Community Preparedness	Implement homeowner and community programs	Local officials, homeowner groups	Ongoing	# of programs established or expanded	NFS has staff available to help communities with this
	Evaluate subdivision in/out access	Local officials, VFDs, developers	2020-2022	Report/cost estimates	Explore grant funding to address costs
	Review County Zoning Plans for treatment of high fire risk areas	Local planning staffs	2020-2022	Recommendations to county officials	Consider canyon setbacks, access, building materials
Increase Response Effectiveness	Participate in firefighter training	VFDs	Ongoing	# of departments and firefighters receiving training	Many training options available through NFS & NEMA
Increase Public Awareness	News releases; Hold workshops, information sessions, etc.	Local officials, planners, VFDs	Ongoing	# of people reached	NFS has info & materials, can help with planning
	Provide literature to homeowners, developers, others	Local officials, planners, VFDs	Ongoing	# of people reached	NFS has brochures & handouts for general use

Endnotes

1 Korth, R. Fire burns land, house near Branched Oak Lake. Lincoln Journal Star. March 9, 2014. <u>https://journalstar.com/news/local/crime-and-courts/fire-burns-land-house-near-branched-oak-lake/article_d7a3401e-bea4-5077-8bc7-a96f1bf6e1ae.html</u> Accessed 10/15/2019.

2 Up in smoke. Seward County Independent. March 17, 2015. <u>https://www.sewardindependent.com/up-in-smoke/article_f8c7c0ce-cce8-11e4-b82f-afa15ac23fce.html</u>. Accessed 10/15/2019.

3 Nebraska Emergency Management Agency. Nebraska State and Local Plans. https://nema.nebraska.gov/preparedness/nebraska-state-local-plans. Accessed 10/4/2018.

4 Nebraska Emergency Management Agency. State of Nebraska Hazard Mitigation Plan. https://nema.nebraska.gov/sites/nema.nebraska.gov/files/doc/hazmitplan.pdf. Accessed 10/4/2018.

5 Temperature and precipitation data: University of Nebraska High Plains Regional Climate Center. <u>https://hprcc.unl.edu/datasets.php?set=CountyData</u>. Accessed on October 10, 2019.

6 Wind data: Iowa Environmental Mesonet. Station data and metadata for selected Nebraska stations. 1970-2019. <u>https://mesonet.agron.iastate.edu/sites/windrose.phtml?network=NE_ASOS&station=OGA</u>. Accessed October 10, 2019. Iowa State University. Accessed 9/13/2019.

7 Vegetation data: University of Nebraska, School of Natural Resources, 1993. <u>http://snr.unl.edu/data/geographygis/land.aspx</u>. Accessed April 13, 2020.

8 USDI US Geological Survey. 2011. NLCD 2011 Land Cover. <u>https://www.mrlc.gov/data/statistics/national-land-cover-database-</u> 2011-nlcd2011-statistics

9 Estimate provided by Cort Dewing, Nebraska Board of Educational Lands and Funds, 5/11/2018.

10 Visitation numbers provided by the Nebraska Game and Parks Commission, 3/9/2020.

11 Fire regimes of the conterminous United States. US Forest Service Fire regime information on 256 vegetation communities. This information is taken from the <u>LANDFIRE Rapid Assessment Vegetation Models</u> [3], which were developed by local experts using available literature, local data, and/or expert opinion. This table summarizes fire regime characteristics for each plant community listed. USDA Forest Service Fire Effects Information System,

https://www.fs.fed.us/database/feis/fire_regime_table/fire_regime_table.html and https://www.feis-crs.org/feis/ accessed 11/5/2019.

12 Guyette, R.P., M.C. Stambaugh, and J.M. Marschall. 2011. A quantitative analysis of fire history at national parks in the Great Plains. A report prepared for the Great Plains Cooperative Ecosystem Studies Unit and National Park Service. 78 pp.

13 Nebraska Forest Service. Fire reports database. Accessed 3/2/2020.

14 Wildland Urban Interface Wildfire Mitigation Desk Reference Guide. (August, 2014). Retrieved from http://www.nwcg.gov/pms/pubs/pms051.pdf December 3, 2018.

15 Baker County Community Wildfire Protection Plan. Oregon. February 15, 2006.

16 National Wildland/Urban Interface Fire Protection Program. *Wildland/Urban Interface Fire Hazard Assessment Methodology*. Retrieved from <u>http://www.emnrd.state.nm.us/SFD/FireMgt/docs/wham.pdf</u> April 2, 2020.

17 International Fire Chiefs Association. *Community Wildfire Protection Plan: A Fire Service Leader's Guide*. Definitions retrieved from <u>https://www.iafc.org/topics-and-tools/resources/resource/community-wildfire-protection-plan-leaders-guide</u> December 3, 2018.

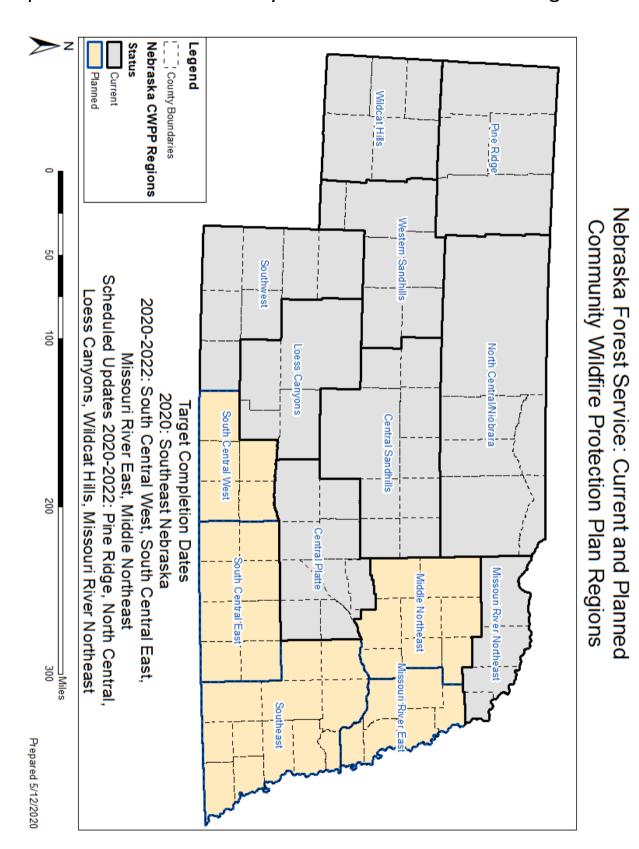
List of Appendices

Appendix A: Maps
1. Nebraska CWPP Regions55
2. Southeast Nebraska CWPP Land Cover56
3. Nebraska Local Mitigation Planning Areas57
4. Areas of Concern
Appendix B: Nebraska Natural Legacy Project: Biologically Unique Landscapes (map/link)
Appendix C: Wind Rosettes71
Appendix D: Emergency Multi-Jurisdictional Hazard Mitigation Plans (links)
Appendix E: Statewide List of Mutual Aid Associations76
Appendix F: Fire Department Equipment and Contact Information
Appendix G: Fire Department Survey and Distribution List
Appendix H: Public Engagement
Appendix I: WUI Mitigation Programs and Structural Ignitability Reduction Practices
Appendix J: Yellow Book: Emergency Assistance for Wildfire Control (link)147

Appendix A

Maps

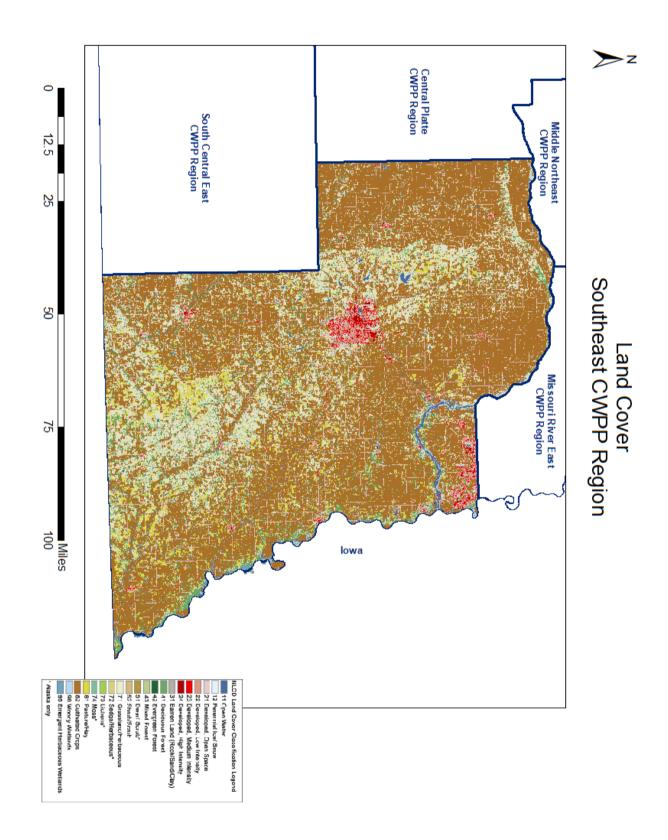
- 1. Nebraska CWPP Regions
- 2. Southeast Nebraska CWPP Region Land Cover
- 3. Nebraska Local Mitigation Planning Areas
- 4. Southeast Nebraska CWPP Areas of Concern
 - a. Butler County
 - b. Cass County
 - c. Gage County
 - d. Johnson County
 - e. Lancaster County
 - f. Nemaha County
 - g. Otoe County
 - h. Pawnee County
 - i. Richardson County
 - j. Sarpy County
 - k. Saunders County
 - I. Seward County

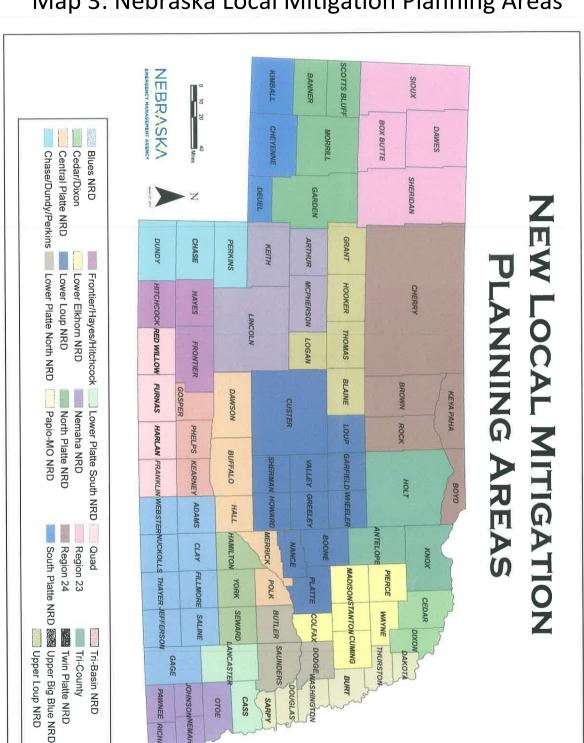


Map 1: Nebraska Community Wildfire Protection Plan Regions

Southeast Nebraska Community Wildfire Protection Plan

Map 2: Southeast Nebraska CWPP Region Land Cover





FILLMORE

SALINE

POLK

BUTLER

SAUNDERS

DOUGLAS SARPY CASS

YORK

SEWARD

ANCASTE

OTOE

THAYER

JEFFERSOI

NEE

RICHARDSON

GAGE

Twin Platte NRD

Tri-County

Upper Loup NRD

Tri-Basin NRD

Map 3: Nebraska Local Mitigation Planning Areas

Southeast Nebraska Community Wildfire Protection Plan

KNOX

CEDAR

DIXON

DAKOT

MADISON STANTON CUMING

BURT

THE

COLFAX

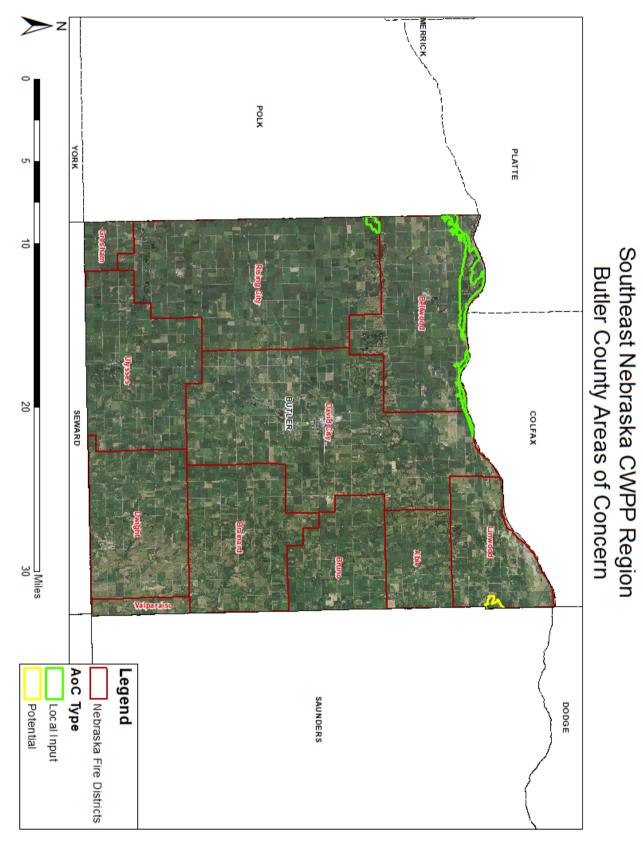
DODGEWASHINGTON

PIERCE

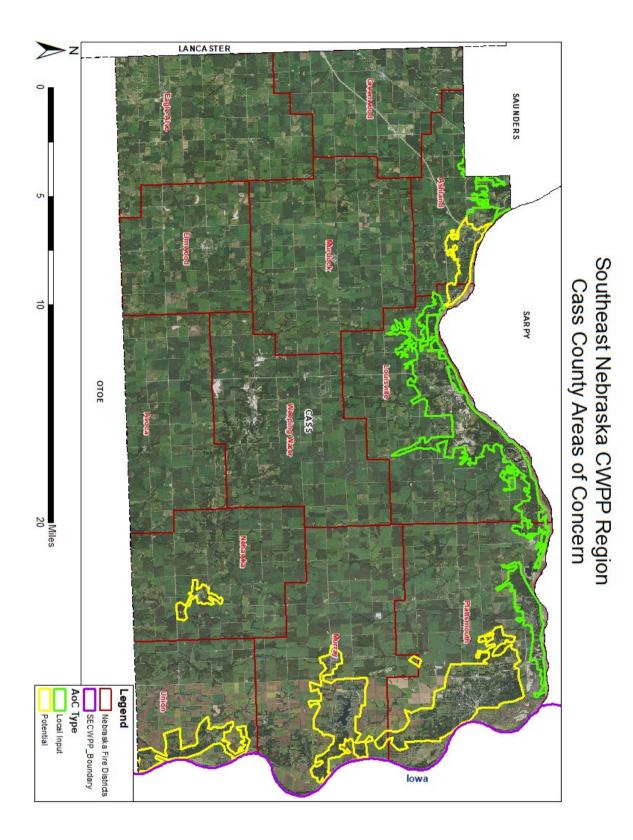
WAYNE

THURSTON

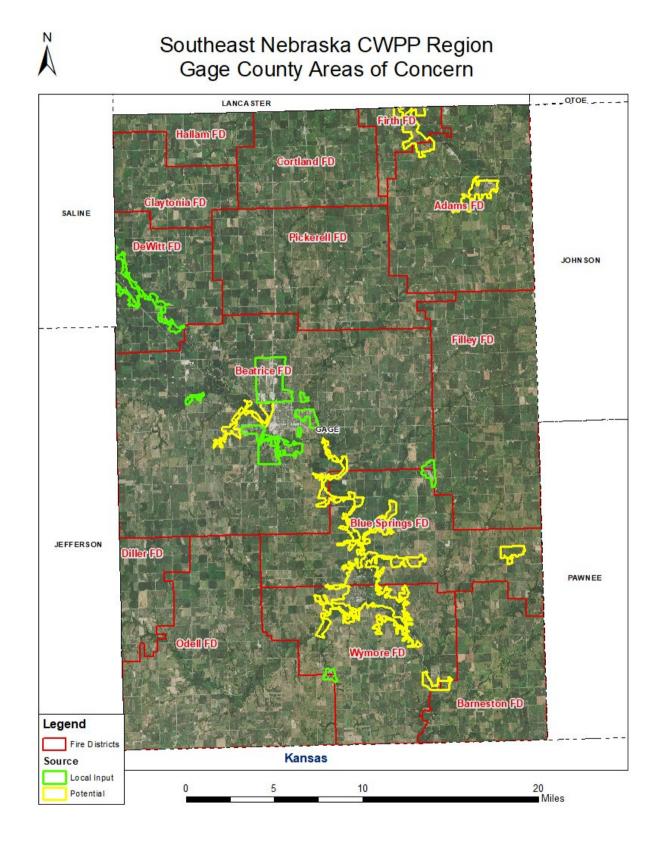
Map 4a: Butler County Areas of Concern



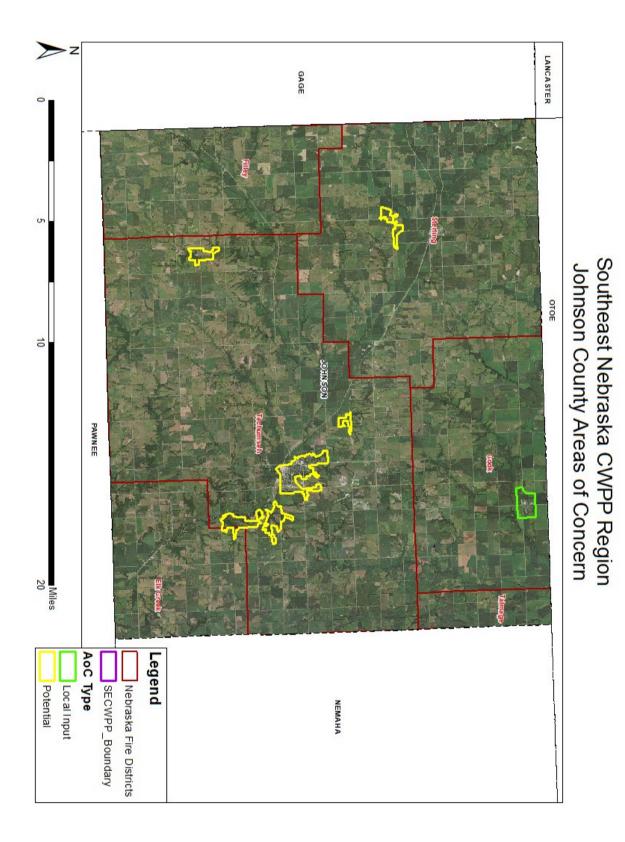
Map 4b: Cass County Areas of Concern



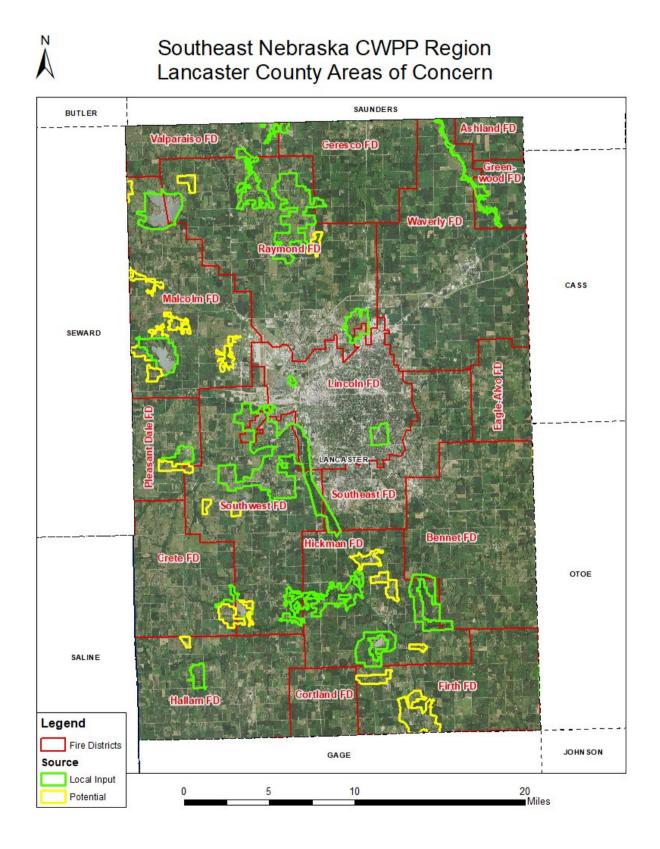
Map 4c: Gage County Areas of Concern



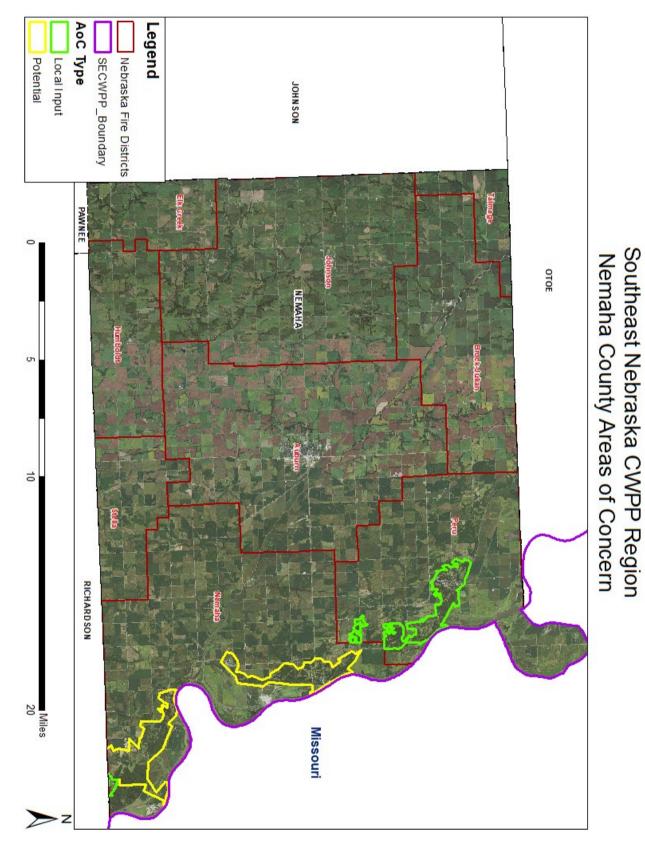
Map 4d: Johnson County Areas of Concern



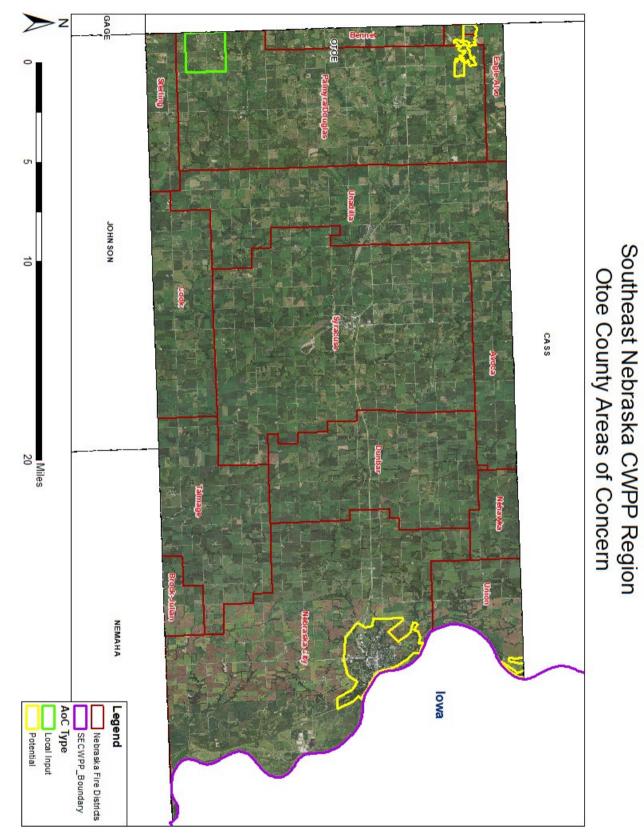
Map 4e: Lancaster County Areas of Concern



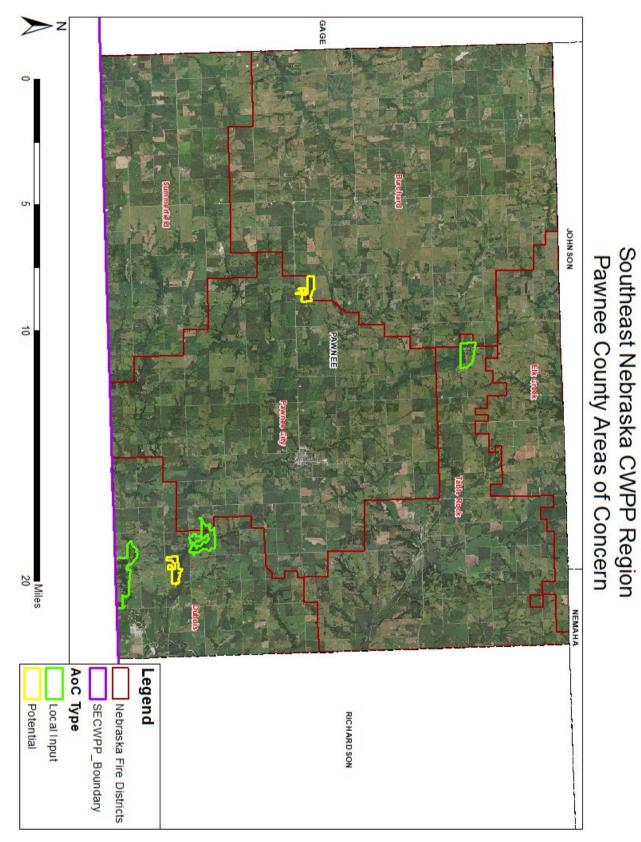
Map 4f: Nemaha County Areas of Concern





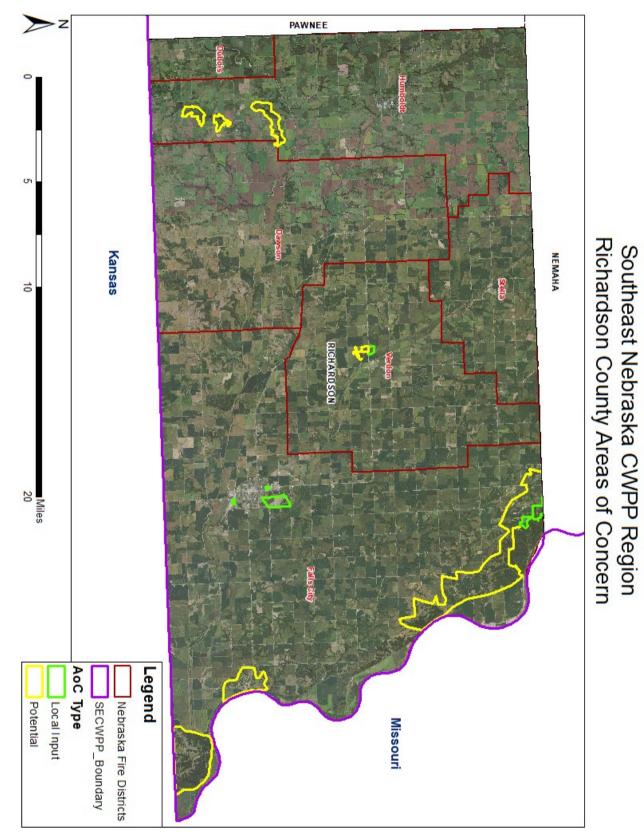


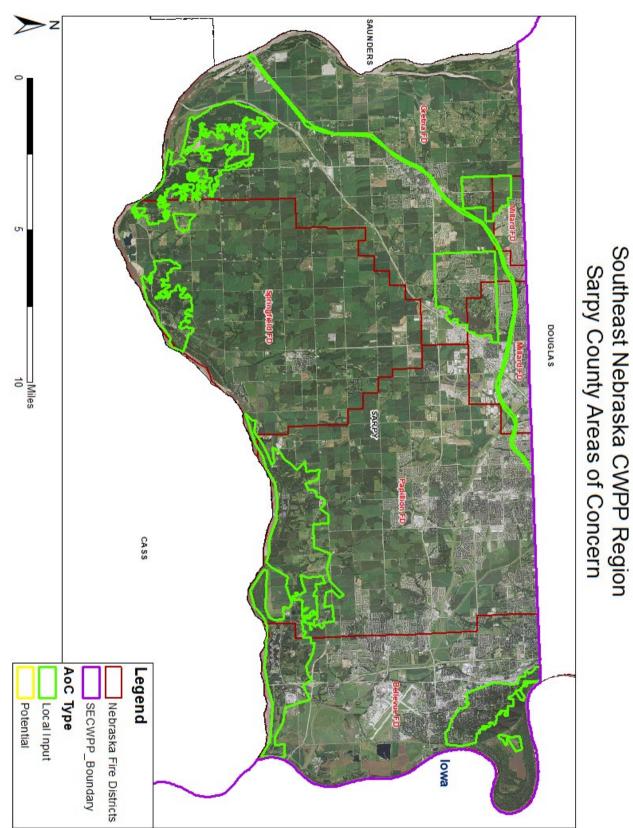
Map 4h: Pawnee County Areas of Concern



Southeast Nebraska Community Wildfire Protection Plan ■ August, 2020 65

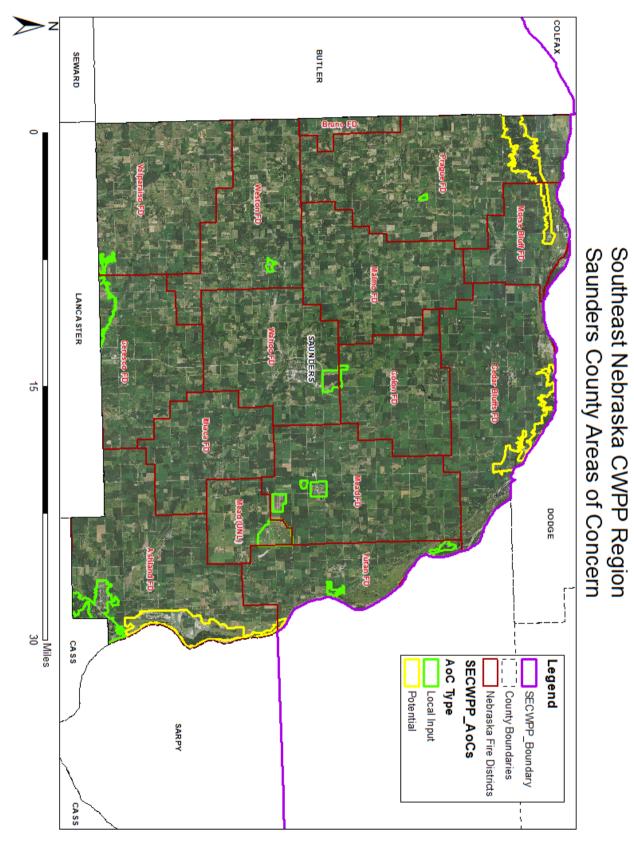




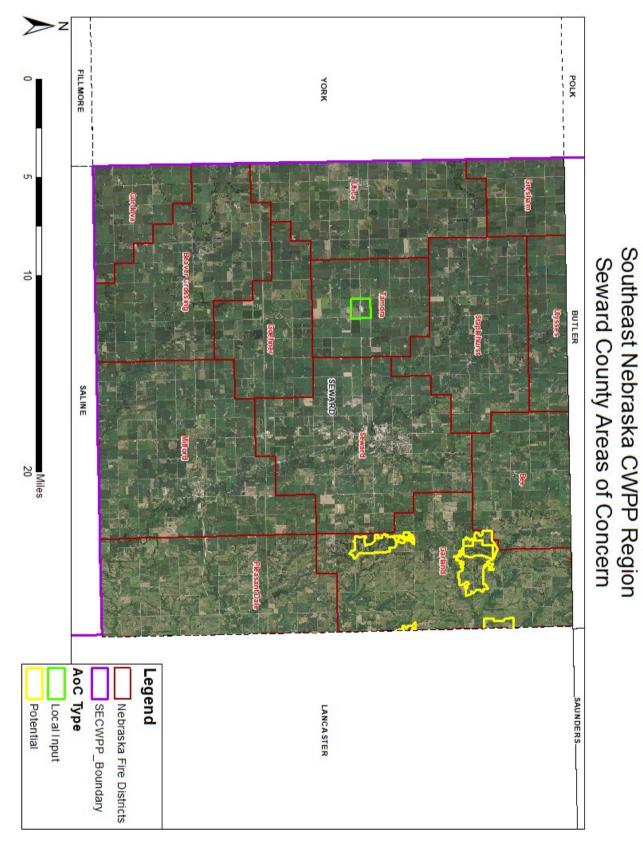


Map 4j: Sarpy County Areas of Concern

Map 4k: Saunders County Areas of Concern



Map 4I: Seward County Areas of Concern



Appendix B

Map of Biologically Unique Landscapes in Nebraska Nebraska Natural Legacy Project

The full document is available at:

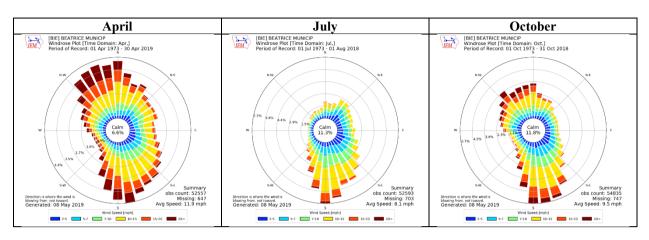
http://outdoornebraska.gov/wp-content/uploads/2015/09/NebraskaNaturalLegacyProject2ndEdition.pdf



Appendix C

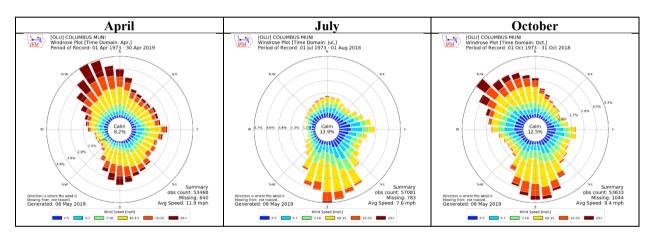
Wind Roses For Selected Cities in or near the Southeast Nebraska CWPP Region

- a. Beatrice
- b. Columbus
- c. Falls City
- d. Fremont
- e. Lincoln
- f. Nebraska City
- g. Plattsmouth
- h.York

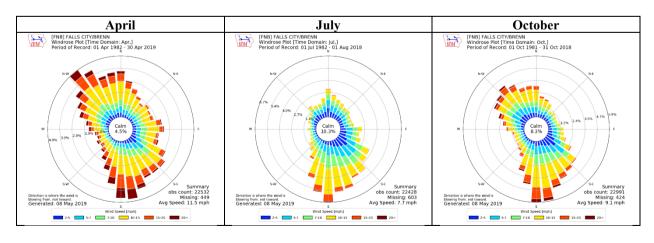


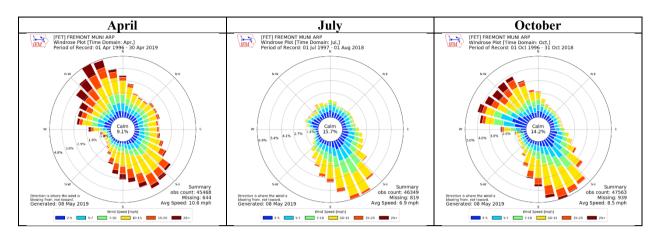
Beatrice, Nebraska Wind Direction and Speed 1973-2018

Columbus, Nebraska Wind Direction and Speed 1973-2018



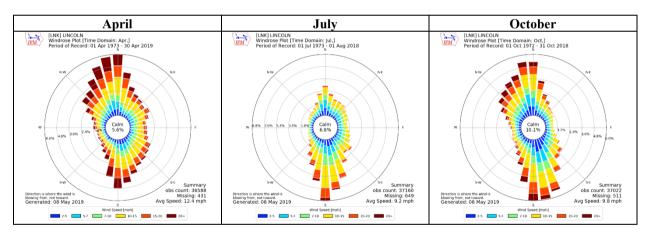
Falls City, Nebraska Wind Direction and Speed 1982-2018





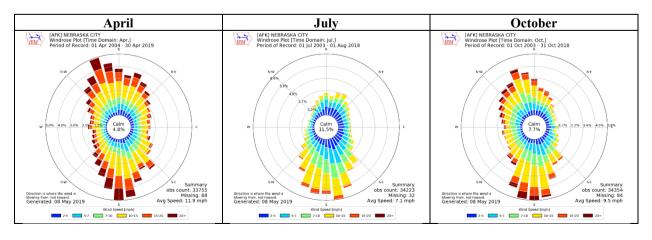
Fremont, Nebraska Wind Direction and Speed 1996-2018

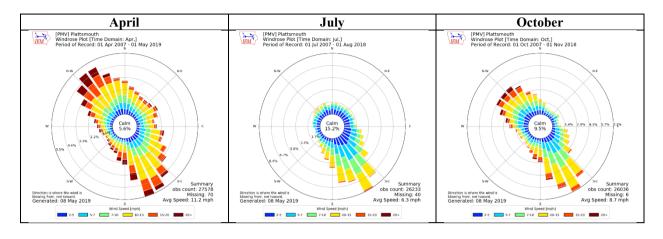
Lincoln, Nebraska Wind Direction and Speed 1973-2018



Nebraska City, Nebraska

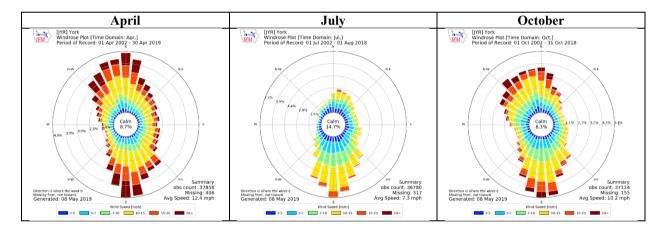






Plattsmouth, Nebraska Wind Direction and Speed 2007-2018

York, Nebraska Wind Direction and Speed 2002-2018



Appendix D

The Multi-Jurisdictional Hazard Mitigation Plans covering the Southeast Nebraska CWPP counties can be viewed at the following online locations:

- a. Lower Platte North NRD (Includes Butler and Saunders Counties) https://lpnnrd.org/wp-content/uploads/2018/07/Hazard-Mitigation-Plan.pdf
- b. Lower Platte South NRD (Includes Cass and Lancaster Counties) https://lincoln.ne.gov/city/ltu/watershed/docs/hazard-mitigation/pdf/hazard-mitigation-plan.pdf
- **C. Nemaha NRD** (Includes Johnson, Nemaha, Otoe, Pawnee, and Richardson Counties) <u>https://jeo.com/sites/default/files/inline-files/NNRD_FinalDraft2015_0605.pdf</u>
- d. Papio-Missouri NRD

https://www.papionrd.org/wp-content/uploads/2016/10/1_PapioNRD-2016-HMP-Regional-Plan.pdf Sarpy County Appendix: https://www.papionrd.org/wp-content/uploads/2016/10/6_Sarpy-County-Appendix.pdf

e. Lower Big Blue NRD (Includes Gage County)

https://jeo.com/lbbnrdandlbnrdhmp Note: The city of Beatrice, in Gage County, has its own MJHMP: https://jeo.com/sites/default/files/inlinefiles/Beatrice%20Hazard%20Mitigation%20Plan_Approved%20June%202019.pdf

f. Upper Big Blue NRD (Includes Seward County) <u>https://jeo.com/upper-big-blue-hazard-mitigation-plan</u> Seward County participant sections: <u>https://jeo.com/sites/default/files/inline-files/3_Seward%20County%20Appendix.pdf</u>

Appendix E

Nebraska Mutual Aid Districts

Nebraska Mutual Aid Associations Updated 1/11/2019

3 & 33 MA

Adams, Barneston, Beatrice, Beatrice RFD, Blue Springs, Clatonia, Cortland, Dewitt, Diller, Fairbury RFD, Filley, Jansen, Odell, Pickrell, Plymouth, Swanton, Wymore

40 - 12 MA

Bloomfield, Brunswick, Creighton, Crofton, Magnet, Neligh, Niobrara, Orchard, Osmond, Page, Pierce, Plainview, Santee, Verdigre, Wausa

Big 8 MA

Bellwood, Columbus, David City, Duncan, Osceola, Rising City, Shelby, Stromsburg

Big 9 MA

Belden, Carroll, Coleridge, Concord, Crofton, Dixon, Fordyce, Hartington, Laurel, Magnet, Newcastle, Randolph, Wynot, Wausa

Boyd/Holt Counties MA

Atkinson, Bartlett, Bristow, Butte, Chambers, Ewing, Lynch, Naper, O'Neill, Page, Spencer, Stuart

Buffalo County MA

Amherst, Elm Creek, Gibbon, Kearney, Miller, Pleasanton, Ravenna, Shelton, Buffalo Co. Sheriff's Dept., Kearney Police Dept., Buffalo County EM, Good Samaritan Hospital EMS

Burt County MA

Craig, Decatur, Lyons, Oakland, Tekamah

Butler Co. MA

Abie, Bellwood, Brainerd, Bruno, David City, Dwight, Linwood, Rising City, Ulysses

Cass Co. MA

Alvo, Ashland, Avoca, Cedar Creek, Eagle, Elmwood, Greenwood, Louisville, Murdock, Murray, Nehawka, Plattsmouth, Union, Weeping Water

Central Nebraska MA

Ansley, Eddyville, Mason City, Miller, Oconto, Sumner

Central Nebraska Volunteer Fire Association MA

Alma, Amherst, Arapahoe, Axtell, Bertrand, Elm Creek, Franklin, Funk, Gibbon, Hildreth, Holdrege, Kearney, Loomis, Miller, Minden, Naponee, Orleans, Overton, Oxford, Red Cloud, Republican City, Stamford, Upland, Wilcox

Central Panhandle MA

Alliance, Banner Co., Bayard, Bridgeport, Broadwater, Dalton, Gurley, Heart of the Hills, Lisco/Garden Co., Oshkosh/Garden Co., Rackett, USFWS NP Refuge

Cherry County MA

Ainsworth, Barley RFD, Cody, Colome SD, Kilgore, Merriman, Mid-Cherry RFD, Mission SD, Mullen, St. Francis SD, Thedford, US Fish and Wildlife, US Forest Service, Valentine, White River SD, Wood Lake

Colfax County MA

Clarkson, Howells, Leigh, Schuyler

Cuming County MA

Bancroft, Beemer, Pilger, West Point, Wisner

Custer County MA

Anselmo, Ansley, Arnold, Broken Bow, Callaway, Comstock, Mason City, Merna, Oconto, Sargent

Dodge County MA

Dodge, Fremont, Fremont Rural, Hooper, Nickerson, North Bend, Scribner, Snyder, Uehling

Elkhorn Valley MA

Battle Creek, Carroll, Hadar, Hoskins, Madison, Meadow Grove, Norfolk, Pierce, Stanton, Wayne, Winside

Fillmore County MA

Bruning, Exeter, Fairmont, Geneva, Grafton, McCool Junction, Milligan, Ohiowa, Shickley, Sutton

Frenchman Valley MA

Bartley, Beaver Valley (Danbury & Lebanon), Benkelman, Culbertson, Curtis, Haigler, Hayes Center, Imperial, Indianola, Lamar, Maywood/Wellfleet, McCook, Palisade, Red Willow Western, Stratton, Trenton, Wallace, Wauneta

Hamilton County MA

Aurora, Giltner, Hampton, Hordville, Marquette, Phillips, Hamilton County EMS

Hastings Area MA

Ayr (Hastings RFD), Bladen, Blue Hill, Campbell, Central Community College, Edgar, Fairfield, Glenville, Harvard, Hastings, Hastings CD, Holstein, Juniata, Kenesaw, Lawrence, Hruska MARC, Roseland, Trumbull

KBR&C MA

Ainsworth, Bassett, Calamus, Johnstown, Long Pine, Newport, Raven, Springview, Wood Lake

Lancaster County MA

Alvo, Ashland, Bennet, Ceresco, Clatonia, Cortland, Crete, Douglas, Eagle, Firth, Greenwood, Hallam, Hickman, Lincoln, Malcolm, NE Air Guard, Palmyra, Pleasant Dale, Raymond, Rural Metro, Southeast RFD, Southwest RFD, Valparaiso, Waverly

Loup Platte MA

Arcadia, Ashton, Litchfield, Loup City, Ravenna, Rockville

Loup Platte #2 MA

Central City, Chapman, Clarks, Fullerton, Hordville, Marquette, Osceola, Palmer, Polk, Shelby, Silver Creek, Stromsburg

Loup Valley MA

Arcadia, Bartlett, Burwell, Elba, Ericson, Greeley, North Loup, Ord, Primrose, Scotia, Spalding, Wolbach

Mid-Nebraska MA

Albion, Belgrade, Cedar Rapids, Columbus, Columbus RFD, Creston, Duncan, Fullerton, Genoa, Humphrey, Leigh, Lindsay, Madison, Monroe, Newman Grove, Platte Center, Silver Creek, St. Edward

Mid Plains MA

Arnold, Brady, Curtis, Hershey, Maywood, Maxwell, North Platte, Stapleton, Sutherland, Tyron, Wallace, Wellfleet

Nemaha County MA

Brock FD, Brownville FD / Rescue, Johnson FD, Julian FD, Nemaha FD / Rescue, Peru FD / Rescue, Nemaha County Emergency Management, Cooper Nuclear Station, Auburn Police Dept., Nemaha County Sheriff's Office

Northeast MA

Allen, Bancroft, Concord, Dakota City, Dixon, Emerson, Homer, Martinsburg, Newcastle, Pender, Ponca, Rosalie, South Sioux City, Thurston, Wakefield, Walthill, Wayne, Winnebago

Northeast Fireman's Association

Antelope Co., Burt Co., Butler Co., Cedar Co., Colfax Co., Cuming Co., Dakota Co., Dixon Co., Dodge Co., Douglas Co., Knox Co., Madison Co., Pierce Co., Platte Co., Stanton Co., Sarpy Co., Thurston Co., Washington Co., Wayne Co., Saunders Co.

Otoe County MA

Burr, Cook, Douglas, Dunbar, Nebraska City, Otoe, Palmyra, Syracuse, Talmage, Unadilla

Phelps County MA: Bertrand, Funk, Holdrege, Holdrege RFD, Loomis

Pine Ridge MA

Alliance, Ardmore SD, Chadron, Crawford, Gordon, Harrison, Hay Springs, Hemingford, Merriman, Rushville, US Forest Service

Platte Valley MA (was GI Area MA)

Alda, Cairo, Chapman, Doniphan, Grand Island, Grand Island SFD, Phillips, Wood River

78 Southeast Nebraska Community Wildfire Protection Plan August, 2020

Quad Cities MA

Alma, Axtell, Bloomington, Campbell, Franklin, Hildreth, Minden, Naponee, Republican City, Riverton, Upland, Wilcox, Kearney County EMA

Richardson County MA

Dawson, Falls City, Falls City RFD, Humboldt, Rulo, Salem, Shubert, Stella, Verdon

Saline County MA

Crete, DeWitt, Dorchester, Friend, Swanton, Tobias, Western, Wilbur, Saline County Sheriff, Saline County Emergency Management

Sandhills MA

Anselmo, Arnold, Arthur, Brewster, Dunning, Halsey, Hyannis, Keystone-Lemoyne, McPherson Co., Mid-Cherry, Mullen, Purdum, Stapleton, Thedford, US Fish & Wildlife, US Forest Service

Saunders County MA

Ashland, Cedar Bluffs, Ceresco, Colon, Ithaca, Malmo, Mead, Morse Bluff, Prague, Valparaiso, Wahoo, Weston, Yutan

Scottsbluff County MA

Banner Co., Gering, Henry, Lyman, McGrew, Minatare-Melbeta, Mitchell, Morrill, Scottsbluff, Scottsbluff RFD, Scottsbluff Co. Airport, Torrington WY, US Fish & Wildlife Service

Seward County MA

Beaver Crossing, Bee, Cordova, Garland, Goehner, Milford, Pleasant Dale, Seward, Staplehurst, Tamora, Utica

South Central Nebraska MA

Brady, Cozad, Curtis, Elwood, Eustis, Farnam, Gothenburg, Johnson Lake EMS, Lexington, Overton

South Central #2 MA

Clay Center, Davenport, Edgar, Fairfield, Glenvil, Hardy, Lawrence, Nelson, Ong, Ruskin, Shickley, Superior, Sutton, Clay County EM

Southeast MA

Adams, Burchard, Cook, Du Bois, Elk Creek, Johnson, Pawnee City, Steinauer, Sterling, Summerfield (KS), Table Rock, Tecumseh

Southwest MA

Arthur, Big Springs, Blue Creek, Brule, Chappell, Elsie, Grant, Imperial, Keystone-Lemoyne, Lamar, Lisco, Madrid, Ogallala, Oshkosh, Paxton, Sutherland, Venango, Wallace

Stateline MA

Bladen, Blue Hill, Campbell, Guide Rock, Lawrence, Red Cloud, Riverton, Superior

Thayer County MA

Alexandria, Belvidere, Bruning, Byron, Carlton, Chester, Davenport, Deshler, Eustis, Gilead, Hebron, Hubbell

Tri-Mutual Aid

Arlington, Bellevue, Bennington, Blair, Boys Town, Carter Lake, Cedar Bluffs, Elkhorn, Eppley Airport, Fremont, Ft. Calhoun, Gretna, Irvington, Kennard, LaVista, Louisville, Millard, Offutt AFB, Omaha FD, Papillion, Plattsmouth, Ponca Hills, Ralston, Springfield, Valley, Waterloo, Yutan

Tri-Valley MA

Arapahoe, Bartley, Beaver City, Cambridge, Edison, Holbrook, Oxford, Stamford, Wilsonville

Twin Loups MA

Ashton, Boelus, Dannebrog, Elba, Farwell, Rockville, St. Libory, St. Paul

Washington County MA

Arlington, Blair, Ft. Calhoun, Herman, Kennard

York County MA

Benedict, Bradshaw, Gresham, Henderson, McCool Junction, Waco, York

Appendix F

Fire Department Equipment and Contact Information for the Southeast Nebraska CWPP Region

This section includes Annex F from county Local Emergency Operations Plans plus additional information from the departments that responded to the CWPP questionnaire

Information from Butler Co. LEOP, Annex F:

<u>F</u>

2015

BUTLER COUNTY LEOP	ANNEX F
FIRE SER	<u>NICES</u>
ABIE FIRE D	DEPARTMENT
BELLWOOD FIRE DEPARTMENT	DWIGHT FIRE DEPARTMENT
BRAINARD FIRE DEPARTMENT	LINWOOD FIRE DEPARTMENT
BRUNO FIRE DEPARTMENT	RISING CITY FIRE DEPARTMENT
DAVID CITY FIRE DEPARTMENT	ULYSSES FIRE DEPARTMENT
BUTLER COUNTY MUTUAL AID ASSOCIATION	BIG 8 MUTUAL AID ASSOCIATION
Emergency S. # 4, Fire Sup Emergency Environme Lead A State Fir Nebraska Emergency	SUPPORT: pport Functions 5, 10, ppression, Management, ental Quality Qencies: Wanspal Management Agency, promental Quality
F	-1 2015

	BUTLER COUNTY FIRE RESOURCES												
FIRE DEPARTMENT	PHONE	AERIAL	PUMPER	TANKER	PUMPER/ TANKER	GRASS-WEED TRUCK	UTILITY TRUCK	RESCUE	KINDS/TYPES/ SPECIAL- TEAMS	KINDS/TYPES SPECIAL EQUIPMENT	RADIO- LOGICAL EQUIPMENT Yes / No		
Abie	543-2254	0	1	1	1	2	0	0	0	0	Na		
Bellwood	538-2003	0	2	2	0	2	1	2	0	Suburban	Na		
Brainard	545-2701	0	1	1	1	3	1	1	0	Suburban	Na		
Bruno	543-2345	0	1	1	0	2	0	1	0	Suburban	Na		
David City	367-3530	1	1	3	0	3	1	2	0	Suburban, Decon and Air Trailer	Na		
Ulysses	549-2348	0	1	1	0	1	0	1	0	0	Na		
Dwight	566-4745	0	2	2	0	2	1	2	0	Air Trailer	Na		
Linwood	666-5515	0	1	2	0	2	1	1	0	0	Na		
Rising City	542-2430	0	1	2	0	2	0	2	0	0	Na		
Nearest HAZMAT Response Team													
Total		1	11	15	2	19	5	12	0				

BUTLER COUNTY LEOP

Survey Responses from Butler County Fire Departments:

Abie Volunteer Fire Department Counties: Butler Street Address: 305 Second St. Mailing Address: 318 Maple St., Abie 68001 Dept. Phone: 402-720-5416; Dept. Email: mrsckbud@yahoo.com Chief: Carroll Krivanek; 402-720-5416, 402-543-2413; mrsckbud@yahoo.com Ass't. Chief: Dennis Polacek; 402-367-2397, 402-543-2281 Secretary: Randy Vavrina; 402-367-2397 Treasurer: Ron Prochaska; 402-367-2459

<u>Personnel</u>

24 Vol.:

MAD(s): Butler County MA

<u>Equipment</u>

Engines

5	
1	Type 1 Structural: 1,000 GPM, 300 gal. capacity, four crew members
1	Type 5: Wildland: 50 GPM, 400 gal. capacity, two crew members
1	Type 6: Wildland: 50 GPM 150 gal canacity two crew members

1 Type 6: Wildland: 50 GPM, 150 gal. capacity, two crew members Tenders (Tactical Tenders: 4x4, 6x6, 8x8 all-wheel drive)

Tenders (Tactical Tenders: 4x4, 6x6, 8x8 all-wheel arive)

- 2 S-2 (support): 200 GPM pump, 2,500 gallon capacity, 1 crew member
- 1 S-3 (support): 200 GPM pump, 1,000 gallon capacity, 1 crew member

Equipment housed away from main barn? No

Have you identified any areas in your district that you are more concerned about than others if a wildfire starts nearby? Yes

Location: Did not specify.

Issues: "Heavy fuel load & limited access"

- x Difficult access
- x Rough terrain
- x 1 way in/out
- x Heavy fuels

Bridges that won't support equipment weight: No

GIS layer & contact info: No

Greatest concerns: Wind speed & direction

- 1 Housing
- 2 Infrastructure
- 5 Bridge limits
- 4 Hydrants
- 3 Other water sources
- 82 Southeast Nebraska Community Wildfire Protection Plan
 August, 2020

Rising City Fire Department

Counties: Butler

Street Address: 105 Main St. Mailing Address: PO Box 87, Rising City, NE 68658 Chief: Bob McLaughlin; 402-367-2281; bmclaughlin19@gmail.com Ass't. Chief: Mark Doehling; 402-643-5539; surprisemd@windstream.net Secretary: Will Kilgore Treasurer: Ken Potter

<u>Personnel</u>

25 Vol.: MAD(s): Butler Co., Big 8

<u>Equipment</u>

Engines

- 1 Type 1 Structural: 1,000 GPM, 300 gal. capacity, four crew members
- 1 Type 2 Structural: 500 GPM, 300 gal. capacity, three crew members
- 2 Type 6: Wildland: 50 GPM, 150 gal. capacity, two crew members
- Tenders (Tactical Tenders: 4x4, 6x6, 8x8 all-wheel drive)
- 1 T-1 (tactical): 250 GPM pump, 2,000 gallon capacity, 2 crew members
- 1 S-3 (support): 200 GPM pump, 1,000 gallon capacity, 1 crew member
- Other
- 1 Equipment trucks
- 1 Other (Describe): enclosed trailer

Equipment housed away from main barn?

Yes. One Type 2 engine and One Type 6 wildland housed in station located in Surprise.

Have you identified any areas in your district that you are more concerned about than others if a wildfire starts nearby? Yes

Location: T15N, R1E, Sec. 6 – Summit Township, Adamy Addition and all along the south bluffs of the Platte River Valley east of Adamy addition. Lat & Long: 41° 18′ 08″ N ; 97° 21′ 56″ W

Issues:

- x Multiple structures
- x Difficult access
- x Rough terrain
- x 1 way in/out
- x Heavy fuels
- x Lack of water within effective distance

Bridges that won't support equipment weight: No

GIS layer & contact info: No

Greatest concerns: Manpower, equipment, water and access

- 4 Housing
- 3 Infrastructure
- 5 Bridge limits
- 2 Hydrants
- 1 Other water sources

<u>Ulysses Vol. Fire Department</u> **Counties**: Butler/Seward **Street Address**: 280 F St. **Mailing Address**: PO Box 156, Ulysses, NE 68669 **Dept. Phone**: 402-549-2348 **Dept. Email**: ulyssesfire@clarks.net **Chief**: Joe Soukup; 402-646-0445; soukup_joe@yahoo.com **Ass't. Chief**: Jon White; 402-641-3961; 12096ja@gmail.com **Secretary**: Jim Klement; 402-641-1174; kelectric@clarks.net **Treasurer**: Wendy Klement; 402-310-7338; wpetranek@yahoo.com

Personnel

23 Vol.:

MAD(s): Butler County MA

<u>Equipment</u>

Engines1Type 1 Structural: 1,000 GPM, 300 gal. capacity, four two crew members1Type 6: Wildland: 50 GPM, 150 gal. capacity, two crew members1Tactical Tenders: 4x4, 6x6, 8x8 all-wheel drive)1T-1 (tactical): 250 GPM pump, 2,000 gallon capacity, 2 crew members

Equipment housed away from main barn? No

Have you identified any areas in your district that you are more concerned about than others if a wildfire starts nearby? No

Bridges that won't support equipment weight: No

GIS layer & contact info: No

Greatest concerns: Manpower is usually an issue

- 3 Housing
- 4 Infrastructure
- 5 Bridge limits
- 2 Hydrants
- 1 Other water sources

CASS COUNTY LEOP ANNEX F FIRE SERVICES ALVO FIRE DEPARTMENT LOUISVILLE FIRE DEPARTMENT MANLEY FIRE DEPARTMENT AVOCA FIRE DEPARTMENT CEDAR CREEK FIRE DEPARTMENT MURDOCK FIRE DEPARTMENT MURRAY FIRE DEPARTMENT CASS COUNTY MUTUAL AID ASSOCIATION EAGLE FIRE DEPARTMENT NEHAWKA FIRE DEPARTMENT PLATTSMOUTH FIRE DEPARTMENT ELMWOOD FIRE DEPARTMENT UNION FIRE DEPARTMENT GREENWOOD FIRE DEPARTMENT WEEPING WATER FIRE DEPARTMENT STATE SUPPORT: Emergency Support Functions #4, 5, 10, #4, 5, 10, Fire Suppression, Emergency Management, Environmental Quality Lead Agencies: State Fire Marshall, Nebraska Emergency Management Agency, Dept. of Environmental Quality F-1

2019

Fire Department	Phone Number	Aerial	Pumpers	Tankers	Pumper ⁱ Tankers	Grass/ Weed Trucks	Utility Truck	Air Cascade	Jaws	Rescue	HazMat Support Trailer	Mobile Commad Post	
Alvo	911			1		1				2			
Avoca	911, 402-275-3345		2	1		1		х		1			
Cass County EMA	911, 402-267-6765									3*	1	1	
Cedar Creek	911, 402-234-7856		1	1		1							
Eagle	911, 402-781-2745		1	1		1	1		х	2			
Elmwood	911, 402-994-6705		2	2		1				2			
Greenwood	911, 402-789-3360		1	1		2	1	х	х	1			
Louisville	911, 402-234-3295		2	2		1	1	х	х	2			
Manley (WWRFD)	911, 402-234-5239		1	1									
Murdock	911, 402-867-2271		2	2		1	1	х					
Murray	911, 402-235-2492		2	1		1		х		2			
Nehawka	911		1	2						1			
Plattsmouth	911, 402-296-6041	1	3	1		1	1	х	х	3			
Union	911, 402-263-3333		2	3		1				2			
Weeping Water	911, 402-267-7875		2	1		1	2		х	2			

* = Non-Transport Units

F-11

2019

Cass County

Information from Cass Co. LEOP, Annex F:

Survey Responses from Cass County Fire Departments:

Ashland Volunteer Fire Department Counties: Saunders, Cass Street/Mailing Address: 2402 Silver St., Ashland, NE 68003 Chief: Michael Meyer; 402-440-7384; hazmedic@yahoo.com Ass't. Chief: Bradley Dill; 402-618-9820; bdill@gmail.com Secretary: Julletta Meyer; 402-440-7384; lettabear@yahoo.com Treasurer: City of Ashland; 402-944-3387

Personnel

30 Vol.:

MAD(s): Saunders, Cass, Sarpy

<u>Equipment</u>

Engines

1 Type 1 Structural: 1,000 GPM, 300 gal. capacity, four crew members

1 Other: Aerial Ladder 100'

Tenders (Tactical Tenders: 4x4, 6x6, 8x8 all-wheel drive)

- 1 T-1 (tactical): 250 GPM pump, 2,000 gallon capacity, 2 crew members
- 1 S-2 (support): 200 GPM pump, 2,500 gallon capacity, 1 crew member

Other

- 1 Equipment trucks: Special Operations (Water, confined, high/low angle, grain entrapment, heavy rescue
- 3 Other (Describe): Brush rigs with 300 gal. tanks

Equipment housed away from main barn? No

Have you identified any areas in your district that you are more concerned about than others if a wildfire starts nearby? No, but cited these:

Location: Area lake communities with high home density, infrastructure or other resources at high risk, or populated areas with one way in/out

Issues:

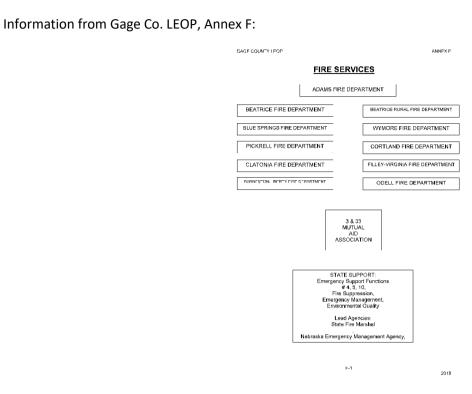
- x Multiple structures
- x 1 way in/out
- x Other

Bridges that won't support equipment weight: Yes, self-explanatory

Greatest concerns: Rapid advancement due to high winds

- 1 Housing
- 3 Infrastructure
- 4 Bridge limits
- 2 Hydrants
- 5 **Other water sources**

Gage County



GAGE COUNTY FIRE RESOURCES

FIRE DEPARTMENT	PHONE	AERIAL	PUMPER	TANKER	PUMPER/ TANKER	GRASS-WEED TRUCK		RESCUE UNITS	KINDS/TYPES/ SPECIAL- TEAMS	KINDS/TYPES SPECIAL EQUIPMENT	RADIO- LOGICAL EQUIPMENT Yes / No
BEATRICE BEATRICE HAZMAT	911 223-4080	1	2				1	5	HAZMAT	1 UTV	YES
BEATRICE RURAL	911 223-4080		1	1		3					YES
ADAMS RESCUE	911		1	2		3		1		UTV MED BED	YES
BARNESTON- LIBERTY	911		1	1		3					YES
BLUE SPRINGS	911 645-3311		1	1		3					YES
CLATONIA	911		1	2		2		2			YES
CORTLAND	911		1	1		2	1		GRAIN BIN RESCUE	LIGHT TRAILER	YES
FILLEY-VIRGINIA	911		1	1		2					YES
ODELL	911		2	1		2					YES
PICKRELL	911		1	1		2	1				YES
WYMORE EMS	911 645-3311		2	1		2	1	1	GRAIN BIN RESCUE		YES

GAGE COUNTY LEOP

2018

F-11

Survey Responses from Gage County Fire Departments:

Beatrice Fire and Rescue (municipal department)

Counties: Gage Street & Mailing Address: 310 Ella St., Beatrice 68310 Dept. Phone: 402-228-5246; Dept. Email: bdaake@beatrice.ne.gov Chief: Brian Daake; 402-228-5244, 402-228-5246; bdaake@beatrice.ne.go

<u>Personnel</u>

0 Vol.: 2 PT:

24 **FT**:

MAD(s): 3 &33 MA

<u>Equipment</u>

Engines

2 Type 1 Structural: 1,000 GPM, 300 gal. capacity, four crew members Other Equipment trucks: 3 4x4 pickups, 2 command, 1 utility, Rescue truck, HazMat truck, air trailer Other (Describe): 100' platform 2,000 gpm ladder truck, EMS/Fire UTV

Equipment housed away from main barn? No

Have you identified any areas in your district that you are more concerned about than others if a wildfire starts nearby? Yes

Location: We have a lot of Wildland Urban Interface throughout the city and on the edges of town: Covered bridge area, Country Club Lane, Country Meadows, Flowing Springs area, Wildwood, Chester St., Montgomery St.

Issues:

- x Multiple structures
- x Difficult access
- x Rough terrain
- x Heavy fuels

Bridges that won't support equipment weight: No

GIS layer & contact info: Engineering Dept. is working on it. Doug Zulauf, dzulauf@beatrice.ne.gov

Greatest concerns: Life safety

Rank:

- 2 Housing
- 1 Infrastructure
- 3 Bridge limits
- 4 Hydrants
- 5 Other water sources

DeWitt Volunteer Fire Department

Counties: Saline, Gage, Jefferson Street/Mailing Address: 408 E. Fillmore, DeWitt 68341 Chief: Shawn Weise, 402-223-7036, Shawn.Weise73@gmail.com Ass't. Chief: Tim Garrison, 402-230-0749, tgarrison@plymouthelectric.com Sec/Treas.: Lyle Fink, 402-239-2002, dewittfire@diodecom.net

Personnel

- 24 Volunteer
- 88 Southeast Nebraska Community Wildfire Protection Plan
 August, 2020

MAD(s): Saline County MA; 3 & 33 MA

<u>Equipm</u>	ent		
Engines			
1	Type 1	Structu	ral: 1,000 GPM, 300 gal. capacity, four crew members
2	Type 6:	Wildlan	d: 50 GPM, 150 gal. capacity, two crew members
Tenders	;	(Tactica	ıl Tenders: 4x4, 6x6, 8x8 all-wheel drive)
1	T-2 (tact	tical):	250 GPM pump, 1,000 gallon capacity, 2 crew members
1	S-3 (sup	port):	200 GPM pump, 1,000 gallon capacity, 1 crew member

Equipment housed away from main barn? No

Have you identified any areas in your district that you are more concerned about than others if a wildfire starts nearby? No, but provided locations below Location: Turkey Creek and Big Blue River Issues: x Difficult access

Bridges that won't support equipment weight: No

GIS layer & contact info: No

Greatest concerns: Homes and personnel to fight fires.

Rank:

- 1 Housing
- 2 Infrastructure
- 4 Bridge limits
- 3 Hydrants
- 5 Other water sources

Hallam Volunteer Fire Department Counties: Lancaster, Gage Street Address: 4200 W. Hallam Rd.; Mailing Address: PO Box 62, Hallam, NE 68368 Chief: Duane Aksamit; 402-826-9423; deaksam@nppd.com Ass't. Chief: Tim Bruder; 402-450-2328; trbrude@nppd.com Secretary: Ryan Skillett; 402-499-3416 Treasurer: Tyler Stenlik; 402-641-5066

Personnel

21 Vol.:

MAD(s): Crete, Southwest, Cortland, Clatonia, Wilber

Equipment

Engines			
1	Type 2	Structu	ral: 500 GPM, 300 gal. capacity, three crew members
Tenders		(Tactica	l Tenders: 4x4, 6x6, 8x8 all-wheel drive)
2	T-1 (tac	tical):	250 GPM pump, 2,000 gallon capacity, 2 crew members
1	T-2 (tac	tical):	250 GPM pump, 1,000 gallon capacity, 2 crew members

Equipment housed away from main barn? No

Have you identified any areas in your district that you are more concerned about than others if a wildfire starts nearby? No

Bridges that won't support equipment weight: Yes. Many bridges in our district are shut down per the county engineer.

Greatest concerns: High winds and dry crops

Rank:

- 1 Housing
- 3 Infrastructure
- 4 Bridge limits
- 5 Hydrants
- 2 Other water sources

Odell Rural

Counties: Gage Street Address: 410 Lincoln Mailing Address: PO Box 149, Odell NE 68415 Chief: Brent Kostal Ass't. Chief: Damion Andersen Secretary: Brock Vitosh Treasurer: Bruce Vitosh

Personnel

23 Vol.:

MAD(s): 3 & 33 MA

<u>Equipment</u>

Engines		
1	Type 1	Structural: 1,000 GPM, 300 gal. capacity, four crew members
1	Type 2	Structural: 500 GPM, 300 gal. capacity, three crew members
3	Type 6:	Wildland: 50 GPM, 150 gal. capacity, two crew members
1	Type 7:	Wildland: 10 GPM, 50 gal. capacity, two crew members
Tenders		(Tactical Tenders: 4x4, 6x6, 8x8 all-wheel drive)
1	T-1 (tact	tical): 250 GPM pump, 2,000 gallon capacity, 2 crew members
Other		
1	Equipm	ent trucks

Equipment housed away from main barn? No

Have you identified any areas in your district that you are more concerned about than others if a wildfire starts nearby? No

Bridges that won't support equipment weight: Small wooden bridges

GIS layer & contact info: No

- 3 Housing
- 4 Infrastructure
- 5 Bridge limits
- 2 Hydrants
- 1 Other water sources

<u>Homestead National Monument of America (NPS)</u> – This is a not a fire department; they provided partner information as a courtesy.

Counties: Gage

Street/Mailing Address: 8523 W State Hwy. 4, Beatrice 68310 Dept. Phone: 402-223-3514 Dept. Email: HOME_information@nps.gov Chief: Mark Engler, Park Superintendent; 402-223-3514, 402-230-9289; Mark_Engler@nps.gov Ass't. Chief: Jesse Bolli, engine boss; 402-223-3514, 402-239-8407; Jesse Bolli@nps.gov

Personnel

- 1 ENGB
- 1 FFT2

MA agreements with: Beatrice Rural and Beatrice City FD

<u>Equipment</u>

Engines1Type 6: Wildland: 50 GPM, 150 gal. capacity, two crew membersOther1Other (Describe): UTV with slip-in tank

Equipment housed away from main barn? No

Have you identified any areas in your district that you are more concerned about than others if a wildfire starts nearby? No

Bridges that won't support equipment weight: No

GIS layer & contact info: Yes. Jesse Bolli; 402-223-3514; Jesse_Bolli@nps.gov

Greatest concerns: Visitor safety and protecting historical structures

- 1 Housing
- 2 Infrastructure
- 5 Bridge limits
- 3 Hydrants
- 4 Other water sources

Johnson County

Information from Johnson Co. LEOP, Annex F:

INSON COUNTY LEOP			ANNEX
	<u>FIRE </u>	SERVIC	<u>ES</u>
TECUMSEH FIRE D	EPARTMENT		ELK CREEK FIRE DEPARTMEN
COOK FIRE DEP	ARTMENT	ſ	STERLING FIRE DEPARTMEN
IUTUAL AID MEMBE		AID	N
IUTUAL AID MEMBE	ERS WITH DISTR	AID	
	ERS WITH DISTR PARTMENT ST Emerge F Emerge Envergen	AID	NDING INTO JOHNSON COUNTY) TALMAGE FIRE DEPARTMEN DRT: Functions ion, gement, Juality

F-1

2018

JOHNSON COUNTY LEOP

ANNEX F

FIRE DEPARTMENT	PHÔNE	AERIAL	PUMPER	TANKER	PUMPER/ TANKER	GRASS-WEED TRUCK	UTILITY TRUCK	RESCUE UNITS	KINDS/TYPES/ SPECIAL- TEAMS	KINDS/TYPES SPECIAL EQUIPMENT	RADIO- LOGICAL EQUIPMENT Yes / No
Cook	911 335-3307		1	1		2	1		-	1 CAFS Truck	Yes
Elk Creek	911 335-3307		1	1		2	0		-	-	Yes
Sterling	911 335-3307		2	1		3	1		-	-	Yes
Tecumseh	911 335-3307		3	2		3	0		-	-	Yes
Filley	911 335-3307		1	1		2			-	-	Yes
Talmage	911 335-3307		2	2		2			-	-	Yes
Johnson County Sheriff's Office	335-3307										Yes
Johnson County Hospital	335-3361										Yes
Nearest HAZMAT Response Team	NSP or NEMA 471-7421										
Beatrice	223-4080										

F-11

2018

Survey Responses from Johnson County Fire Departments:

Cook Volunteer Fire Department

Counties: Johnson & Otoe Street Address: 202 W Main St. Mailing Address: PO Box 295, Cook NE 68329 Dept. Phone:402-864-7881 Chief: Adam Badberg; 402-873-0231; adbadberg@gmail.com Ass't. Chief: Cory Panko; 402-335-7458 Secretary: Kyle Dieckgrafe; 402-335-7890 Treasurer: Andrew Pietzyk; 402-269-7242

<u>Personnel</u>

20 Vol.:

MAD(s): Southeast Nebraska MA Other MA agreements: Syracuse, Talmage

<u>Equipment</u>

Engines1Type 1 Structural: 1,000 GPM, 300 gal. capacity, four crew members1Type 3 Wildland: 150 GPM, 500 gal. capacity, three crew members3Type 6: Wildland: 50 GPM, 150 gal. capacity, two crew members3Type 6: Wildland: 50 GPM, 150 gal. capacity, two crew members7(Tactical Tenders: 4x4, 6x6, 8x8 all-wheel drive)1S-2 (support): 200 GPM pump, 2,500 gallon capacity, 1 crew member0ther11Equipment trucks

Equipment housed away from main barn? No

Have you identified any areas in your district that you are more concerned about than others if a wildfire starts nearby? Yes Location: Village of Cook

Issues:

x Multiple structures

Bridges that won't support equipment weight: Yes; bridge tonnage not high enough for larger trucks.

GIS layer & contact info: No

Greatest concerns: Weather and water supply

- 4 Housing
- 5 Infrastructure
- 1 Bridge limits
- 3 Hydrants
- 2 Other water sources

Elk Creek Volunteer Fire Department

Counties: Johnson, Pawnee, Nemaha

Street Address: 380 Elk Mailing Address: PO Box 92, Elk Creek, NE 68348 Chief: Kirk Bartels; 402-921-0774, 402-877-4410; kabartels@windstream.net Ass't. Chief: Ben Robison; 402-852-6007; bjmrobison@gmail.com Secretary: Charlie Pierce; 402-335-7949, 402-335-3850; cpierce@nemahanrd.org Treasurer: Lloyd Pfister; 402-239-8145, 402-239-8165; ldpfister@gmail.com

<u>Personnel</u>

25 Vol.: MAD(s): Southeast Nebraska MA

Equipment

Engines1Type 1 Structural: 1,000 GPM, 300 gal. capacity, four crew members2Type 6: Wildland: 50 GPM, 150 gal. capacity, two crew members2Tenders1S-2 (support): 200 GPM pump, 2,500 gallon capacity, 1 crew member

Equipment housed away from main barn? No

Have you identified any areas in your district that you are more concerned about than others if a wildfire starts nearby? No

Bridges that won't support equipment weight: Yes

GIS layer & contact info: No

Greatest concerns: Water, manpower

Rank:

- 1 Housing
- 2 Infrastructure
- 5 Bridge limits
- 3 Hydrants
- 4 **Other water sources**

<u>Sterling Fire</u> Counties: Johnson Street/Mailing Address: 135 Main St., Sterling, NE 68443; Dept. Phone: 911 Chief: Steve Eickhoff; 402-239-5892 Ass't. Chief: Jason Ebberg Secretary: Jake Bridges Treasurer: Kevin Wentz

PersonnelxVol.: (number of volunteers not provided)MAD(s): (left blank)

<u>Equipment</u>

Engines 2 (Did not describe)

Equipment housed away from main barn? No

(The remainder of the survey was left blank)

94 Southeast Nebraska Community Wildfire Protection Plan
August, 2020

<u>Talmage Rural Fire</u> Counties: Otoe, Johnson, Nemaha Street Address: 203 Main St. Mailing Address: PO Box 168, Talmage, NE 68448 Chief: Greg Conz; 402-613-7876; gonzo18acc@gmail.com Ass't. Chief: Stephanie Degroot; 402-269-4109 Sec/Treas.: Mark Badberg; 402-335-7116

<u>Personnel</u>

19 Vol.

MAD(s): Otoe County MA

<u>Equipment</u>

Engines

- 1 Type 1 Structural: 1,000 GPM, 300 gal. capacity, four crew members
- 1 Type 2 Structural: 500 GPM, 300 gal. capacity, three crew members
- 2 Type 6: Wildland: 50 GPM, 150 gal. capacity, two crew members
- Tenders (Tactical Tenders: 4x4, 6x6, 8x8 all-wheel drive)
- 2 Other (Describe): Tenders 2,000 & 1,000

Equipment housed away from main barn? No

Have you identified any areas in your district that you are more concerned about than others if a wildfire starts nearby? Yes

Location: Getting into rural homes and in the village of Lorton we have several dead end streets. (Other specific locations were not identified)

Issues:

- x Multiple structures
- x Difficult access
- x Rough terrain
- x 1 way in/out
- x Heavy fuels
- x Lack of water within effective distance

Bridges that won't support equipment weight: Yes

GIS layer & contact info: No

Greatest concerns: Being able to get in and out of areas that are out in the rural farm areas with no water.

- 5 Housing
- 4 Infrastructure
- 3 Bridge limits
- 1 Hydrants
- 2 Other water sources

Tecumseh Volunteer Fire Department Counties: Johnson

Street Address: 1110 Buffalo Dr. Mailing Address: PO Box 492, Tecumseh, NE 68450 Chief: Aaron Gartner; 402-450-9588, 402-335-3360 Ass't. Chief: Jared Schuster; 402-335-2882 Secretary: Kaleb Kuhmann; 402-335-7068 Treasurer: Colton Gartner; 402-450-9406

<u>Personnel</u>

28 Vol.:

MAD(s): Johnson/Pawnee

Equipment

Engines
Type 1 Structural: 1,000 GPM, 300 gal. capacity, four crew members
Type 6: Wildland: 50 GPM, 150 gal. capacity, two crew members

Have you identified any areas in your district that you are more concerned about than others if a wildfire starts nearby? No

Bridges that won't support equipment weight: Yes


GIS layer & contact info: No

Greatest concerns: Getting control & making the public aware for safety

- 1 Housing
- 2 Infrastructure
- 5 Bridge limits
- 3 Hydrants
- 4 **Other water sources**



Information from Lancaster Co. LEOP, Annex F:



2017

LANCASTER COUNTY LEOP

ANNEX F ATTACHMENT 1

FIRE DEPARTMENT	PHONE	AERIAL	PUMPER	TANKER	PUMPER/ TANKER	GRASS-WEED TRUCK	UTILITY	RESCUE UNITS	KINDS/TYPES/ SPECIAL- TEAMS	KINDS/TYPES SPECIAL EQUIPMENT	RADIO- LOGICAL EQUIPMENT Yes / No
Bennet	441-6000	0	2	2	0	3	1	1	HazMat	HazMat	Yes
Ceresco	443-1000	0	1	3	0	2	1	2		Light Tower	Yes
Clatonia	223-5221	0	1	2	0	2	0	2			
Cortland	223-5221	0	1	1	1	1	1	1			Yes
Crete	826-4311	1	1	1	1	3	1	3		lce Rescue	Yes
Douglas	873-6691	0	1	1	0	2	0	2		Jaws Stabilization Kit	Yes
Firth	441-6000	0	2	2	0	4	0	2		Jaws	Yes
Greenwood	480-2033	0	1	1	0	2	1	1		Air Compressor	Yes
Hallam	441-6000	0	1	1	0	3	0	1		Jaws	Yes
Hickman	441-6000	0	1	1	0	3	0	1	lce Rescue	Ice Suits	Yes
Nearest HAZMAT Response Team											

LANCASTER COUNTY FIRE RESOURCES

2017

클

FIRE DEPARTMENT	PHONE	AERIAL	PUMPER	TANKER	PUMPER/ TANKER	GRASS-WEED TRUCK		RESCUE UNITS	KINDS/TYPES/ SPECIAL- TEAMS	KINDS/TYPES SPECIAL EQUIPMENT	RADIO- LOGICAL EQUIPMENT Yes / No
Lincoln	441-6000	5	17	0	0	1	23	13	Water/Heavy /Rope/USAR /Trench	Boat Jet Ski/USAR Tools/Trench Rescue Trailer	Yes
Malcolm	441-6000	0	2	0	1	3	0	1		Cascade System/Light Trailer	Yes
N.E. National Guard	458-1500	0	1	0	1	1	2	1	USAR Team	Air Trailer/AFFF Trailer/USAR Trailer	Yes
Palmyra	873-6691	0	1	2	0	1	0	1		Cascade	Yes
Pleasant Dale	441-6000	0	0	1	2	2	0	1	Quick Response		
Raymond	441-6000	0	2	2	0	3	0	2	Dive Team/Ice Rescue	Decon Trailer/Triage Trailer	Yes
Southeast	441-6000	0	2	3	1	3	1	2	Heavy Rescue		Yes
Southwest	441-6000	0	3	2	0	4	1	2	ALS/BLS	Heavy Rescue	Yes
Waverly	441-6000	0	2	3	0	2	1	1	BLS	Decon Trailer	Yes
Valparaiso	441-6000	0	1	2	0	3	1	2			Yes

LANCASTER COUNTY FIRE RESOURCES

F-12

2017

Survey Responses from Lancaster County Fire Departments:

Ashland Volunteer Fire & Rescue – See listing in Cass County

Bennet Fire & Rescue Counties: Lancaster, Otoe Street Address: 480 Fir St. Mailing Address: PO Box 218, Bennet 68317 Dept. Phone: 402-782-6195 Dept. Email: tim@homeandfarm.com Chief: Tim Norris; 402-217-1724, 402-782-2100; tim@homeandfarm.com Ass't. Chief: Shane King; 402-450-1015; sking521@hotmail.com Secretary: Emily Bausch; 402-560-7429; emilybausch@yahoo.com Treasurer:Scott Kinzie; 402-580-5431; s.kinzie@hotmail.com

<u>Personnel</u>

- 23 Vol.:
- 0 **PT**:
- 0 **FT**:

MAD(s): Lancaster MA Other MA agreements: Lincoln Fire for EMS transportation

98 Southeast Nebraska Community Wildfire Protection Plan August, 2020

LANCASTER COUNTY LEOP

Equipment

Engines

2 Type 1 Structural: 1,000 GPM, 300 gal. capacity, four crew members

- 3 Type 6: Wildland: 50 250 GPM, 150 gal. capacity, two crew members
- Tenders (Tactical Tenders: 4x4, 6x6, 8x8 all-wheel drive)
- 1 T-1 (tactical): 250 1000 GPM pump, 2,000 gallon capacity, 2 crew members
- 1 S-1 (support): 300 GPM pump, 4,000 3,500 gallon capacity, 1 crew member

Other

1 Other (Describe): Rescue Truck

Equipment housed away from main barn? Yes

Have you identified any areas in your district that you are more concerned about than others if a wildfire starts nearby? Yes

Location: Acreage subdivisions. Most developments only has one way in/out. Also one subdivision in Bennet only has one way in and out.

Issues:

x Multiple structures

x 1 way in/out

Bridges that won't support equipment weight: Yes. Some of the bridges on gravel roads. Several bridges have been closed.

GIS layer & contact info: No

Greatest concerns: The speed that a fire might spread; structures in the path.

Rank:

- 1 Housing
- 5 Infrastructure
- 4 Bridge limits
- 2 Hydrants
- 3 Other water sources

Crete VFD

Counties: Saline, Seward, Lancaster Street/Mailing Address: 210 East 14th St., Crete, NE 68333 Dept. Phone: 402-826-3473 Dept. Email: tod.allen@crete.ne.gov Chief: Tod Allen; 402-560-6240; 402-826-3473; tod.allen@crete.ne.gov Ass't. Chief: James Yost; 402-418-1854, 402-826-3473; james.yost@crete.ne.gov Secretary: Amber Madigan; 402-719-339-8182, 402-826-3473; amber.madigan@crete.ne.gov Treasurer: Courtney Marcelino; 402-430-3327; 402-826-3473; Courtney.marcelino@crete.ne.gov

<u>Personnel</u>

40 **Vol.**:

MAD(s): All of Saline County, Seward County, all of Lancaster County except the city of Lincoln

Other MA agreements: Gage County

Equipment

Engines

1Type 1 Structural: 1,000 GPM, 300 gal. capacity, four crew members2Type 2 Structural: 500 GPM, 300 gal. capacity, three crew members2Type 6: Wildland: 50 GPM, 150 gal. capacity, two crew members2Type 6: Wildland: 50 GPM, 150 gal. capacity, two crew members7Tenders7(Tactical Tenders: 4x4, 6x6, 8x8 all-wheel drive)2T-1 (tactical):2250 GPM pump, 2,000 gallon capacity, 2 crew members0Other

0 Road Dept. Equip. (describe):

Have you identified any areas in your district that you are more concerned about than others if a wildfire starts nearby? Yes

Location: (will be sending map)

Issues:

We have a lot of homes moving out from Lincoln into our area and MA areas. We are working on maps right now. I assume you are not worried about cities? We have a lot of subdivision moving out from Lincoln. Many have only one-way in or out and have wildland conditions within 20 feet of structures.

Bridges that won't support equipment weight: Yes. This is an unclear question. We have bridges that will support brush rigs but not a 3,000 gal. tanker. We are submitting a map.

GIS layer & contact info: No. We are looking to partner with the local university to see if we can get this generated via a class project.

Greatest concerns: We are mapping potential fire paths at this time. These are paths that would allow a wildfire to travel more than 2 miles. Beyond that, the wildland urban interface is our biggest problem.

Rank:

- 1 Housing
- 5 Infrastructure
- 2 Bridge limits
- 3 Hydrants
- 4 Other water sources

Hallam VFD – See listing in Gage County

<u>Hickman Fire and Rescue</u> **Counties**: Lancaster **Street Address**: 630 Chestnut St. **Mailing Address**: 630 Chestnut St., Hickman 68372 **Chief**: Justin Schack 402-450-8006; jdschack86@gmail.com **Ass't. Chief**: John Brady; 402-890-3472; jbrady2137@gmail.com **Sec.**: Phil Goering **Treas.**: Rhonda Baumfalk

Personnel

24 Vol.:

MAD(s): Lancaster County MA

Equipment

Engines

- 1 Type 2 Structural: 500 GPM, 300 gal. capacity, three crew members
- 1 Type 3 Wildland: 150 GPM, 500 gal. capacity, three crew members
- 2 Type 6: Wildland: 50 GPM, 150 gal. capacity, two crew members
- 1 Type 7: Wildland: 10 GPM, 50 gal. capacity, two crew members

Tenders (Tactical Tenders: 4x4, 6x6, 8x8 all-wheel drive)

1 S-2 (support): 200 GPM pump, 2,500 gallon capacity, 1 crew member

Other

- 1 Equipment truck
- 1 Other (Describe): Rapid response 4x4 Expedition w/EMS equipment
- 1 Road Dept. Equip. (describe): Road grader/Maintainer

Have you identified any areas in your district that you are more concerned about than others if a wildfire starts nearby? Yes

Location1: Meadowlark Hills Addition, Blocks 1 & 2

Whitetail Ridge Addition

Issues:

Wildland/Urban Interface between CRP grassland and acreage developments. CRP surrounded by cropland and wooded drainageways vulnerable to harvest season ignition.

Location2: Poe Estates, Blocks 1 & 2

Cedar Woods Estates Addition

Issues:

Rural acreages bordering wooded state recreation areas.

Other Locations: Suburban subdivisions which directly abut cropland susceptible to harvest season ignitions.

Greatest concerns:

Adequate numbers of personnel properly trained in wildland fire suppression.

Bridges that won't support equipment weight: No

GIS layer & contact info: No

Rank:

- 1 Housing
- 3 Infrastructure
- 5 Bridge limits
- 2 Hydrants
- 4 **Other water sources**

Lincoln Fire and Rescue (municipal department)

Counties: Lancaster Street/Mailing Address: 1801 Q St., Lincoln NE 68508 Dept. Phone: 402-441-8345 Dept. Email: ejones@lincoln.ne.gov Chief: Michael DeSpain; 402-441-8350, 402-441-8345; mdespain@lincoln.ne.gov Ass't. Chief: Pat Borer; 402-441-8351, 402-937-5978

<u>Personnel</u>

280 **FT**:

MAD(s): Lancaster Co. MA

Other MA agreements: LFR provides ALS transport to numerous fire districts within Lancaster County. Thus, several automatic aid agreements for this purpose are in place.

Equipment

Engines

17 Type 1 Structural: 1,000 GPM, 300 gal. capacity, four crew members

Other

- 5 Ladder trucks
- 1 HazMat truck
- 12 Ambulances
- 1 Grass truck
- 1 Trench rescue
- 1 Dive rescue
- 1 Light tower
- 1 Air unit
- 1 Heavy Decon

Equipment housed away from main barn? Yes. LFR equipment is distributed across the city at 15 fire stations, the logistics facility, and training facilities.

Have you identified any areas in your district that you are more concerned about than others if a wildfire starts nearby? Not formally

Location:

Issues: LFR is experiencing an increasing problem with urban/wildland interface due to "common areas" in new neighborhoods. We have experienced structural damage due to fire originating in these vegetation areas. LFR lacks wildland equipment and PPE for wildland firefighting. LSR must mutual aid these resources from mutual aid departments. This delay increases risk.

- x Multiple structures
- x Difficult access
- x Rough terrain
- x 1 way in/out
- x Heavy fuels
- x Lack of water within effective distance
- x Other: LFR equipment is not capable of wildland firefighting

Bridges that won't support equipment weight: Yes, numerous

GIS layer & contact info: Battalion Chief Eric Jones; 402-441-8354; ejones@lincoln.ne.gov

102 Southeast Nebraska Community Wildfire Protection Plan August, 2020

Greatest concerns: Lack of specialized equipment, lack of training, reliance on mutual aid

Rank:

- 2 Housing
- 3 Infrastructure
- 5 Bridge limits
- 4 Hydrants
- 1 Other water sources

Southwest Rural Fire Protection District

Counties: Lancaster

Street/Mailing Address: 705 W Burnham, Lincoln, NE 68522 Dept. Phone: 402-423-0230 Dept. Email: philnalley@windstream.net Chief: Phillip Nalley; 402-304-4296; philnalley@windstream.net Ass't. Chief: Adam Powers; 402-499-0105; powers814@gmail.com

Personnel

27 Vol.: MAD(s): Lancaster County MA

Equipment

Engines

3 Type 1 Structural: 1,000 GPM, 300 750-1,000 gal. capacity, four crew members

2 Type 5: Wildland: 50 GPM, 400 250 gal. capacity, two crew members

2 Type 6: Wildland: 50 GPM, 150 gal. capacity, two crew members

Tenders (Tactical Tenders: 4x4, 6x6, 8x8 all-wheel drive)

2 S-1 (support): 300 GPM pump, 4,000 3,000 gallon capacity, 1 2 crew members Other

1 Equipment trucks: Cribbing, high & low pressure air bags, Jaws with cutters & Cylinders air supply, back boards, stoke basket. On-board generator, ajax tools, extra backboard, command supplies

Equipment housed away from main barn? No

Have you identified any areas in your district that you are more concerned about than others if a wildfire starts nearby? Yes

Location: Wilderness Park, west edge of Lincoln Issues:

- x Multiple structures
- x Difficult access
- x Rough terrain
- xx 1 way in/out
- x Heavy fuels

Rank:

- 5 Housing
- 4 Infrastructure
- 2 Bridge limits
- 1 Hydrants
- 3 Other water sources

<u>US Army Corps of Engineers, Missouri River Project Office</u> – *This is a not a fire department; they provided partner information as a courtesy.* **Counties**: (*Info in this section is for USACE properties in Nebraska counties that abut the Missouri River – for this CWPP it includes Lancaster, Sarpy, and Seward Counties.*) **Street/Mailing Address**: 9901 John J. Pershing Dr., Omaha, NE 68122 **Dept. Phone**: 402-996-3766 **Contact1**: Dave Sobczyk, Operation Project Manager; 402-996-3745, 402-949-0416; david.f.sobczyk@usace.army.mil **Contact2**: Kelsey Jolley, Natural Resource Specialist; 402-996-3752; kelsey.c.jolley@ usace.army.mil

(USACE owns several lakes that are managed via local natural resources agencies. USACE has no fire personnel or equipment. They have provided contact information and some comments concerning wildfire issues. The local agency lessees have responsibility for wildfire management on these lands.)

Have you identified any areas in your district that you are more concerned about than others if a wildfire starts nearby? Yes

Location: Holmes Lake in Lincoln is surrounded by dense urban housing. It has better access than the Omaha Lakes but still has a high risk.

Greatest concerns: Threats to our neighbors' properties and homes

Rank:

- 1 Housing
- 2 Infrastructure
- 4 Bridge limits
- 3 Hydrants
- 5 **Other water sources**

Nemaha County

Information from Nemaha Co. LEOP, Annex F:

NEMAHA COUNTY LEOP			ANNEX F
	FIRE SERV	ICES	
	AUBURN FIRE D	EPARTMENT	
BRÓČK FIRE DE	PARTMENT	BROWNVILLE FIRE DEF	PARTMENT
JOHNSON FIRE	PEPARTMENT	JULIAN FIRE DEPAR	TMENT
NEMAHA FIRE D	EPARTMENT	PERU FIRE DEPART	MENT
	Nemaha 1 MUTU AID ASSOCIA	AL	
	STATE SU Emergency Sup # 4, 5 Fire Supp Emergency M Environmen Lead Ag	oort Functions 10, ression, anagement, tal Quality encies:	
	State Fire Nebraska Emergency h Dept. of Environ	/lanagement Agency,	
	F-1		2018

(List numbers of equipment)											
FIRE DEPARTMENT	PHONE	AERIAL	PUMPER	TANKER	PUMPER/ TANKER	GRASS-WEED TRUCK	UTILITY	RESCUE UNITS	KINDS/TYPES/ SPECIAL- TEAMS	KINDS/TYPES SPECIAL EQUIPMENT	RADIO- LOGICAL EQUIPMENT Yes / No
Auburn	911	1		2	3	1	1	2			YES
Brock/Julian	911		2	2		1					NO
Brownville	911			2	1	1					NO
Johnson	911			2	2	2	1	1			NO
Nemaha	911		1	3	1	2		1			NO
Peru	911		2	1	1	2		2			NO
Nearest HAZMAT Response Team Lincoln Fire Dept Other Response Teams: Beatrice Fire Dept											
Starcare											
NE Dept of Roads/ Traffic Control											

Survey Responses from Nemaha County Fire Departments:

Elk Creek VFD – See listing in Johnson County

<u>Peru VFD</u>

Counties: Nemaha Street Address: 518 5th St.; Mailing Address: PO Box 63, Peru 68421 Dept. Phone: 402-872-4265; Dept. Email:peruvfd@gmail.com Chief: Brent Lottman, 402-274-8220, 402-872-6115; ncso9442@hotmail.com Ass't. Chief: Luke Winkelman, 402-297-1006; lukewinkelman1225@gmail.com Secretary: Sara Granfors; Treasurer: Barb Decker; 402-297-1975; bdsemt@msn.com

<u>Personnel</u>

23 Vol.: MAD(s): Nemaha Co. MA

<u>Equipment</u>

Engines

- 3 Type 1 Structural: 1,000 GPM, 300 gal. capacity, four crew members
- 1 Type 5: Wildland: 50 GPM, 400 gal. capacity, two crew members
- 1 Type 6: Wildland: 50 GPM, 150 gal. capacity, two crew members

Tenders (Tactical Tenders: 4x4, 6x6, 8x8 all-wheel drive)

1 S-2 (support): 200 GPM pump, 2,500 gallon capacity, 1 crew member

Other

- 1 Other (Describe): ATV w/50 gpm pump & 70-gal. cap.
- 0 Road Dept. Equip. (describe):

Equipment housed away from main barn? No

Have you identified any areas in your district that you are more concerned about than others if a wildfire starts nearby? Yes

Location1: Along east edge of District – Missouri River bluffs

Issues:

Difficult access Rough terrain

Lack of water within effective distance

Location2: T5N R15W Section 11 – Multiple houses with single road/driveway immediately by wooded area. **Issues**:

Multiple structures 1 way in/out

Bridges that won't support equipment weight: Yes. There is a bridge just west of Peru on Bluff Drive that will not allow trucks according to weight limit.

GIS layer & contact info: No

Greatest concerns: Typically not a problem, but dry conditions, wind, and limited access/rough terrain could be problematic.

Rank: (only one ranking was indicated)

1 Bridge limits

Talmage Rural Fire – See listing in Johnson County

OTOF COUNTY I FOP	ANNEX F
FIRE SE	RVICES
BURR FIRE DEPARTMENT	DUGLASS FIRE DEPARTMENT
DUNBAR FIRE DEPARTMENT	NEBRASKA CITY FIRE DEPARTMENT
PALMYRA FIRE DEPARTMENT	SYRAGUSE FIRE DEPARTMENT
TALMAGE FIRE DEPARTMENT	UNADILLA FIRE DEPARTMENT
MU A ASSOC Emergency Firet Emergency Environ Environ Leas State	E CO. TUAL JD JATION E SUPPORT: Support Functions 4.5, 10, Suppression, dy Management, mental Quality d Agencies: Fire Marabal nor Management Agency,
	F-1 2018

Otoe County

Information from Otoe Co. LEOP, Annex F:

			(1	List nui	nbers o	f equipr	nent)				
FIRE DEPARTMENT	PHONE	AERIAL	PUMPER	TANKER	PUMPER/ TANKER	GRASS-WEED TRUCK	UTILITY TRUCK	RESCUE UNITS	KINDS/TYPES/ SPECIAL- TEAMS	KINDS/TYPES SPECIAL EQUIPMENT	RADIO- LOGICAL EQUIPMENT Yes/No
Burr		0	0	2	0 0	10 1	0	02		0	NQ
Douglas	402-799-2800	0	1	1	0	2	0	1			NO
Dunbar		0	1	2	0	1	1	0			NO
Nebraska City	402-873-3579	1	3	2	0	2	2	3			YES
Palmyra		0	1	2	0	1	0	1			NO
Syracuse	402-269-2455	0	3	3	0	2	3	2			YES
Talmage		o	1	1	0	1	1	2			NO
Unadilla	402-828-4085	o	1	1	0	1	1	2			YES
Otoe County	402-873-9588								Decon	Haz-Mat MCI	YES
Nearest HAZMAT Response Team											

OTOE COUNTY FIRE RESOURCES

Ę

2018

OTOE COUNTY LEOP

ANNEX F ATTACHMENT 1

Survey Responses from Otoe County Fire Departments:

Bennet Fire and Rescue – See listing in Lancaster County

Cook VFD - See listing in Johnson County

Douglas Volunteer Fire Department

Counties: Otoe Street Address: 111 Main St.; Mailing Address: PO Box 155, Douglas, NE 68344 Dept. Phone: 402-799-2800 Dept. Email: dvfd201@aol.com Chief: Raymond "Joe" Moeller; 402-890-0779; dvfd201@aol.com Ass't. Chief: Russ Case; 402-269-5878 Sec/Treas.: Alan Boldt; 402-326-7516

<u>Personnel</u>

19 Vol.: MAD(s): Otoe County MA; Lancaster County MA

Equipment

Engines			
1	Type 1	Structura	al: 1,000 GPM, 300 gal. capacity, four crew members
2	Type 6:	Wildland	l: 50 GPM, 150 gal. capacity, two crew members
1	Type 7:	Wildland	l: 10 GPM, 50 gal. capacity, two crew members
Tenders		(Tactical	Tenders: 4x4, 6x6, 8x8 all-wheel drive)
1	T-1 (tact	ical):	250 GPM pump, 2,000 gallon capacity, 2 crew members

Equipment housed away from main barn? No

Have you identified any areas in your district that you are more concerned about than others if a wildfire starts nearby? Yes Location: Sections 17, 18, 19, & 20 – Approx. 2 miles south and 3 west of Douglas Issues:

- x Difficult access
- x Rough terrain
- x 1 way in/out
- x Heavy fuels
- x Lack of water within effective distance

Bridges that won't support equipment weight: Yes. We have three 3-ton bridges in our jurisdiction, and the only other access is minimum maintenance roads.

GIS layer & contact info: No

Greatest concerns: Lack of personnel and distance to water sources.

Rank:

- 4 Housing
- 5 Infrastructure
- 1 Bridge limits
- 2 Hydrants
- 3 Other water sources

<u>Nebraska City Volunteer Fire and Rescue</u> **Counties**: Otoe

Street/Mailing Address: 1409 Central Ave., Nebraska City, NE 68410 Dept. Phone: 402-873-3579; Dept. Email: ncvfd@nebraskacity.com Chief: Robert J. Schreiner; 402-873-2170, 402-873-3579; rschreiner@gmail.com Ass't. Chief: Dennis Marshall; 402-873-2187; marshallfuneral@gmail.com Ass't. Chief: Brian Ehmke; 402-269-5300; behmke1@hotmail.com Secretary: Jeff Kohrs; 402-317-9542, 402-873-3353; jeffkohrs@ncunebcity.com Treasurer: Steven Recker; 402-873-2348, 402-873-3579; slrecker24@gmail.com

108 Southeast Nebraska Community Wildfire Protection Plan ■ August, 2020

Personnel

- 40 Vol.:
- 29 PT: (plus chief)

9 FT: 3 engineers; 4 medics; 2 EMTs

MAD(s): Otoe County

Other MA agreements: Fremont County, Iowa

<u>Equipment</u>

Engines			
1	Type 1	Structura	al: 1,000 GPM, 300 gal. capacity, four crew members
2	Type 6:	Wildland	l: 50 GPM, 150 gal. capacity, two crew members
Tenders		(Tactical	Tenders: 4x4, 6x6, 8x8 all-wheel drive)
1	T-1 (tact	ical):	250 GPM pump, 2,000 gallon capacity, 2 crew members
1	Other:	T-1, 4x2,	2,000 gallon capacity
Other			
1	Equipme	ent trucks:	utility
1	Other (D	escribe): 4	ትx4 ½ ton utility

Equipment housed away from main barn? No

Have you identified any areas in your district that you are more concerned about than others if a wildfire starts nearby? No

Bridges that won't support equipment weight: Yes: concern about possible outdated bridges

GIS layer & contact info: No

Greatest concerns: water tenders

Rank:

- 5 Housing
- 4 Infrastructure
- 2 Bridge limits
- 3 Hydrants
- 1 Other water sources

Sterling Fire - See listing in Johnson County

Syracuse Fire Department

Counties: Otoe Street Address: 578 Mc

Street Address: 578 Mohawk St. Mailing Address: PO Box 178, Syracuse, NE 68446 Dept. Phone: 402-269-2455; Dept. Email: svfd@syracusene.com Chief: Bruce Neemann; 402-297-3470, 402-269-2677; bwneemann@gmail.com Ass't. Chief: Eric Fass; 402-269-0000; fassfarms@gmail.com Secretary: Thomas Neemann; 402-269-5304; tneemann@gmail.com Treasurer: Chris Lutjemeyer; 402-269-7193; chris@stutheitimpl.com

Personnel

31 Vol.:

MAD(s): Otoe County MA

Equipment

Engines							
2	Type 1	Structura	al: 1,000 GPM, 300 gal. capacity, four crew members				
1	Type 2	Structural: 500 GPM, 300 gal. capacity, three crew members					
2	Type 6:	Wildland	1: 50 GPM, 150 gal. capacity, two crew members				
Tenders		(Tactical	Tenders: 4x4, 6x6, 8x8 all-wheel drive)				
2	T-2 (tact	ical):	250 GPM pump, 1,000 gallon capacity, 2 crew members				
1	S-3 (supp	port):	200 GPM pump, 1,000 gallon capacity, 1 crew member				
Other							
2	Equipme	ent trucks					

Equipment housed away from main barn? Yes: One Type 2 engine, one type S-3 tender, and one Type 6 engine are housed at our 2nd station in the village of Otoe.

Have you identified any areas in your district that you are more concerned about than others if a wildfire starts nearby? No

Bridges that won't support equipment weight: Yes. Numerous bridges on county roads have limited weight requirements that will not support our engines and tenders.

GIS layer & contact info: No

Greatest concerns: We have very few acres of grassland or timberland in our district. Most of the district is used for crops.

Rank:

- 4 Housing
- 2 Infrastructure
- 1 Bridge limits
- 3 Hydrants
- 5 Other water sources

Talmage Rural Fire – See listing in Johnson County

Unadilla Fire and Rescue

Counties: Otoe Street Address: 502 Main St. Mailing Address: PO Box 15, Unadilla, NE 68454 Dept. Phone: 402-828-4085; Dept. Email: unadillafire@windstream.net Chief: Steve Vodicka, 402-450-3411, unadillafire@windstream.net Ass't. Chief: Jonathan Vodicka, 402-430-5710, unadillafire@windstream.net Sec/Treas.: Tom Block, unadillafire@windstream.net

Personnel 23 Vol.:

23 **VOI.**:

MAD(s): Otoe Co. MA Other MA agreements: Lincoln Fire & Rescue for medical

Equipment

Engines1Other:Structural: 750 GPM, 1,000 gal. capacity, four crew membersTenders(Tactical Tenders: 4x4, 6x6, 8x8 all-wheel drive)1Other: (tactical):750 GPM pump, 2,000 gallon capacity, 2 crew membersOtherEquipment trucks: 2006 Chevy, 3500 weed truck, 300 gpm, 300 gal. capacity1Equipment trucks: 2003 Suburban, various utility equipment

Equipment housed away from main barn? Yes, hoses, utility vehicle

Have you identified any areas in your district that you are more concerned about than others if a wildfire starts nearby? "No" was checked, but the following issue was checked: Issues:

- ISS
- x Lack of water within effective distance

Bridges that won't support equipment weight: Yes, no details provided

GIS layer & contact info: No

Greatest concerns: Containment

Rank:

1 Bridge limits

Pawnee	County
--------	--------

Information from Pawnee Co. LEOP, Annex F:

PAWNEE COUNTY LEOP	ANNEX F
FIRE SERVICES	
PAWNEE CITY FIRE DEPARTMENT]
BURCHARD FIRE DEPARTMENT	CK FIRE DEPARTMENT
DuBOIS FIRE DEPARTMENT STEINAUE	R FIRE DEPARTMENT
SOUTHEAST MUTUAL AID ASSOCIATION	
STATE SUPPORT Emergency Support Functions # 4, 5, 10, Fire Suppression, Emergency Management, Environmental Quality Lead Agencies; State Fire Marshal	
Nebraska Emergency Management Agenc	у.
F-1	2020

AMBULANCE UNITS GRASS-WEED TRUCK KINDS/TYPES/ SPECIAL-TEAMS KINDS/TYPES SPECIAL EQUIPMENT RADIO-LOGICAL EQUIPMENT Yes / No FIRE DEPARTMENT PHONE TANKER PUMPER/ TANKER PUMPER AERIAL Pawnee City 911 2 2 3 1 yes 1 Burchard 911 1 1 1 yes Table Rock 911 1 1 2 1 yes DuBois 911 2 2 1 1 1 yes Steinauer 911 1 1 1 1 yes Pawnee County Ambulance Service is separate from the Fire Depts., although the units are housed in the various Fire Halls Nearest HAZMAT Response Team Beatrice Fire

PAWNEE COUNTY FIRE RESOURCES

2019

Ξ.

PAWNEE* COUNTY LEOP

ANNEX F

Survey Responses from Pawnee County Fire Departments:

Dubois Volunteer Fire Department

Counties: Pawnee, Richardson Street Address: Locust & Miner Chief: Scott Farwell; 402-335-0122; Highway50Fertilizer@gmail.com Ass't. Chief: Chet Korster; 402-335-0485

Personnel

23 Vol.: MAD(s): Southeast Nebraska, Nemaha Co. KS

Equipment

Engines			
2	Type 1	Structur	al: 1,000 GPM, 300 gal. capacity, four crew members
2	Type 5:	Wildland	d: 50 GPM, 400 gal. capacity, two crew members
1	Type 6:	Wildland	d: 50 GPM, 150 gal. capacity, two crew members
Tenders		(Tactical	Tenders: 4x4, 6x6, 8x8 all-wheel drive)
1	S-2 (supp	port):	200 GPM pump, 2,500 gallon capacity, 1 crew member
1	S-3 (supp	port):	200 GPM pump, 1,000 gallon capacity, 1 crew member
Equipmo	nt house	d away fr	m main harn? No

Equipment housed away from main barn? No

Have you identified any areas in your district that you are more concerned about than others if a wildfire starts nearby? Location1: Iron Horse Lake

Issues:

- x Difficult access
- x 1 way in/out
- x Lack of water within effective distance

Location2: Rural area in northern Nemaha County, Kansas

Issues:

- x Difficult access
- x Rough terrain
- x Lack of water within effective distance

Bridges that won't support equipment weight: Yes

GIS layer & contact info: No Greatest concerns: Water sources and manpower

Rank:

- 2 Housing
- 4 Infrastructure
- 3 Bridge limits
- 5 Hydrants
- 1 Other water sources

Elk Creek Volunteer Fire Department – See listing in Johnson County

Summerfield VFD Counties: Marshall County (KS) and Pawnee County (NE) Street Address: 211 Main St. Mailing Address: PO Box 122, Summerfield, KS 66541 Chief: Josh Jones; 785-713-2122, 785-713-1993; summerfieldfd@bluevalley.net Ass't. Chief: Keith Burge; 785-927-9044 Secretary: Mike Osterhaus; 785-713-1993 Treasurer: Mike Mathewson; 785-799-7666

<u>Personnel</u>

20 Vol.:

MAD(s): Liberty, Pawnee City, and Burchard – all in Nebraska

112 Southeast Nebraska Community Wildfire Protection Plan
August, 2020

 Equipment – Full equipment list available from department

 Engines
 2
 Other:
 140 GPM, 250 gal. capacity

 1
 Other:
 140 GPM, 750 gal. capacity

 1
 Other:
 750 GPM, 1,800 gal. capacity

 1
 Other:
 750 GPM, 1,800 gal. capacity

 1
 Other:
 100 GPM pump, 2,000 gallon capacity

 Equipment housed away from main barn? No
 No

Have you identified any areas in your district that you are more concerned about than others if a wildfire starts nearby? No

Bridges that won't support equipment weight: Multiple

GIS layer & contact info: No

Rank:

- 2 Housing
- 4 Infrastructure
- 1 Bridge limits
- 3 Hydrants
- 5 Other water sources

<u>Table Rock VFD</u> Counties: Pawnee Street Address: 201 Luzerne, Table Rock, NE 68447 Chief: Dennis Schaardt; 402-239-6700; denscountrymeats@yahoo.com

Ass't. Chief: Dan Cumro; 402-852-2468 Secretary: Kyle Rauner; 402-560-9217 Treasurer: Matt Schaardt; 402-335-7082

<u>Personnel</u>

25 Vol.:

MAD(s): Southeast Nebraska MA

<u>Equipment</u>

"Pumper, tanker, grass rig, grass rig, utility & grass"

Engines

Other

Type 1Structural: 1,000 GPM, 300 1800 gal. capacity, four two crew membersType 3Wildland: 150 250 GPM, 500 200 gal. capacity, three crew membersType 4: Wildland: 50 250 GPM, 750 250 gal. capacity, two crew members

1 Equipment trucks: 750/300 gal. & equipment

1 Other (Describe): Generator EMT diesel with "overload hts"??

Equipment housed away from main barn? No

Have you identified any areas in your district that you are more concerned about than others if a wildfire starts nearby? Location: Steinauer

Issues:

x Multiple structures

Bridges that won't support equipment weight: Yes; posted weight limits

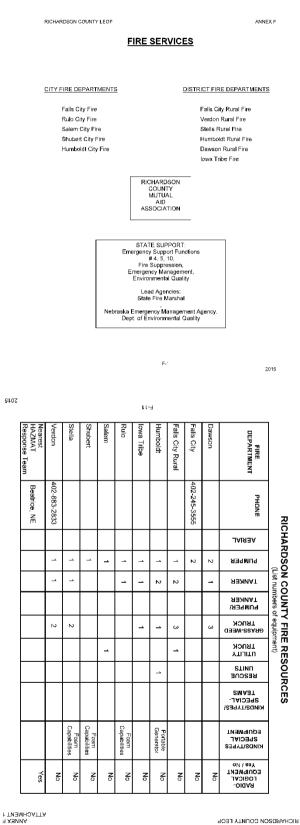
GIS layer & contact info: No

Rank:

- 1 Housing
- 2 Infrastructure
- 2 Bridge limits
- 1 Hydrants

Richardson County

Information from Richardson Co. LEOP, Annex F:



Survey Responses from Richardson County Fire Departments:

Dubois Volunteer Fire Department – See listing in Pawnee County

Falls City Municipal FireCounties: RichardsonStreet Address: 1820 Towle St.Mailing Address: 2307 Barada St., Falls City 68355Dept. Phone: 402-245-3555 Dept. Email: fcfd@sentco.netChief: Matt Beer; 402-245-0090Ass't. Chief: Vernon Wisdom; 402-801-0748Secretary: Trevor Wisdom; 402-801-1316Treasurer: Jim Hall; 402-245-1961

Personnel

19 Vol.:

- 0 **PT**:
- 0 FT:

MAD(s): Richardson County MA

<u>Equipment</u>

Engines

2 Structural: 1,250 GPM, 800 gal. capacity, two crew members

Other

1 Other (Describe): '65 platform aerial 1,000 gpm, 0 gal. tank, 2 crew members

Have you identified any areas in your district that you are more concerned about than others if a wildfire starts nearby? Yes

Location1: Industrial tract between 2 major railroads and no hydrant; Herzog Rail Service, 300 Fulton St.

Issues:

- x Multiple structures
- x Rough terrain
- x 1 way in/out
- x Lack of water within effective distance
- x Other: Approx. 2,000' to nearest hydrant west or cross over tracks to north, 1,000'

Location2: Brenner Airport Field, 3301 Business Parkway

Issues:

- x Multiple structures
- x 1 way in/out
- x Lack of water within effective distance No hydrant

Location3: Burbank Apts., 2708 Chase St.

Issues:

3 Multi-floor apartment complex units

Bridges that won't support equipment weight: No

GIS layer & contact info: No

Greatest concerns: Lack of manpower depending on time of year and, of course, wind.

Rank:

2 Housing

- 3 Infrastructure
- 4 Bridge limits
- 1 Hydrants
- 5 Other water sources

Verdon Rural VFD

Counties: Richardson Street Address: 301 Main St., Verdon 68457 Dept. Phone: 402-883-2833 Chief: Philip Hitchcock; 402-883-0399 Ass't. Chief: Howard Griffiths; 402-883-2288 Secretary: Brody Weinmann; 402-801-2288 Treasurer: Patrick Pagnano; 402-990-2872

<u>Personnel</u>

29 Vol.:

MAD(s): Richardson Co. MA

Equipment

Engines1Type 2Structural: 750 GPM, 750 gal. capacity, three crew membersOther24x4 pickups, 250 gpm: 1-300 gal., 1-200 gal.

1 Other (Describe): 3,000 gal. tanker, 400 gpm

Equipment housed away from main barn? No

Have you identified any areas in your district that you are more concerned about than others if a wildfire starts nearby? No

Bridges that won't support equipment weight: Yes, a lot of older bridges

GIS layer & contact info: RCEMA has started a limited map.

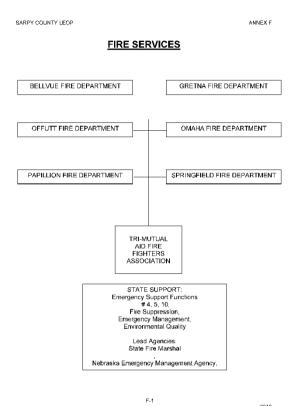
Greatest concerns: Water supply & daytime manpower

Rank:

- 1 Housing
- 2 Infrastructure
- 4 Bridge limits
- 3 Hydrants
- 5 Other water sources

Sarpy	Coun	ty
-------	------	----

Information from Sarpy Co. LEOP, Annex F:



2016

SARPY COUNTY LEOP

FIRE DEPARTMENT	PHONE	AERIAL	PUMPER	TANKER	PUMPER/ TANKER	GRASS-WEED TRUCK		RESCUE UNITS	KINDS/TYPES/ SPECIAL- TEAMS	KINDS/TYPES SPECIAL EQUIPMENT	RADIO- LOGICAL EQUIPMENT Yes / No
Bellevue	402-293-3153	3	4	0	2	4	3	6	HazMat	Mass Casualty, UAV Drone, Vehicle Stabilization	Yes
Gretna	402-332-3336	0	0	1	5	3	0	4	0	0	Yes
Offutt											
Omaha											
Papillion	402-339-8617	2	4	0	1	2		1	1	Confined Space, Trench. Ice, Rope, Grain Bin Rescue	Yes
Springfield	402-253-2600	0	2	2	0	1	0	2	0	Grain bi n , Ice rescue	Yes
Nearest HAZMAT Response Team											
Bellevue											
Omaha											

JSARPY COUNTY FIRE RESOURCES (List numbers of equipment)

Survey Responses from Sarpy County Fire Departments:

Gretna Fire Department

Counties: Sarpy Street Address: 11175 S 204th St. Mailing Address: PO Box 185, Gretna, NE 68028 Dept. Phone: 402-332-4828 Dept. Email: firechief@gretnafire.com Chief: Rod Buethe; 402-332-3336 Ext.1352; 402-332-4828; firechief@gretnafire.com

<u>Personnel</u>

60 Vol.:

MAD(s): Tri MA

<u>Equipment</u>

Lingines			
4	Type 1	Structural: 1,000 GPM,	300 gal. capacity, four crew members
1	Type 2	Structural: 500 GPM, 30	0 gal. capacity, three crew members
3	Type 6:	Wildland: 50 GPM, 150	gal. capacity, two crew members
Tenders		(Tactical Tenders: 4x4, 6	5x6, 8x8 all-wheel drive)
1	T-1 (tac	cal): 250 GPM pum	o, 2,000 gallon capacity, 2 crew members

Equipment housed away from main barn? No

Have you identified any areas in your district that you are more concerned about than others if a wildfire starts nearby? Yes

Location: Section of land east of I-80 and west of Hwy. 31 between Ruff Rd. and Fishery Rd. in Gretna. Issues:

- x Multiple structures
- x Difficult access
- x Rough terrain
- x Heavy fuels
- x Lack of water within effective distance

Bridges that won't support equipment weight: Yes, multiple bridges on county roads

GIS layer & contact info: No

Greatest concerns: Evacuation and containment

Rank:

- 1 Housing
- 5 Infrastructure
- 2 Bridge limits
- 3 Hydrants
- 4 Other water sources

Millard Suburban Fire District #1

Counties: Sarpy and Douglas Street/Mailing Address: 7010 S. 142nd St., Omaha, NE 38138 Dept. Phone: 402-444-3500 Dept. Email: None Chief: Kevin W. Edwards; 402-444-3500; 402-679-5452; kevinedwards@prfd.omhcoxmail.com (See Comments Section)

Personnel (See Comments Section)

MAD(s): Tri Mutual Aid (Douglas/Washington/Sarpy Counties)

118 Southeast Nebraska Community Wildfire Protection Plan ■ August, 2020

Equipment (See Comments Section)

Have you identified any areas in your district that you are more concerned about than others if a wildfire starts nearby? Location1: 204th & Giles, NW of intersection

Issues:

- x Difficult access
- x Rough terrain
- x 1 way in/out
- x Lack of water within effective distance

Location2: Chalco Recreation Area, roughly 154th & Giles to 168th & Cornhusker; NRD damsite **Issues**:

- x Difficult access
- x Rough terrain
- x Heavy fuels
- x Lack of water within effective distance

Bridges that won't support equipment weight: Yes: 180th & Giles, to the west

GIS layer & contact info: No

Greatest concerns: Getting personnel, apparatus, water to the area

Rank:

- 1 Housing
- 4 Infrastructure
- 3 Bridge limits
- 2 Hydrants
- 5 Other water sources

Comments: The district is situated in both Douglas and Sarpy Counties. Fire protection here is provided through a comprehensive interlocal agreement with the City of Omaha; thus the Millard personnel and apparatus are included with the Omaha Fire inventories and are entered as zeroes in this survey to avoid duplication. (*Ed. note: Omaha and Douglas County are included in the Missouri River East CWPP Region.*)

The Millard District serves an area of approximately 17 square miles and a population of about 32,000. We are serviced primarily from Omaha Fire Stations 65, 63, 56, 77, and 78. Each location includes pumper/tenders with 1,000 gallon water tanks and 2,500 gpm pumps. There are also three weed trucks with 250 gallon tanks and 300 gpm pumps. All apparatus is owned by Omaha Fire and staffed with Omaha firefighters.

The areas noted above with wildland concerns are all first alarm responses from Omaha Fire and should be included in their areas of concern as well. If a large wildland fire were to occur in our jurisdiction it would be responded to first by Omaha. They would then use mutual aid from the Tri MA District as needed to combat the fire. We have had several large wildland fires on the NRD Damsite at 154th and Giles Rd., and have been able to put them out using Omaha Fire and Gretna Fire.

Papillion Fire Counties: Sarpy Street/Mailing Address: 10727 Chandler Rd., La Vista, NE 68128 Dept. Phone: 402-339-8611 Chief: Bill Bowes; 402-339-8611; bbowes@papillion.org Ass't. Chief: Jeff Jones; 402-829-1395; jjones@papillion.org Secretary: Diane Carlson; 402-339-8617; dcarlson@papillion.org

Personnel

61 FT

MAD(s): Tri MA

Other MA agreements: Bellevue FD

Equipment

Engines

- 2 Type 1 Structural: 1,000 GPM, 300 gal. capacity, four crew members
- 1 Type 2 Structural: 500 GPM, 300 gal. capacity, three crew members
- 1 Type 6: Wildland: 50 GPM, 150 gal. capacity, two crew members

Equipment housed away from main barn? No

Have you identified any areas in your district that you are more concerned about than others if a wildfire starts nearby? No

Bridges that won't support equipment weight: Yes. Several private bridges over creeks and drainageways.

GIS layer & contact info: Yes. Eric Herbert; 402-593-2274; eric@sarpy.com

Greatest concerns: Lack of off-road resources; water supply

Rank:

- 4 Housing
- 5 Infrastructure
- 3 Bridge limits
- 1 Hydrants
- 2 Other water sources

Springfield Fire Department

Counties: Sarpy

Street Address: 505 S. 1st St. Mailing Address: PO Box 306, Springfield, NE 68059 Dept. Phone: 402-253-2600 Dept. Email: svfdne911@gmail.com Chief: Bob Engberg; 402-616-6506; bobengberg@yahoo.com Ass't. Chief: Chad Zimmerman; 402-306-0331; chad.zimmerman@safety-kleen.com Secretary: Susie Engberg; 402-490-4975; susanmarie911@yahoo.com Treasurer: Chris Noda; 402-216-8963; nodapt@hotmail.com

Personnel

28 Vol.:

MAD(s): Tri-Mutual Aid Association

Equipment

Engines3Type 13Type 15Structural: 1,000 GPM, 300 gal. capacity, four crew members7(Tactical Tenders: 4x4, 6x6, 8x8 all-wheel drive)2T-1 (tactical):2250 GPM pump, 2,000 gallon capacity, 2 crew members

Equipment housed away from main barn? No

Have you identified any areas in your district that you are more concerned about than others if a wildfire starts nearby? Yes

Location1: Meadow Oaks subdivision Issues:

x Multiple structures

120 Southeast Nebraska Community Wildfire Protection Plan August, 2020

- x Rough terrain
- x Heavy fuels

Location2: Little Prairie subdivision, 192nd and Cornish Rd. in Sarpy County

Issues:

- x Multiple structures
- x Difficult access
- x 1 way in/out
- x Heavy fuels
- x Lack of water within effective distance

Bridges that won't support equipment weight: No

GIS layer & contact info: Yes, John Prince, 402-593-4374, jprince@sarpy.com

Greatest concerns: The number of rural acreages and high valuation homes with limited access and subdivisions with no water supply.

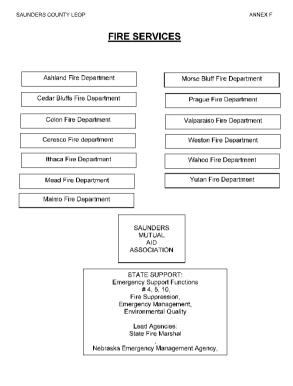
Rank:

- 1 Housing
- 4 Infrastructure
- 5 Bridge limits
- 2 Hydrants

<u>US Army Corps of Engineers, Missouri River Project Office</u> – *This is a not a fire department; they provided partner information as a courtesy. See listing under Lancaster County.*

Saunders County

Information from Saunders Co. LEOP, Annex F:



2019

SAUNDERS COUNTY LEOP

KINDS/TYPE S SPECIAL EQUIPMENT RADIO-LOGICAL EQUIPMENT Yes / No KINDS/TYPE S/ SPECIAL-TEAMS FIRE DEPARTMENT DEPT. PHONE PUMPER GRASS-WEED TRUCK RESCUE AERIAL TANKER Yes econtamina ion Trailer 3 Type III 944-7004 1 Type I 1Type II Ashland 1 ⊤уре ∃ Type I 1 Polaris ATV 2 Type Yes 1 Type I1Type I Cedar Bluffs 628-5495 2 Type II 1Type 2 Type I 1 Yes 1 Type 2 Type I 1 Type III Ceresco 665-2227 1 Type II 2 Туре I 1 Yes 1 Type 1 2 Type I 1 Colon 647-4455 1 Type II Yes Ithaca 623-4494 1 Type II 1 Type I 2 Type I Yes 1 Type I 1 Type II Malmo 642-5271 2 Туре | Туре 1 Trailer mounted generator Yes 3 Type II 1Type II 1 Type ⊤уре Ш Mead 624-3610 1 Type I Yes 1 Type Ⅲ Morse Bluff 666-5583 1 Type II 1⊤ype II 1 Yes 1 Type I Type Prague 663-4844 1 Туре I 2 Type II 1 Yes 2 Type Туре Ш Valparaiso 441-7253 1 Type II 3 Type II 1 Yes 1 Type I 2 Type II 2 Type III Type III Type Wahoo 443-1520 Dive Team 2 Type II 1 Yes Weston 642-5359 1 Туре I 1 Type II 1 1 Type III 2 Type Dive Team/ Trailer 625-2273 Yutan 1 Type I 1 ⊤ype I

SAUNDERS COUNTY FIRE RESOURCES

F-1

Survey Responses from Saunders County Fire Departments:

Ashland Volunteer Fire Department – See listing in Cass County

<u>Mead VFD</u> Counties: Saunders Street Address: 220 E. 4th St. Mailing Address: PO Box 52, Mead, NE 68041 Dept. Phone: 402-624-3610 Chief: Nick Raver; 402-443-9688; nraver@live.com Ass't. Chief: Lee Daniels; 402-650-3616, 402-238-6461; leedaniels@nmccat.com Secretary: Adam Miller; 402-480-4532; adam@milrr.com Treasurer: George Robertson; 402-277-6494; georob@windstream.net

<u>Personnel</u>

30 Vol.

MAD(s): Southeast

Other MA agreements: Automatic mutual aid with Yutan Fire Department on any wrecks or fire calls.

<u>Equipment</u>

Engines1Type 1Structural: 1,000 GPM, 300 gal. capacity, four crew members1Type 5:Wildland: 50 GPM, 400 gal. capacity, two crew members1Totical Tenders: 4x4, 6x6, 8x8 all-wheel drive)1T-1 (tactical):250 GPM pump, 2,000 gallon capacity, 2 crew members0ther2Equipment trucks: HEMTT – 8WD – 3,000 gal.; Tactical – 250 gpm, 2cEquipment housed away from main barn? No

Have you identified any areas in your district that you are more concerned about than others if a wildfire starts nearby? Yes

Location1: Village of Mead, CR 10 & Hwy. 92, Saunders Co. Issues:

- x Multiple structures
- x Other: 600 residents

Location2: National Guard training facility, CR J & CR 8, Mead, NE

Issues:

- x Multiple structures
- x Difficult access

x Other: Many occupants

Location3: Joyce Circle, Village of Mead

Location4: Ethanol plant south of Mead

Bridges that won't support equipment weight: Yes

GIS layer & contact info: No

Greatest concerns: People safety and structures

Rank:

- 1 Housing
- 2 Infrastructure
- 3 Bridge limits
- 4 Hydrants
- 5 Other water sources

Weston Fire

Counties: Saunders

Street Address: 255 N. Elm Mailing Address: PO Box 14, Weston 68070 Chief: Bruce Arp; 402-432-9813, 402-642-1160; barp@westonfire.com Ass't. Chief: Ryan Pokorny; 402-277-0200; ryanpokorny77@gmail.com Sec/Treas.: Rich Virgil; 402-480-3071; ogleman73@gmail.com

Personnel

32 Vol.: MAD(s): Saunders County MA

<u>Equipment</u>

Engines	5	
1	Type 1 S	tructural: 1,000 GPM, 300 gal. capacity, four crew members
1	Type 6: V	/ildland: 50 GPM, 150 gal. capacity, two crew members
Tender	s (Factical Tenders: 4x4, 6x6, 8x8 all-wheel drive)
1	T-1 (tactic	al): 250 GPM pump, 2,000 gallon capacity, 2 crew members
1	S-3 (suppo	rt): 200 GPM pump, 1,000 gallon capacity, 1 crew member
Other		
1	Equipmen	t trucks

Equipment housed away from main barn? No

Have you identified any areas in your district that you are more concerned about than others if a wildfire starts nearby? No; identified the village of Weston as at-risk due to multiple structures, high home density, and infrastructure Location: Village of Weston

Issues:

Multiple structures Other: High home density; infrastructure

Bridges that won't support equipment weight: Unsure GIS layer & contact info: No

Greatest concerns: Lack of personnel and equipment availability depending on time of day

Rank:

- 1 Housing
- 2 Infrastructure
- 3 Bridge limits
- 5 Hydrants
- 4 Other water sources

Yutan Fire Department

Counties: Saunders Street Address: 401 1st St. Mailing Address: PO Box 129, Yutan 68073 Dept. Phone: 402-625-2273 Dept. Email: chief@yutanvfd.org Chief: Donald Dooley; 402-625-2273. 402-676-0329; chief@yutanvfd.org Ass't. Chief: Matt Thompson; assistantchief@yutanvfd.org Secretary: Brian Lastovica; secretary@yutanvfd.org Treasurer: Bill Lastovica; treasurer@yutanvfd.org

<u>Personnel</u>

29 Vol. MAD(s): Saunders Co. MA, Tri MA

124 Southeast Nebraska Community Wildfire Protection Plan August, 2020

Equipment

Engines						
2	Type 1 Structural: 1,000 GPM, 300 gal. capacity, four crew members					
1	Type 5: Wildland: 50 GPM, 400 gal. capacity, two crew members					
1	Type 6: Wildland: 50 GPM, 150 gal. capacity, two crew members					
Tenders	(Tactical Tenders: 4x4, 6x6, 8x8 all-wheel drive)					
1	S-3 (support): 200 GPM pump, 1,000 gallon capacity, 1 crew member					
Other						
1	Equipment trucks: Heavy rescue/dive					
	Other (Describe): 2 Medic units, 1 command vehicle, 1 boat					

Equipment housed away from main barn? No

Have you identified any areas in your district that you are more concerned about than others if a wildfire starts nearby? Yes

Location1: Wind chimes/Uphill Rd.: Hwy 92/Platte River north side (Shamrock Blvd.); Co. Rd. N & Co. Rd. 4, south side. **Issues**:

Multiple structures Difficult access Rough terrain 1 way in/out Heavy fuels Lack of water within effective distance

Location2: County Road T, east of County Road 7

Issues:

Multiple structures Difficult access 1 way in/out Heavy fuels Lack of water within effective distance

Location3: There are several developments with a single road in and out

Issues: 1 way in/out

Bridges that won't support equipment weight: Yes. There are multiple bridges in the county and in our jurisdiction.

GIS layer & contact info: No

Greatest concerns: Protecting structures & lives

Rank:

- 5 Housing
- 2 Infrastructure
- 4 Bridge limits
- 3 Hydrants
- 1 Other water sources

Information from

waru CO. LE	EOP, Ai	nnex	F:								
		SEWARE	COUNTY L	EOP					ANN	IEX F	
					<u>FIRE</u>	SERV	ICEŞ				
				г	051045				1		
				L	SEVVA	RD FIRE D	EPARTN	1ENI			
		MI	LFORD FI	RE DEPAR	TMENT			BEAVE	R CROSSING FIR	E	
			BEE FIRE	DEPARTN	MENT		C	ORDOVA	FIRE DEPARTM	ENT	
		GA	RLAND FI	RE DEPAR	RTMENT		G		FIRE DEPARTM		
			DEP	NT DALE F ARTMENT				D	LEHURST FIRE		
		TA	MORA FIR	E DEPART				UTICA	IRE DEPARTME		
						WARD CC MUTUA AID ASSOCIAT	L				
				[ATE SUPP					
					Emerger Fi	1 cy Suppo # 4, 5, 1 re Suppres	rt Functio 0, Ision.				
					Envi	ency Man ironmental .ead Agend	Quality				
				Nebr	Sti raska Emer	ate Fire Ma	ushal	it Agency			
						F-1				5019	
						F-1				2019	
		S	EWA	RDC	OUNT		RE R	ESO	URCES	2019	
		s	EWA	RD C	ουνι		RE R	ESO		2019	
FIRE DEPARTMENT	PHONE	SS AERIAL		RD C				ESO UNITS	URCES		RADIO- LOGICAL EQUIPMENT Y65 / NO
				TANKER 1:3000		TY FIF				EQUIPMENT JAWS	RADIO. LOUISICAL EQUIPRIST Yes / No
DEPARTMENT			Р U МРЕЯ 1:1250	TANKER	PUMPER/ TANKER	Y FIF WEED TRUCK			URCES	EQUIPMENT SPECIAL JAWS Thermal Camera	
DEPARTMENT	641-1476		Римрея 1:1250 1:1200 1:750	TANKER 1:3000 1:1800 1:2800 1:4000	PUMPER/ TANKER	Y FIF WEED TRUCK			URCES	EQUIPMENT SPECIAL JAWS Thermal	YES
DEPARTMENT BEAVER CROSSING BEE	641-1 47 6 643-9777		Римрея 1:1250 1:1200 1:750	TANKER 1:3000 1:1800 1:2800 1:4000 1:1500	PUMPER/ TANKER	TRUCK GRASS 1:300			URCES	EUSPECIAL SPECIAL JAWS Thermal Camera Airbags Mobile Air Cascade Jaws Light	YES YES
DEPARTMENT BEAVER CROSSING BEE CORDOVA	641-1476 643-9777 576-3801		Римред 1:1250 1:1200 1:750 2:1000 2:1250	TANKER 1:3000 1:1800 1:2800 1:4000 1:1500	TANKER	TRUCK GRASS 1:300				Received a second and a second	YES YES YES YES
DEPARTMENT BEAVER CROSSING BEE CORDOVA GARLAND	641-1476 643-9777 576-3801	AERIAL	Римред 1:1250 1:1200 1:750 2:1000 2:1250	TANKER 1:3000 1:1800 1:2800 1:4000 1:1500 1:2000	TANKER	TY FIF TRUCK CAN 1:300 2:250 2:300 1:250 1:250				Record And Antonio Specific Antonio Specific Antonio Specific Antonio Specific Antonio	YES YES YES YES
DEPARTMENT BEAVER CROSSING BEE CORDOVA GARLAND GOEHNER	641-1476 643-9777 576-3801 588-2650	AERIAL	Р 1:1250 1:1200 1:750 2:1250 1:1000 1:750	TANKER 1:3000 1:1800 1:2800 1:4000 1:1500 1:2000	TANKER 1:2600	Y FIF RUCK 6843 1:300 2:250 2:300 1:250				EUSPECIAL SPECIAL SPECIAL SPECIAL SPECIAL SPECIAL Camera Airbags Mobile Air Cascade Jaws Light tower JAWS JAws, Air Bag, Thermal Camera, Bin Rescue	YES YES YES YES YES YES
DEPARTMENT BEAVER CROSSING BEE CORDOVA GARLAND GOEHNER MILFORD	641-1476 643-9777 576-3801 588-2650	AERIAL 1@50'	1:1250 1:1200 1:750 2:1000 2:1250 1:1000 1:750 1:1000	1:3000 1:1800 1:2800 1:2800 1:1500 1:2000 1:2000	TANKER 1:2600	TRUCK WEAK 11:300 2:250 1:250 1:250 1:250 3 2:250		UNITS 2		SPECTORE SPECTORE JAWS JAWS Thermal Camera Airbags Mobile Air Cascade Jaws Jaws, Air Bag, Thermal Camera, Bin Rescue Cascade Comerason	YES YES YES YES YES YES YES
DEPARTMENT BEAVER CROSSING BEE CORDOVA GARLAND GOEHNER MILFORD PLEASANT DALE	641-1476 643-9777 576-3801 588-2650 761-2876	AERIAL 1@50'	PUMPER 1:1250 1:1200 1:750 2:1250 1:1000 1:750 1:1250 1 1:250 1 2:1000	1:3000 1:1800 1:2800 1:2800 1:2000 1:2000 1:2000 1:2000	TANKER 1:2600 1:3000	TRUCK FIF		UNITS 2	URCES ESS SPECIAL- ROPERESCUE TEAM	Antipage Street	YES YES YES YES YES YES YES YES
DEPARTMENT BEAVER CROSSING BEE CORDOVA GARLAND GOEHNER MILFORD PLEASANT DALE SEWARD	641-1476 643-9777 576-3801 588-2650 761-2876	AERIAL 1@50'	2:1250 1:1200 2:1250 1:1000 1:1000 1:1250 1:1250 1:1250 1:1250	1:3000 1:1800 1:2800 1:2800 1:2000 1:2000 1:2000 1:2000 1:2000	TANKER 1:2600 1:3000	Y FIF R R R R R R R R 1:300 1:300 2:250 1:250 1:250 1:250 3:2:250 3:2:250		UNITS 2		SPECTORE SPECTORE JAWS JAWS Thermal Camera Airbags Mobile Air Cascade Jaws Jaws, Air Bag, Thermal Camera, Bin Rescue Cascade Comerason	YES YES YES YES YES YES YES

Survey Responses from Seward County Fire Departments:

Cordova Vol. Fire Department

Counties: Seward, York Street Address: 300 Hector St. Mailing Address: PO Box 163, Cordova, NE 68330 Chief: Travis Due, 402-641-7756 Ass't. Chief: Paul Jurgensen; 402-641-7120; pauljurg@icloud.com Sec/Treas.: Lance Larsen; 402-641-1348; lance@larsensauctions.com

<u>Personnel</u>

30 Vol.:

MAD(s): Seward Co. MA Other MA agreements: Friend Fire Dept., Exeter Fire Dept.

<u>Equipment</u>

Engines3Type 1 Structural: 1,000 GPM, 300 gal. capacity, four crew members7enders(Tactical Tenders: 4x4, 6x6, 8x8 all-wheel drive)1T-2 (tactical):250 GPM pump, 1,000 gallon capacity, 2 crew members1S-1 (support):300 GPM pump, 4,000 gallon capacity, 1 crew member

Equipment housed away from main barn? No

Have you identified any areas in your district that you are more concerned about than others if a wildfire starts nearby? No

Bridges that won't support equipment weight: Yes. In our district there are some bridges that we cannot cross with all of our equipment.

GIS layer & contact info: No

Greatest concerns: Loss of life, loss of structures

Rank:

- 5 Housing
- 4 Infrastructure
- 3 Bridge limits
- 1 Hydrants
- 2 Other water sources

Tamora Volunteer Fire Department

Counties: Seward Street Address: 420 Chapman Ave., Seward, NE 68434 Mailing Address: 1710 Plainview Ave., Seward, NE 68434 Chief: Robert Viger; 402-643-5263; 402-646-8951; bfirerescue@yahoo.com Ass't. Chief: Chad King; 402-641-8559; sil882500@hotmail.com Secretary: Kristin Meredith; 402-803-2780, 402-310-9339; meredithkristinr@gmail.com Treasurer:Tim Classen; 402-920-2780, 402-803-8531; classenfire@yahoo.com

<u>Personnel</u>

24 Vol.:

MAD(s): Seward Co. MA

Equipment

Engines

1Type 1 Structural: 1,000 GPM, 300 gal. capacity, four crew members1Type 6: Wildland: 50 GPM, 150 gal. capacity, two crew members1*(Tactical Tenders: 4x4, 6x6, 8x8 all-wheel drive)*1T-1 (tactical):250 GPM pump, 2,000 gallon capacity, 2 crew members1S-2 (support):??? GPM pump, 2,500 gallon capacity, 1 crew memberOther

1 Equipment trucks

Equipment housed away from main barn? No

Have you identified any areas in your district that you are more concerned about than others if a wildfire starts nearby? Yes

Location: Village of Tamora. South side of village is adjacent to 140 acres of grassland. A fire with a south wind would push it into town, threatening structures.

- Issues:
- x Multiple structures
- x Heavy fuels
- x Lack of water within effective distance

Bridges that won't support equipment weight: Yes, numerous light tonnage bridges

GIS layer & contact info: No

Rank:

- 3 Housing
- 5 Infrastructure
- 4 Bridge limits
- 1 **Hydrants** have none
- 2 Other water sources

Ulysses Vol. Fire Department – See listing in Butler County

<u>US Army Corps of Engineers, Missouri River Project Office</u> – *This is a not a fire department; they provided partner information as a courtesy. See listing under Lancaster County.*

Appendix G

Fire Department Survey and Distribution List

Fire Department Survey

Distributed to all departments in the CWPP Region 10/18/2019

Nebraska Fire Department Survey

Contact Informat	tion:		
Department Name		County(s)	
Street Address		Mailing Address	
Dept. Phone		Dept. Email	
Chief Name:			Best Phone
Email:			Alt. Phone
Assistant Chief Name:			Best Phone
Email:			Alt. Phone
Secretary Name:			Best Phone
Email:			Alt. Phone
Treasurer Name:			Best Phone
Email:			Alt. Phone
Personnel:			
Number	Туре		
	Volunteer		
	Part-time		
	Full-time		
What Mutual Aid	District(s) is your dep	partment in?	

If you have mutual aid agreements outside of formal MA districts please name the departments:

Equipmer	nt:	
Engines		(Fill in number of each type of equipment below)
Number	Туре	Description
	Type 1	Structural: 1,000 GPM, 300 gal. capacity, four crew members
	Туре 2	Structural: 500 GPM, 300 gal. capacity, three crew members
	Туре 3	Wildland: 150 GPM, 500 gal. capacity, three crew members
	Туре 4	Wildland: 50 GPM, 750 gal. capacity, two crew members
	Туре 5	Wildland: 50 GPM, 400 gal. capacity, two crew members
	Туре 6	Wildland: 50 GPM, 150 gal. capacity, two crew members
	Туре 7	Wildland: 10 GPM, 50 gal. capacity, two crew members
Tenders	(see below)	Definition: Tactical Tenders: 4x4, 6x6, 8x8 all-wheel drive
Number	Туре	Description
	T-1 (tactical)	250 GPM pump, 2,000 gallon capacity, 2 crew members
	T-2 (tactical)	250 GPM pump, 1,000 gallon capacity, 2 crew members
	S-1 (support)	300 GPM pump, 4,000 gallon capacity, 1 crew member
	S-2 (support)	200 GPM pump, 2,500 gallon capacity, 1 crew member
	S-3 (support)	200 GPM pump, 1,000 gallon capacity, 1 crew member
Other		
Number	Туре	
	Equipment trucks	
	Other (Describe):	
	Road Dept. Equipment (describe)	
Yes/No (Circle)	ls any equipment housed away from the main fire barn?	Describe:

Have you identified any areas in your district that you are more concerned about than others if a wildfire starts nearby? $\ \square$ Yes $\ \square$ No
If yes, please describe where and why:
Township Range Section Local Name:
Location Description:
Issues (check all that apply):
Multiple Structures
Difficult Access
Rough Terrain
□ One way in and out
Heavy fuels
□ Lack of water within effective distance
Other (specify):
Additional areas:
Township Range Section Local Name:
Location Description:
Issues (check all that apply):
Multiple Structures
Difficult Access
Rough Terrain
One way in and out
Heavy fuels
□ Lack of water within effective distance
Other (specify):

Are there bridges in your jurisdiction that won't support equipment weight? \Box Yes \Box No If yes, please describe:
Are there other areas in your jurisdiction with high home density, infrastructure or other resources at high risk, or populated areas with one way in/out? If yes, please describe:
What are your greatest concerns if a wildfire were to start in or enter your jurisdiction?
Does your jurisdiction have GIS layer(s) that show housing, infrastructure, bridge limits, hydrants and other water sources (other than the county assessor's GIS information)? \Box Yes \Box No
If yes, please provide contact information:
Name:
Phone: Email:
Which of these is of greatest concern in your jurisdiction? (Please rank 1 to 5 with 1 being most important)
Housing
Infrastructure
Bridge limits
Hydrants
Other water sources
Is there anything else you think we should know?
Thank you for providing this information.
Please email a scan of the completed form to <u>sbenson4@unl.edu</u> or mail a hard copy to:
Nebraska Forest Service (Attn: Sandy Benson) PO Box 0815

PO Box 0815 Lincoln, NE 68583-0815

Fire Department Survey Distribution List

Abie	Eagle-Alvo	Peru
Adams	Elk Creek	Pickrell
Ashland	Elmwood	Plattsmouth
Auburn	Falls City Rural	Pleasant Dale
Avoca	Falls City Municipal	Prague
Barneston	Filley	Raymond
Beatrice Rural	Firth	Rising City
Beatrice City	Garland	Seward
Beaver Crossing	Goehner	Shubert
Bee	Greenwood	Southeast
Bellevue	Gresham	Southwest
Bellwood	Gretna	Springfield
Bennet	Hallam	Staplehurst
Blue Springs	Hickman	Steinauer
Brainard	Humboldt	Stella
Brock-Julian	Ithaca	Sterling
Bruno	Johnson	Summerfield
Burchard	Lincoln	Syracuse
Burr	Linwood	Table Rock
Cedar Bluffs	Louisville	Talmage
	Malcolm	Tamora
Ceresco	Malmo	Tecumseh
Clatonia Colon	Mead	
	Milford	Ulysses Unadilla
Cook		
Cordova	Millard	Union
Cortland	Morse Bluff	Utica
Crete	Murdock	Valparaiso
David City	Murray	Verdon
Dawson	Nebraska City	Wahoo
DeWitt	Nehawka	Waverly
Diller	Nemaha	Weeping Water
Douglas	Odell	Weston
Dubois	Palmyra	Wymore
Dunbar	Papillion/La Vista	Yutan
Dwight	Pawnee City	

Appendix H

Public Engagement

This section includes outreach documents, media releases, and stakeholders list

Outreach Documents

County Boards

(sent via e-mail 9/30/2019)

To: County Boards cc: Emergency Managers From: Sandy Benson, Nebraska Forest Service Subject line: Community Wildfire Protection Plan Steering Committee Designation - Please respond! Attachments (3): Background Info for County Boards; Statewide CWPP Map; SECWPP Overview

(Note to County Clerks: Please include this as an agenda item for your next county board meeting. Please print this email and the attached background document and maps for board members. <u>Please let me know via reply to this email the date</u> of the meeting that will include this agenda item. Thank you!)

County Boards:

My name is Sandy Benson, and I am a fuels management specialist with the Nebraska Forest Service (NFS). I work with communities and landowners in wildfire preparation efforts throughout the state. The NFS is developing Community Wildfire Protection Plans (CWPPs) statewide to help obtain funding for wildfire mitigation, maximize safety, bolster communications between local and state resources, and help communities understand the evolving role fire plays in Nebraska's landscape. Landowners in counties that have a CWPP in place are eligible to apply for a fuels reduction costshare program that helps defray the costs of protecting structures and emergency access routes from wildfire.

Your county is in the Southeast Nebraska regional planning area, and <u>we invite you to designate an individual to</u> <u>participate on the steering committee to help identify local issues important to your citizens</u>. Some counties have designated emergency management staff. Others have selected fire department personnel or others with expertise in wildfire response. Due to the large size of the planning area and everyone's busy schedules, no travel will be required, and we estimate a maximum of four hours of committee members' time will be needed over the course of the entire planning process, which should take a year or less. Committee work is designed to occur via teleconference and email.

The attached document explains the details of this process. County boards will be invited to review and provide feedback on the draft plan. When it is finalized, county boards will have an opportunity to adopt it.

It is important that local officials are aware of the planning process and we welcome your county's participation. Most county boards are pleased to learn that there is <u>no cost</u> associated with CWPP preparation. The primary reasons for having a CWPP are:

- Create a wildfire-specific resource that coordinates with the local emergency plan and neighboring plans
- Lands within CWPP regions are eligible for cost-share funding

If you have questions, please contact me at 402-684-2290 or <u>sbenson4@unl.edu</u>. If you would like to speak to me by phone during your board meeting, please let me know the date and time so I can be available.

Thank you!

*** Attachment:

Community Wildfire Protection Plans

The Nebraska Forest Service (NFS) is in the early stages of preparing a **Community Wildfire Protection Plan (CWPP)** for southeast Nebraska, which includes your county. This plan is a wildfire-specific resource that coordinates with local emergency plans and allows local landowners and others to apply for federal and state cost-share funds for vegetative fuels reduction and other hazard mitigation efforts within the CWPP region. There is no cost to counties.

136 Southeast Nebraska Community Wildfire Protection Plan ■ August, 2020

What is a CWPP?

A CWPP is one of the most successful tools for addressing the challenges and responsibilities that arise from living in a wildfire-prone environment. CWPPs specifically define wildfire risk areas within and adjacent to communities, the measures necessary to mitigate those risks, and a plan of action to implement these measures.

The collaborative CWPP process is effective in maximizing coordination and communication between emergency response agencies and the community. Developing a CWPP helps clarify priorities to protect life, property, infrastructure, and valued resources. Protecting communities and resources from wildfire is a team effort that cannot be accomplished by any one person or entity.

The CWPP works in conjunction with your local emergency operations plan. It specifically addresses wildfire concerns including risk assessment, critical infrastructure, and preparedness. It also recommends an action plan to increase the overall safety and effectiveness of wildfire protection planning within your community. Local officials collaborate with planners to establish a steering committee to guide the process.

Some background

After the large wildfires in 2012, the state legislature passed the Wildfire Control Act of 2013, which provided funding for single-engine air tanker bases, cost share for hazardous fuels reduction, and expansion of programs to provide volunteer fire districts with more fire suppression equipment. As these programs were implemented, the Nebraska Forest Service realized there were very few Community Wildfire Protection Plans in place across the state. CWPPs are needed for an area to qualify for many wildfire-related grants and cost-share programs.

The NFS prepared CWPPs for the Pine Ridge, North Central, Loess Canyons, Wildcat Hills, and Missouri River Northeast. Now we are preparing CWPPs for the Southeast Nebraska, Western Sandhills, Central Sandhills, Southwest, and Central Platte areas.

Why should we have a CWPP?

- Past wildfires throughout Nebraska have presented many challenges and issues
- A CWPP is a mitigation and preparedness plan to reduce wildfire risk
- It establishes a collaborative relationship among entities BEFORE a fire occurs
- It develops a pre-attack plan to maximize firefighter readiness and safety
- It increases grant application success by documenting wildfire planning and projects
- Fuels reduction grant funds are only available for areas that have a CWPP in place

Community benefits

- Define planning boundaries that address local concerns
- Identify and prioritize areas for hazardous fuel reduction treatments
- Recommend treatment methods
- Strengthen local efforts to reduce structural ignitability
- Enhance emergency management and communication
- Foster public education/action to reduce wildfire risk

How much does it cost?

The Nebraska Forest Service is covering the costs associated with preparing the CWPP. Counties will not be asked for monetary contributions.

How does it work?

The first step is to put together a steering committee to guide the process and ensure that local issues are front and center in developing the plan. Because of the geographic distances involved, the steering committee will meet via conference call, and only as needed. It would be helpful if your county would recommend a local representative to serve on the committee. The committee will define the priority areas, specify topics and issues important to local emergency responders, and provide general guidance as the plan is prepared.

Once we have gathered the information, we will prepare a draft plan for review, incorporate edits and changes, then finalize the plan and make it available to all. This process usually takes a year or less. Counties are invited to sign the plans, which will be updated as needed.

It is important that local officials participate in this planning effort to ensure it addresses unique local considerations. Please share this memo with your emergency planning staff, sheriff, and others who may wish to participate. We will also invite fire departments to participate.

Please recommend individuals who may be willing to serve on the CWPP steering committee. Participation does <u>not</u> require a hefty time commitment, and it ensures local input and guidance for the planning process.

Please email steering committee recommendations to <u>sbenson4@unl.edu</u> or call Sandy Benson at 402-684-2290.

Fire Departments

(This was sent via e-mail 10/18/2019 along with the survey in Appendix G)
To: Fire Departments
cc: Emergency Managers
From: Sandy Benson, Nebraska Forest Service
Subject line: Fire Dept. Info - Community Wildfire Protection Plan - Please respond!

Attachments: VFD Survey, Background Info for VFDs, Map of NFS CWPP areas

My name is Sandy Benson, and I am a fuels management specialist with the Nebraska Forest Service (NFS). I work with communities and landowners in wildfire preparation efforts throughout the state. The NFS is developing Community Wildfire Protection Plans (CWPPs) statewide to help obtain funding for wildfire mitigation, maximize safety, bolster communications between local and state resources, and help communities understand the evolving role fire plays in Nebraska's landscape. Landowners in counties that have a CWPP in place are eligible to apply for a fuels reduction costshare program that helps defray the costs of protecting structures and emergency access routes from wildfire.

The attached background information provides details about the function of Community Wildfire Protection Plans. The primary reasons for having a CWPP are:

- Create a wildfire-specific resource that coordinates with the local emergency plan and neighboring plans
- CWPP regions are eligible for wildfire mitigation cost-share funding

Your fire district is all or partially within the Southeast Nebraska regional planning area – see attached map. Your participation will help identify local issues important to your fire department and help guide the planning efforts.

Please fill out and return the attached questionnaire as soon as possible, to ensure that the CWPP will contain the most current information available. Completed questionnaires can be scanned and sent to me via a reply to this email, or returned by regular mail to the address shown on the last page of the form. Feel free to email <u>sbenson4@unl.edu</u> or call me with any questions at 402-684-2290.

Thank you!

Cities and Villages

Villages and cities were emailed outreach flyers on October 29, 2019.

Other Stakeholders

NRDs, state and federal natural resources agencies, NGOs, tribes, state and federal legislators, were emailed outreach flyers in October, 2019 during the steering committee outreach process. Some municipal agencies were contacted during data collection. In addition to news releases, state agricultural organizations, local co-ops/grain storage, homeowners associations, and sanitary improvement districts were notified by email (where email addresses were available) when the draft was available for public review and comment.

Media Releases

Print Media and Radio

An invitation to participate was published in all of the local newspapers and put on the radio stations on December 6, 2019:

Local input needed for community wildfire protection plan

Local counties are working with the Nebraska Forest Service to create a Community Wildfire Protection Plan (CWPP) to enhance collaboration and communication among the various agencies and organizations who manage fire in southeast Nebraska, and to help them effectively prepare for and respond to wildfire. Everyone who works with land management, fire, and community preparedness has an opportunity to provide input.

The CWPP area includes Butler, Cass, Gage, Johnson, Lancaster, Nemaha, Otoe, Pawnee, Richardson, Sarpy, Saunders, and Seward Counties. Landowners in counties that adopt the plan will be eligible to apply for federal and state cost-share funds for vegetative fuels reduction and other hazard mitigation efforts in at-risk areas within the CWPP boundary. The plan may also provide increased opportunities for counties, municipalities, and rural fire districts to seek grant funding for activities related to fire protection.

The plan, part of a statewide network of Community Wildfire Protection Plans, provides information useful to local emergency responders and those from outside the area who provide mutual aid. The CWPP consolidates and relays critical information needed for responders in unfamiliar terrain. Each county can include details vital to protecting its first responders, residents, and property.

A CWPP is a tool for fire departments, agencies, emergency managers, public officials, and land managers to use when addressing wildfire concerns. It contains a fire mitigation plan for each county that includes:

- Community profile (area description, roads, land use, location of at-risk areas)
- Wildfire risk assessment (fire history, fire hazard, protection capabilities, infrastructure)
- Structure analysis (fire risk rating and ignitability)
- Hazardous fuels reduction recommendations
- Emergency operations (responsibilities, capabilities, partners, mutual aid agreements)
- Recommendations for improving community preparedness
- Contact information and equipment lists for rural fire departments

Feedback from local residents may include topics such as identification of ingress/egress routes and safe zones for citizens, structures and critical infrastructure (highways, cell towers, bridges, schools, etc.), areas with homes or developments in high-risk areas, and high-risk ignition sources.

People may have additional concerns or suggestions. All ideas are welcome. For further information or to provide comments, call 402-684-2290 or email <u>sbenson4@unl.edu</u>

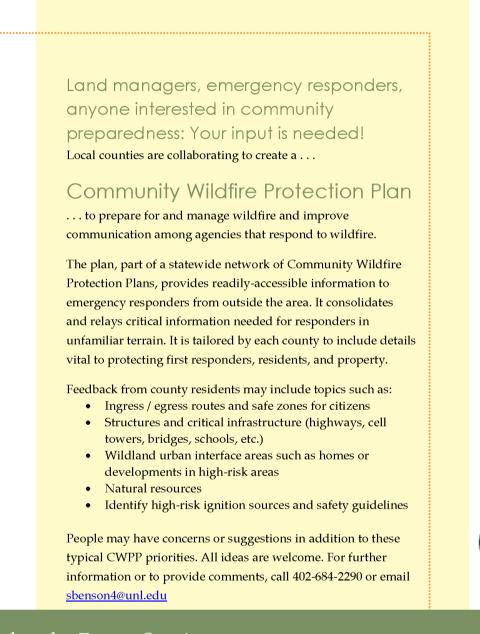
* * *

Follow-up News Releases

Media releases for draft review and publication of final plan were distributed in 2020.

Flyers Posted

On December 6, 2019 this flyer was distributed to county and municipal offices and sent to the steering committee for general distribution:



Nebraska Forest Service

402-684-2290 sbenson4@unl.edu



Online Outreach

Information about the Southeast Nebraska CWPP planning process was included on the Nebraska Forest Service website page <u>https://nfs.unl.edu/community-wildfire-protection-plan</u> that was established November 26, 2018. During the planning process periodic updates were posted on the page, as were the draft and final documents.

A Nebraska CWPP Facebook page was created: <u>https://www.facebook.com/groups/451134565293952/</u> on November 15, 2018. Southeast Nebraska CWPP milestones were posted to this page.

Stakeholders List

County Boards and Emergency Management Butler, Cass, Gage, Johnson, Lancaster, Nemaha, Otoe, Pawnee, Richardson, Sarpy, Saunders, Seward

Fire Departments See Appendix G

Natural Resources Districts

Lower Big Blue, Lower Platte North, Lower Platte South, Nemaha, Papio-Missouri, Upper Big Blue

State Agencies

Nebraska Forest Service, Nebraska Game and Parks Commission, Nebraska State Fire Marshal's Office, Board of Educational Lands and Funds, Nebraska Emergency Management Agency, UNL County Extension, Educational Service Units

Federal Agencies

Bureau of Indian Affairs, National Park Service, Natural Resources Conservation Service, US Army Corps of Engineers, US Fish and Wildlife Service

Non-Government Conservation Organizations

NGOs with lands in the counties of Butler, Cass, Gage, Johnson, Lancaster, Nemaha, Otoe, Pawnee, Richardson, Sarpy, Saunders, Seward – includes Ducks Unlimited, The Nature Conservancy, Audubon, Pheasants Forever, Fontenelle Forest

Municipalities

In the counties of Butler, Cass, Gage, Johnson, Lancaster, Nemaha, Otoe, Pawnee, Richardson, Sarpy, Saunders, Seward

Prescribed Fire Associations Bohemian Alps PBA, Tri-County PBA

Homeowner Associations and Sanitary Improvement Districts In the counties of Butler, Cass, Gage, Johnson, Lancaster, Nemaha, Otoe, Pawnee, Richardson, Sarpy, Saunders, Seward

State Legislators

Districts 1, 2, 3, 5, 14, 21, 23, 24, 25, 27, 28, 29, 30, 39, 45, 46

Federal Legislators Senators Deb Fischer and Ben Sasse; Reps. Jeff Fortenberry, Don Bacon, Adrian Smith

Interested Individuals

Appendix I

- Wildland Urban Interface Mitigation Strategies
- Structural Ignitability Reduction Practices
- Firewise[®] Landscaping
- Nebraska Fire-Resistant Plant List

Wildland Urban Interface Mitigation Strategies and Structural Ignitability Reduction Practices

- 1) Develop a program to increase awareness of Firewise[®] standards for community defensibility and designate, for firefighter safety, which homes and/or parts of communities are not defensible
- 2) Introduce and expand the understanding of the "Home Ignition Zone" and emphasize how survivability depends on maintenance necessary to reduce and manage home ignition potential
- 3) Create guidelines for developers and property owners who intend to construct roads, driveways and dwellings to provide the following:
 - a. Name, address, and GPS location for each road, driveway, and building site
 - b. Fuel treatment standards for the areas between building sites
 - c. Evidence that Firewise[®] building standards and defensible space information has been provided to every lot and homebuyer or develop Firewise[®] based requirements for new building construction standards
 - d. Road construction and maintenance standards that accommodate emergency equipment
 - e. Require at least two access routes for developed areas and subdivisions
 - f. Designate locations for maintained safety zones and water facilities
- 4) Subdivision residents can work together to improve defensibility of their whole subdivision; this could include connecting home site defensible space areas and/or fuel hazard reduction and thinning 150 to 200 feet from buildings
- 5) Develop accurate maps for subdivisions and access roads
- 6) Treat fuels along strategic roads
- 7) Long driveways in wooded areas should be graveled and provided with terminus turnaround that has at least a 45-foot radius or a pull-in and pull-out facility
- 8) Mark driveways without turnaround or with steep slopes with a sign indicating limitations
- 9) Mark safety zones and helispots where fuel continuity is dense and zones are not obvious
- 10) Develop and implement a standard for signing roads and addressing and marking homes for more efficient emergency access

Web Sources: Wildfire Preparedness

FEMA: Local Mitigation Planning: https://www.fema.gov/local-mitigation-planning-resources

Fire-Adapted Communities[®]: <u>http://www.fireadapted.org/</u>

Firewise[®] Communities: <u>http://www.firewise.org/</u>

Firewise Guide to Landscaping and Construction: <u>https://www.nfpa.org/-/media/Files/Firewise/Brochures-and-Guides/FirewiseGuideToLandscapeandConstruction.ashx</u>

I Am Responding (Emergency responder supplemental dispatch notification system): <u>https://iamresponding.com/v3/Pages/Default.aspx</u>

Nebraska Forest Service Wildland Fire Protection Program: <u>https://nfs.unl.edu/fires-nebraska</u>

Ready, Set, Go! http://www.wildlandfirersg.org/

Wildfire Risk to Communities interactive website: https://wildfirerisk.org/

Firewise® Landscaping and Nebraska Fire-Resistant Plant List

Firewise[®] Landscapes

Homeowners value landscapes for the natural beauty, privacy, shade and recreation they offer and frequently select properties that include or are near woodlands or other natural areas to visually expand the landscape. One of the risks of properties adjoined to natural areas, however, is that they can be more vulnerable to wildfires.

Creating Defensible Space

In fire-prone areas, property owners can take measures to minimize the risk of wildfire damage by creating a "defensible space" around the home or other buildings. Some of the ways to create more Firewise® landscapes include:

- Planting lower-growing plants or groundcovers near the home to form low, dense mats with strong root systems
- Avoiding the use of tall grasses close to buildings since they can ignite easily and burn rapidly
- Mulching with rocks, gravel or other hardscaping around the foundation instead of bark, pine needles or other flammable mulches
- Paving patio areas and creating raised beds to create firebreaks
- Planting low-growing succulent shrubs rather than taller, resinous evergreen shrubs
- Spacing trees so that tree crowns are 10 feet from each other
- Pruning dead limbs
- Removing dried annuals or perennials
- Raking leaves and litter as they build up
- Placing screens beneath decks to keep leaves or woody debris from collecting underneath
- Keeping wood piles at least 30 feet away from the house
- Providing open access for firefighting equipment that is not limited by fences, trees, or other obstructions
- Keeping propane tanks a good distance from buildings, and taking care when refueling garden equipment
- Using non-flammable outdoor furniture

Selecting Firewise Plant Materials

No plant species is entirely fireproof. Virtually any vegetation can fuel a fire, but some species are more resistant than others. The following information can help property owners select more fire-resistant plant materials, but where they are planted and how they are cared for can be just as important as the plants themselves.

- Planting a variety of sizes and species of plants in small, irregular clusters creates a better barrier than large masses of a single species
- Groundcovers or other plants that grow close to the ground offer less fuel
- Conifers or other plants are high in very flammable resin, so it's best to keep them thinned and pruned—especially close to the ground
- Conifers with thick bark and long needles are more able to withstand fire
- Salt-tolerant plants tend to be somewhat more fire-resistant
- Deciduous plants have higher moisture content, are less flammable and, when dormant, offer less fuel
- Drought-tolerant plants tend to be more fire-resistant as they are likely to contain lots of moisture (succulents) or to shed leaves or needles during extreme drought
- Plants with open, loose branches and minimal vegetation (such as currant and mountain mahogany) are less of a hazard, as are plants that grow slowly and need little pruning
- Plants, like aspen, that can resprout following a fire will more quickly rejuvenate a landscape

Using Native Prairie Plants

In Nebraska it is often the case that a "Firewise" landscape should also be a "waterwise" landscape where drought-tolerant plants are an important part of the mix. Obviously our native plants have evolved to grow under natural moisture conditions and many of them are suitable for both a "waterwise" and a "Firewise" landscape. Just a little water here and there can go a long way to keeping such plants green and viable. Another important aspect of using native plants is that they play a vitally important role in supporting biodiversity and all the benefits derived from it. We strongly recommend that native plants be utilized within any landscape, including the Firewise landscape. The trick is to use them appropriately, especially near the home.

144 Southeast Nebraska Community Wildfire Protection Plan August, 2020

Although native prairie grasses and forbs make a lot of sense in a "water-wise" landscape, they can also be highly combustible when they are brown and dry. For a Firewise landscape, prairie plants, especially taller grasses, should be used sparingly and judiciously within the 30 foot "Lean, Clean and Green Zone" nearest the home. A few scattered here and there for ornamental affect are fine, but they should not be massed tightly close to the home. A prairie meadow or thick border planting should be reserved for those areas farther away from important structures.

Lawn and Groundcover

One of the best ways to defend a structure against wildfire is to maintain a closely-cropped green zone near the home. This typically means the maintenance of a green lawn, but turf grass is not the only choice. Cool-season lawn grasses such as Kentucky bluegrass and tall fescue are good choices, although they can require significant amounts of supplemental irrigation to keep green in dry weather. For sunny areas, a good alternative is buffalo grass, which requires much less moisture than other lawn grasses. Our native blue grama can also be used as a turf alternative, however it will need to be mowed higher – at 8-10" while green and then mowed short when dormant. Recent years has brought the advent of many sedge species as lawn alternatives especially for more shady zones.

Groundcovers don't need to be grasses or grass-like plants requiring mowing. There are several species of "Firewise" groundcover perennials that make sense including such things as vinca, bergenia, hosta, bugleweed, geranium, sedum, primrose, pussytoes, snow in summer, Virginia creeper, wild strawberry and yarrow.

Introduced Perennials and Ornamental Grasses

As with native plants, there are many great non-native species that can be used in a "Firewise" landscape that is also "waterwise." The trick is to place them appropriately and cut them back (clean them up) when they die back late in the season. Some of our favorites include sedum, geranium, coral bells, daylily, lambs ear, feather reed grass, Korean reed grass, and fountain grass.

Trees and Shrubs

Although nearly any tree or shrub could burn in a severe fire, it is the highly volatile evergreen species including pine, spruce, fir, juniper, and cedar that pose the most risk when growing near homes or other structures. Within the area nearest the home (30-foot interior zone) it is advisable to exclude volatile evergreens entirely. However, because deciduous trees are so important at casting shade and cooling the home and its surroundings, and because they are not nearly as prone to burning, they can be utilized relatively close to the home. Keep in mind that any branches directly overhanging the roof should be removed. Some of the best deciduous trees for planting near homes include our tough native species including hackberry, bur oak, coffeetree, and honeylocust.

Most deciduous shrubs are acceptable for use in a Firewise landscape. Nearest the home, the shrubs should be kept lower than 30 inches and they should not be massed in tight groupings. Beyond the 30-foot interior zone, the shrubs can be taller and more tightly spaced, however grouping should still be kept relatively small until at least 50 feet from the home. Native species will do the most for biodiversity. Species to consider include mountain mahogany, rabbit brush, sumac, serviceberry, currant, snowberry, gooseberry, plum, and chokecherry.

Firewise Plants for Nebraska

Perennials & Groundcovers

Artemisia Bergenia Blanket flower, Gaillardia Bugleweed, Ajuga Candytuft, Iberis Catmint, Nepeta Coneflowers, Rudbeckia Columbine, Aquilegia Coral bells, Heuchera Coreopsis Daylily, Hemerocallis Flax, Linum Geranium Hens and chicks, Sempervivum Iris Lambs ear, Stachys Penstemon Pinks. Dianthus Primrose, Oenothera Pussytoes, Antennaria Sage, Salvia Sedum Snow-in-summer, Cerastium Violets, Viola Virginia creeper, Parthenocissus Wild ginger, Asarum Wild strawberry, Fragraria Yarrow, Achillea

Shrubs

Buffaloberry, Shepherdia Cherry and plum, Prunus Cinquefoil, Potentilla Coralberry, snowberry, Symphoricarpos Cotoneaster Currant and gooseberry, Ribes Dogwood, Cornus Lilac, Syringa Mahonia Mock orange, Philadelphus Mountain mahogany, Cercocarpus Ninebark, Physocarpus Rose, Rosa Sumac, Rhus

Trees

Aspen, cottonwood and poplar, *Populus* Birch, *Betula* Black cherry, *Prunus* Boxelder, *Acer* Bur, Gambel, Chinkapin oak, *Quercus* Hackberry, *Celtis* Maple and boxelder, *Acer* Ohio buckeye, *Aesculus* Willow, *Salix*

Appendix J

Link to the Nebraska Forest Service "Yellow Book" Emergency Assistance for Wildfire Control

https://nfs.unl.edu/documents/Yellowbook.pdf

This reference is a "must have" for Nebraska's emergency responders. It contains:

- Contact information for state, federal and private agencies that have emergency suppression resources or can provide technical expertise in the suppression of wildfires
- Aerial Applicator and Foam Retardant Directory
- Deployment procedures and forms needed to order a Single Engine Air Tanker (SEAT)
- Map of cooperating aerial applicators and SEAT base locations